## **BRANDON** UNIVERSITY S. J. McKee Archives



### Aerial view: Brandon University campus

### http://archives.brandonu.ca/en/permalink/descriptions2576

Part Of:	Brandon University Photograph Collection
Description Level:	ltem
Series Number:	9
Item Number:	BUPC 9.36
GMD:	graphic
Date Range:	September 21, 1999
Physical Description:	11" x 14" (colour)
History / Biographical:	

The photograph was taken for the Centennial of Brandon College/University.

Scope and Content:

Aerial photograph taken looking southwest from approximately the northeast corner of Princess Avenue and 17th Street. The entire campus, as well as a number of residential streets are visible.

Notes:	Negative is located with the photograph	
Subject Access:	campus buildings	
	aerial photographs	
	aerial photography	
	aerial views	
	cityscapes	
Storage Range:	Oversized drawer 4	



## Aerial View of Core Area

### http://archives.brandonu.ca/en/permalink/descriptions9267

Part Of:	RG 11 Lawrence Stuckey fonds
Creator:	D.L. Bottley
Description Level:	ltem
Series Number:	3.1
Item Number:	1-2002.3.1CA19(1)
Accession Number:	1-2002
GMD:	graphic
Date Range:	1977
Physical Description:	3 1/2" x 5"
Material Details:	Negative

Custodial History:

For custodial history see the collection level description of the Lawrence Stuckey collection.

Scope and Content:

Aerial view of Brandon's core area

Notes:	[Mr. Stuckey put 2 negatives in the same envelope. We have separated them and numbered them CA19(1) and CA19(2).]
Name Access:	Aerial View of Core Area
Subject Access:	downtowns
	aerial photography
	Brandon Street Scenes After 1940
Repro Restriction:	The McKee Archives is the copyright holder for the Stuckey materials.
Storage Location:	Lawrence Stuckey collection



### Aerial View of Core Area

### http://archives.brandonu.ca/en/permalink/descriptions9268

Part Of:	RG 11 Lawrence Stuckey fonds
Creator:	D.L. Bottley
Description Level:	ltem
Series Number:	3.1
Item Number:	1-2002.3.1CA19(2)
Accession Number:	1-2002
GMD:	graphic
Date Range:	1977
Physical Description:	3 1/2" x 5"
Material Details:	Negative

Custodial History:

For custodial history see the collection level description of the Lawrence Stuckey collection.

Scope and Content:

Aerial view of Brandon's core area

Notes:	[Mr. Stuckey put 2 negatives in the same envelope. We have separated them and numbered them CA19(1) and CA19(2).]
Name Access:	Aerial View of Core Area
Subject Access:	downtowns
	aerial photography
	Brandon Street Scenes After 1940
Repro Restriction:	The McKee Archives is the copyright holder for the Stuckey materials.
Storage Location:	Lawrence Stuckey collection





# Brandon from river bend north

### http://archives.brandonu.ca/en/permalink/descriptions11499

CKX fonds
СКХ
ltem
11-2010.B75
11-2010
graphic
after 1954
1.5" x 1" (b/w)
Negative

See fonds level of the CKX records for custodial history.

Scope and Content:

Image of Brandon viewed from a bend in the Assiniboine River north of the city.

Name Access:	CKX Television
	Brandon, Manitoba
Subject Access:	landscapes
	Landscape Photography
Storage Location:	CKX fonds - 2010 accessions





# Clark Smith Studio

### http://archives.brandonu.ca/en/permalink/descriptions9543

Part Of:	RG 11 Lawrence Stuckey fonds
Creator:	L.A. Stuckey
Description Level:	ltem
Series Number:	3.1
Item Number:	1-2002.3.1EA9
Accession Number:	1-2002
GMD:	graphic
Date Range:	April 1964
Physical Description:	2 1/2" x 2 1/2"
Material Details:	Negative
History /	

Biographical:

Located at 133 10th Street, the Clark Smith Studio was taken over from Clark J. Smith by L.A. Stuckey on January 1, 1958.

#### Custodial History:

For custodial history see the collection level description of the Lawrence Stuckey collection.

Scope and Content:

Clark Smith Studio.

Name Access:	Clark Smith Studio
	Strand Theatre
Subject Access:	businesses
	photography studios
	cinemas
	Brandon business buildings & facilities after 1940
Repro Restriction:	The McKee Archives is the copyright holder for the Stuckey materials.
Storage Location:	Lawrence Stuckey collection
Arrangement:	

 $\left[\text{Mr. Stuckey put two negatives in same envelope, numbered EA9 and EA9a. We have separated them.\right]$ 





# Clark Smith Studio

### http://archives.brandonu.ca/en/permalink/descriptions9545

Part Of:	RG 11 Lawrence Stuckey fonds
Creator:	L.A. Stuckey
Description Level:	ltem
Series Number:	3.1
Item Number:	1-2002.3.1EA9a
Accession Number:	1-2002
GMD:	graphic
Date Range:	April 1964
Physical Description:	2 1/2" x 2 1/2"
Material Details:	Negative

Custodial History:

For custodial history see the collection level description of the Lawrence Stuckey collection.

Scope and Content:

Clark Smith Studio	
Strand Theatre	
Notes:	Located at 133 Tenth Street
	View of construction housing while rebuilding front of studio in summer of 1964.
	[Mr. Stuckey put two negatives in same envelope, numbered EA9 and EA9a. We have separated them.]
Name Access:	Clark Smith Studio
	Strand Theatre
Subject Access:	businesses
	photography studios
	cinemas
	Brandon business buildings & facilities after 1940
Repro Restriction:	The McKee Archives is the copyright holder for the Stuckey materials.
Storage Location:	Lawrence Stuckey collection





# Flintstone Hill 1997 - photography on cliff edge

http://archives.brandonu.ca/en/permalink/descriptions12308

Part Of:	RG 7 Beverley Nicholson fonds
Description Level:	ltem
Series Number:	2.2.1.5
Item Number:	2.2.1.5.5
Accession Number:	1-2010
GMD:	graphic
Date Range:	1997
Physical Description:	1114 x 783(527)
Material Details:	JPEG
History /	
Biographical:	

Photograph taken during 1997 Brandon University Archaeology survey at Flintstone Hill.

Scope and Content:

Bev Nicholson photographing the bison skull part way down the cliff.

Name Access:	Flintstone Hill 1997 - photography on cliff edge
Subject Access:	Archaeology North lauder locale Flintstone Hill DiMe-26 Flintstone Hill 1997 - photography on cliff edge
	n material photography an ann aga





# Flintstone Hill 1997 - photography on cliff edge 2

http://archives.brandonu.ca/en/permalink/descriptions12309

Part Of:	RG 7 Beverley Nicholson fonds
Description Level:	ltem
Series Number:	2.2.1.5
Item Number:	2.2.1.5.6
Accession Number:	1-2010
GMD:	graphic
Date Range:	1997
Physical Description:	1102 x 792(530)
Material Details:	JPEG
History /	
Biographical:	

Photograph taken during 1997 Brandon University Archaeology survey at Flintstone Hill.

Scope and Content:

Scott Hamilton photographing bison skull from the edge of the cliff.

Name Access:	Flintstone Hill 1997 - photography on cliff edge 2
Subject Access:	Archaeology North lauder locale Flintstone Hill DiMe-26 Flintstone Hill 1997 - photography on cliff edge 2

#### Images





# Hughes Block (Strand Theatre building)

### http://archives.brandonu.ca/en/permalink/descriptions9504

Part Of:	RG 11 Lawrence Stuckey fonds
Creator:	L.A. Stuckey
Description Level:	ltem
Series Number:	3.1
Item Number:	1-2002.3.1EA1
Accession Number:	1-2002
GMD:	graphic
Date Range:	July 27,1959

Physical Description:2 1/2" x 2 1/2"Material Details:Negative

History / Biographical:

The Hughes block was built in 1916. It is located on the east side of the 100 block of 10th Street. The Strand Theatre opened November 27, 1916, and showed the city's first "talking" picture December 14, 1929. The Clark Smith Studio, to the right of the Strand sign, had been in the same approximate location since 1907, and eventually moved into the new building. The studio was purchased from Clark J. Smith by L.A. Stuckey on January 1, 1958.

#### Custodial History:

For custodial history see the collection level description of the Lawrence Stuckey collection.

Scope	and	Content:

Hughes Block (Strand Theatre Building).

Name Access:	Hughes Block
	Strand Theatre
	Ted Heming Jewellers
	Waddells
Subject Access:	businesses
	cinemas
	photography studios
	jewellers
	clothing stores
	Brandon business buildings & facilities after 1940
Repro Restriction:	The McKee Archives is the copyright holder for the Stuckey materials.
Storage Location:	Lawrence Stuckey collection
Arrangement:	

[Mr. Stuckey put two negatives (EA1 and EA1a) and two photos in the same envelope. We have separated them and numbered the prints EA1(b) and EA1a(b).]

#### Images



Hughes Block (Strand Theatre building) http://archives.brandonu.ca/en/permalink/descriptions9505



Part Of:	RG 11 Lawrence Stuckey fonds
Creator:	L.A. Stuckey
Description Level:	ltem
Series Number:	3.1
Item Number:	1-2002.3.1EA1a
Accession Number:	1-2002
GMD:	graphic
Date Range:	July 27,1959
Physical Description:	2 1/2" x 2 1/2"
Material Details:	Negative
History /	

**Biographical:** 

The Hughes block was built in 1916. It is located on the east side of the 100 block of 10th Street. The Strand Theatre opened November 27, 1916, and showed the city's first "talking" picture December 14, 1929. The Clark Smith Studio, to the right of the Strand sign, had been in the same approximate location since 1907, and eventually moved into the new building. The studio was purchased from Clark J. Smith by L.A. Stuckey on January 1, 1958.

#### Custodial History:

For custodial history see the collection level description of the Lawrence Stuckey collection.

#### Scope and Content:

Hughes Block (Strand Theatre Building)

Name Access:	Hughes Block
	Strand Theatre
	Ted Heming Jewellers
	Waddells
	Metropolitan Life
Subject Access:	businesses
	cinemas
	photography studios
	jewellers
	clothing stores
	Brandon business buildings & facilities after 1940
Repro Restriction:	The McKee Archives is the copyright holder for the Stuckey materials.
Storage Location:	Lawrence Stuckey collection
Arrangement:	

[Mr. Stuckey put two negatives (EA1 and EA1a) and two photos in the same envelope. We have separated them and numbered the prints EA1(b) and EA1a(b).]





## Hughes Block (Strand Theatre building)

http://archives.brandonu.ca/en/permalink/descriptions9506

Part Of:	RG 11 Lawrence Stuckey fonds
Creator:	L.A. Stuckey
Description Level:	ltem
Series Number:	3.1
Item Number:	1-2002.3.1EA1a(b)
Accession Number:	1-2002
GMD:	graphic
Date Range:	July 27,1959
Physical Description:	3 1/2" x 5"
Material Details:	Photograph
History /	
Biographical:	

The Hughes block was built in 1916. It is located on the east side of the 100 block of 10th Street. The Strand Theatre opened November 27, 1916, and showed the city's first "talking" picture December 14, 1929. The Clark Smith Studio, to the right of the Strand sign, had been in the same approximate location since 1907, and eventually moved into the new building. The studio was purchased from Clark J. Smith by L.A. Stuckey on January 1, 1958.

Custodial History:

For custodial history see the collection level description of the Lawrence Stuckey collection.

Scope and Content:

Hughes Block (Strand Theatre Building).

Name Access:

Hughes Block Strand Theatre Ted Heming Jewellers Waddells Metropolitan Life

Subject Access:	businesses
	cinemas
	photography studios
	jewellers
	clothing stores
	Brandon business buildings & facilities after 1940
Repro Restriction:	The McKee Archives is the copyright holder for the Stuckey materials.
Storage Location:	Lawrence Stuckey collection

Arrangement:

[Mr. Stuckey put two negatives (EA1 and EA1a) and two photos in the same envelope. We have separated them and numbered the prints EA1(b) and EA1a(b).]

#### Images





# Hughes Block (Strand Theatre building)

### http://archives.brandonu.ca/en/permalink/descriptions9507

Part Of:	RG 11 Lawrence Stuckey fonds
Creator:	L.A. Stuckey
Description Level:	ltem
Series Number:	3.1
Item Number:	1-2002.3.1EA1(b)
Accession Number:	1-2002
GMD:	graphic
Date Range:	July 27,1959
Physical Description:	3 1/2" x 5"
Material Details:	Photograph
History /	
Biographical:	

The Hughes block was built in 1916. It is located on the east side of the 100 block of 10th Street. The Strand Theatre opened November 27, 1916, and showed the city's first "talking" picture December 14, 1929. The Clark Smith Studio, to the right of the Strand sign, had been in the same approximate location since 1907, and eventually moved into the new building. The studio was purchased from Clark J. Smith by L.A. Stuckey on January 1, 1958.

Custodial History:

For custodial history see the collection level description of the Lawrence Stuckey collection.

Scope	and	Content:
-------	-----	----------

Hughes Block (Strand Theatre Building).

Hughes Block (Stra	nd Theatre Building).
Name Access:	Hughes Block
	Strand Theatre
	Ted Heming Jewellers
	Waddells
	Metropolitan Life
Subject Access:	businesses
	cinemas
	photography studios
	jewellers
	clothing stores
	Brandon business buildings & facilities after 1940
Repro Restriction:	The McKee Archives is the copyright holder for the Stuckey materials.
Storage Location:	Lawrence Stuckey collection

Arrangement:

[Mr. Stuckey put two negatives (EA1 and EA1a) and two photos in the same envelope. We have separated them and numbered the prints EA1(b) and EA1a(b).]





# McGuinness Medicine Hat residence - aerial

http://archives.brandonu.ca/en/permalink/descriptions14115

Part Of:	Fred McGuinness collection
Description Level:	ltem
Series Number:	McG 9
ltem Number:	1-2015.184
Accession Number:	1-2015
GMD:	graphic
Date Range:	[1960-1965]
Physical Description:	10" x 8" (b/w)

Scope and Content:

Photograph shows the construction of the McGuinness home in a new housing development in Medicine Hat, 492 6th Street Northeast. Aerial view shows that neighbouring blocks have yet to be constructed.

Name Access:	Fred McGuinness
	Frederick George McGuinness
	Medicine Hat
Subject Access:	residences
	street scenes
	residential streets
	winter
	aerial views
	aerial photography
Storage Location:	RG 5 photograph storage drawer 2 (hanging photos)
Arrangement:	

Sto Arrang

BR #3 Family photos





# McGuinness Medicine Hat residence - winter aerial

http://archives.brandonu.ca/en/permalink/descriptions14116

Part Of:	Fred McGuinness collection
Description Level:	ltem
Series Number:	McG 9
Item Number:	1-2015.185
Accession Number:	1-2015
GMD:	graphic
Date Range:	[1960-1965]
Physical Description:	10" x 8" (b/w)

Scope and Content:

Photograph shows the McGuinness home in a new housing development in Medicine Hat, 492 6th Street Northeast. Aerial view shows that neighbouring blocks have yet to be constructed and the backyard to the McGuinness home is completed.

Name Access:	Fred McGuinness
	Frederick George McGuinness
	Medicine Hat
Subject Access:	residences
	street scenes
	residential streets
	winter
	aerial views
	aerial photography
Storage Location:	RG 5 photograph storage drawer 2 (hanging photos)
Arrangement:	

BR #3 Family photos

#### Images



# Medicine Hat Exhibition and Stampede - Parade Day 1

http://archives.brandonu.ca/en/permalink/descriptions14142

Part Of:	Fred McGuinness collection
Creator:	Photographer: Howard Heid, Medicine Hat News



Description Level:	ltem
Series Number:	McG 9
Item Number:	1-2015.211
Accession Number:	1-2015
GMD:	graphic
Data Danara	
Date Range:	1962
Date Range: Physical Description:	

Diagraphiag

Biographical:

The Medicine Hat Exhibition and Stampede Parade Day was held on Thursday, July 19, 1962, at 9:30 a.m. The local newspaper reported that approximately 24,000 people were in attendance to see parade marshall Rod Ashburner leading 175 entries consisting of 90 floats, 75 horses, and 10 bands. There were 19 parade categories eligible for \$12,000 in prize money and included: junior and senior cowboys and cowgirls; fancy and Shetland ponies; sulky class open; comic, commercial, industrial and organizational floats; decorated cars; special ranch class; 4-H Clubs; and a non-competitive class.

The parade route started at Second St. and Allowance Ave., from Second St. to Ash Ave., north on Ash to First St. SE., from First St. S.E. to Fourth Ave., south to Second St. to South Railway St., south on South Railway St. to Third St., with a finish at McLeod Trail. A route map was published in the Medicine Hat News the day before the parade.

Aerial photographs of the parade were taken by Medicine Hat News photographer Howard Heid (1930-2005) from the private helicopter of John Bourn. Bourn was a pilot from Woodville, Wisconsin, who chartered his four-seater helicopter for sight-seers at exhibitions and stampedes across the county.

(Sources: Pat Currie, "Let 'Er Go!," Medicine Hat News, 19 July 1962,1; Harald Gunderson, "'Eye in the Sky' Best Parade View," Medicine Hat News, 19 July 1962,1; "Parade Starts at 9:30 Sharp," 18 July 1962)

Scope and Content:

Photograph shows an aerial view of the Medicine Hat Exhibition and Stampede Parade route, with a focus on Second Street SE. A residential area showing homes with extensive backyard gardens can be seen. The South Saskatchewan River can be see on the right of the photograph.

Notes:	This photograph shows the neighbourhood before rezoning and commercial development.
Name Access:	Medicine Hat
	South Saskatchewan River
Subject Access:	parades
	floats
	aerial photography
	aerial views
	street scenes
	gardens
Repro Restriction:	Subject to Canadian Copyright Law
Storage Location:	RG 5 photograph storage drawer 2 (hanging photos)
Arrangement:	
BR #3 Family photo	DS





### Medicine Hat Exhibition and Stampede - Parade Day 2 http://archives.brandonu.ca/en/permalink/descriptions14143

Part Of:	Fred McGuinness collection
Creator:	Photographer: Howard Heid, Medicine Hat News
Description Level:	ltem
Series Number:	McG 9
Item Number:	1-2015.212
Accession Number:	1-2015
GMD:	graphic
Date Range:	1962
Physical Description:	10" x 8" (b/w)
History /	

Biographical:

The Medicine Hat Exhibition and Stampede Parade Day was held on Thursday, July 19, 1962, at 9:30 a.m. The local newspaper reported that approximately 24,000 people were in attendance to see parade marshall Rod Ashburner leading 175 entries consisting of 90 floats, 75 horses, and 10 bands. There were 19 parade categories eligible for \$12,000 in prize money and included: junior and senior cowboys and cowgirls; fancy and Shetland ponies; sulky class open; comic, commercial, industrial and organizational floats; decorated cars; special ranch class; 4-H Clubs; and a non-competitive class.

The parade route started at Second St. and Allowance Ave., from Second St. to Ash Ave., north on Ash to First St. SE., from First St. S.E. to Fourth Ave., south to Second St. to South Railway St., south on South Railway St. to Third St., with a finish at McLeod Trail. A route map was published in the Medicine Hat News the day before the parade.

Aerial photographs of the parade were taken by Medicine Hat News photographer Howard Heid (1930-2005) from the private helicopter of John Bourn. Bourn was a pilot from Woodville, Wisconsin, who chartered his four-seater helicopter for sight-seers at exhibitions and stampedes across the county.

(Sources: Pat Currie, "Let 'Er Go!," Medicine Hat News, 19 July 1962,1; Harald Gunderson, "'Eye in the Sky' Best Parade View," Medicine Hat News, 19 July 1962,1; "Parade Starts at 9:30 Sharp," 18 July 1962)


Scope and Content:

Photograph shows an aerial view of the Medicine Hat Exhibition and Stampede Parade route, with a focus on Second Street SE. Visible store signs include: China Wonderland, Grey Cup Cafe, Lane Bros. & Gibson Ltd., Joy's, Marshall's, Monarch, Gardener's Used Cars, Provincial Treasury Branch, Furvey's Furniture and Appliances, J.J. Moore & Son, Club Cafe, Black Hardware Ltd., Regency Billards, and Sair's Shoe Hospital.

Name Access:	Medicine Hat
	South Saskatchewan River
Subject Access:	parades
	floats
	aerial photography
	aerial views
	street scenes
Repro Restriction:	Subject to Canadian Copyright Law
Storage Location:	RG 5 photograph storage drawer 2 (hanging photos)
Arrangement:	

BR #3 Family photos

### Images





# Medicine Hat Exhibition and Stampede - Parade Day 3 http://archives.brandonu.ca/en/permalink/descriptions14144

Part Of:	Fred McGuinness collection
Creator:	Photographer: Howard Heid, Medicine Hat News
Description Level:	ltem
Series Number:	McG 9
Item Number:	1-2015.213
Accession Number:	1-2015
GMD:	graphic
Date Range:	1962
Physical Description:	10" x 8" (b/w)

#### History /

Biographical:

The Medicine Hat Exhibition and Stampede Parade Day was held on Thursday, July 19, 1962, at 9:30 a.m. The local newspaper reported that approximately 24,000 people were in attendance to see parade marshall Rod Ashburner leading 175 entries consisting of 90 floats, 75 horses, and 10 bands. There were 19 parade categories eligible for \$12,000 in prize money and included: junior and senior cowboys and cowgirls; fancy and Shetland ponies; sulky class open; comic, commercial, industrial and organizational floats; decorated cars; special ranch class; 4-H Clubs; and a non-competitive class.

The parade route started at Second St. and Allowance Ave., from Second St. to Ash Ave., north on Ash to First St. SE., from First St. S.E. to Fourth Ave., south to Second St. to South Railway St., south on South Railway St. to Third St., with a finish at McLeod Trail. A route map was published in the Medicine Hat News the day before the parade.

Aerial photographs of the parade were taken by Medicine Hat News photographer Howard Heid (1930-2005) from the private helicopter of John Bourn. Bourn was a pilot from Woodville, Wisconsin, who chartered his four-seater helicopter for sight-seers at exhibitions and stampedes across the county.

(Sources: Pat Currie, "Let 'Er Go!," Medicine Hat News, 19 July 1962,1; Harald Gunderson, "'Eye in the Sky' Best Parade View," Medicine Hat News, 19 July 1962,1; "Parade Starts at 9:30 Sharp," 18 July 1962)

Scope and Content:

Photograph shows an aerial view of the Medicine Hat Exhibition and Stampede Parade route, with a focus on the First Street SE and North Railway Street merge.

Notes:	This photograph appeared on the front page of The Medicine Hat News (19 July 1962).
Name Access:	Medicine Hat
	South Saskatchewan River
Subject Access:	parades
	floats
	aerial photography
	aerial views
	street scenes
Repro Restriction:	Subject to Canadian Copyright Law
Storage Location:	RG 5 photograph storage drawer 2 (hanging photos)
Arrangement:	
BR #3 Family photos	





# Medicine Hat Exhibition and Stampede - Parade Day 4

#### http://archives.brandonu.ca/en/permalink/descriptions14145

Part Of:	Fred McGuinness collection
Creator:	Photographer: Howard Heid, Medicine Hat News
Description Level:	ltem
Series Number:	McG 9
Item Number:	1-2015.214
Accession Number:	1-2015
GMD:	graphic
Date Range:	1962
Physical Description:	10" x 8" (b/w)
History /	

**Biographical:** 

The Medicine Hat Exhibition and Stampede Parade Day was held on Thursday, July 19, 1962, at 9:30 a.m. The local newspaper reported that approximately 24,000 people were in attendance to see parade marshall Rod Ashburner leading 175 entries consisting of 90 floats, 75 horses, and 10 bands. There were 19 parade categories eligible for \$12,000 in prize money and included: junior and senior cowboys and cowgirls; fancy and Shetland ponies; sulky class open; comic, commercial, industrial and organizational floats; decorated cars; special ranch class; 4-H Clubs; and a non-competitive class.

The parade route started at Second St. and Allowance Ave., from Second St. to Ash Ave., north on Ash to First St. SE., from First St. S.E. to Fourth Ave., south to Second St. to South Railway St., south on South Railway St. to Third St., with a finish at McLeod Trail. A route map was published in the Medicine Hat News the day before the parade.

Aerial photographs of the parade were taken by Medicine Hat News photographer Howard Heid (1930-2005) from the private helicopter of John Bourn. Bourn was a pilot from Woodville, Wisconsin, who chartered his four-seater helicopter for sight-seers at exhibitions and stampedes across the county.

(Sources: Pat Currie, "Let 'Er Go!," Medicine Hat News, 19 July 1962,1; Harald Gunderson, "'Eye in the Sky' Best Parade View," Medicine Hat News, 19 July 1962,1; "Parade Starts at 9:30 Sharp," 18 July 1962)


#### Scope and Content:

Photograph shows an aerial view of the Medicine Hat Exhibition and Stampede Parade route with a focus on the First Street SE. A number of gas stations and garages are visible along this route and include Texaco, Shell, Ford, and B/A. The Fraternal Order of Eagles lodge is also visible.

Notes:	This photograph appeared on the front page of The Medicine Hat News (19 July 1962).
Name Access:	Medicine Hat
	South Saskatchewan River
Subject Access:	parades
	floats
	aerial photography
	aerial views
	street scenes
	fraternal organizations
	garages
Repro Restriction:	Subject to Canadian Copyright Law
Storage Location:	RG 5 photograph storage drawer 2 (hanging photos)
Arrangement:	

BR #3 Family photos

#### Images





### Medicine Hat Exhibition and Stampede - Parade Day 5

http://archives.brandonu.ca/en/permalink/descriptions14146

Part Of:	Fred McGuinness collection
Creator:	Photographer: Howard Heid, Medicine Hat News
Description Level:	ltem
Series Number:	McG 9
Item Number:	1-2015.215

Accession Number:	1-2015
GMD:	graphic
Date Range:	1962
Physical Description:	10" x 8" (b/w)
History /	

Biographical:

The Medicine Hat Exhibition and Stampede Parade Day was held on Thursday, July 19, 1962, at 9:30 a.m. The local newspaper reported that approximately 24,000 people were in attendance to see parade marshall Rod Ashburner leading 175 entries consisting of 90 floats, 75 horses, and 10 bands. There were 19 parade categories eligible for \$12,000 in prize money and included: junior and senior cowboys and cowgirls; fancy and Shetland ponies; sulky class open; comic, commercial, industrial and organizational floats; decorated cars; special ranch class; 4-H Clubs; and a non-competitive class.

The parade route started at Second St. and Allowance Ave., from Second St. to Ash Ave., north on Ash to First St. SE., from First St. S.E. to Fourth Ave., south to Second St. to South Railway St., south on South Railway St. to Third St., with a finish at McLeod Trail. A route map was published in the Medicine Hat News the day before the parade.


Aerial photographs of the parade were taken by Medicine Hat News photographer Howard Heid (1930-2005) from the private helicopter of John Bourn. Bourn was a pilot from Woodville, Wisconsin, who chartered his four-seater helicopter for sight-seers at exhibitions and stampedes across the county.

(Sources: Pat Currie, "Let 'Er Go!," Medicine Hat News, 19 July 1962,1; Harald Gunderson, "'Eye in the Sky' Best Parade View," Medicine Hat News, 19 July 1962,1; "Parade Starts at 9:30 Sharp," 18 July 1962)

Scope and Content:

Photograph shows an aerial view of the Medicine Hat Exhibition and Stampede Parade route with a focus on the First Street SE and Ash Street. A residential area showing homes with extensive backyard gardens can be seen.

Notes:	This photograph shows the neighbourhood before rezoning and commercial development.
Name Access:	Medicine Hat
	South Saskatchewan River
Subject Access:	parades
	floats
	aerial photography
	aerial views
	street scenes
	gardens
Repro Restriction:	Subject to Canadian Copyright Law
Storage Location:	RG 5 photograph storage drawer 2 (hanging photos)
Arrangement:	
BR #3 Family photos	





# Medicine Hat Exhibition and Stampede - Parade Day 6

http://archives.brandonu.ca/en/permalink/descriptions14147

Part Of:	Fred McGuinness collection
Creator:	Photographer: Howard Heid, Medicine Hat News
Description Level:	ltem
Series Number:	McG 9
Item Number:	1-2015.216
Accession Number:	1-2015
GMD:	graphic
Date Range:	1962
Physical Description:	10" x 8" (b/w)
History /	

Biographical:

The Medicine Hat Exhibition and Stampede Parade Day was held on Thursday, July 19, 1962, at 9:30 a.m. The local newspaper reported that approximately 24,000 people were in attendance to see parade marshall Rod Ashburner leading 175 entries consisting of 90 floats, 75 horses, and 10 bands. There were 19 parade categories eligible for \$12,000 in prize money and included: junior and senior cowboys and cowgirls; fancy and Shetland ponies; sulky class open; comic, commercial, industrial and organizational floats; decorated cars; special ranch class; 4-H Clubs; and a non-competitive class.

The parade route started at Second St. and Allowance Ave., from Second St. to Ash Ave., north on Ash to First St. SE., from First St. S.E. to Fourth Ave., south to Second St. to South Railway St., south on South Railway St. to Third St., with a finish at McLeod Trail. A route map was published in the Medicine Hat News the day before the parade.

Aerial photographs of the parade were taken by Medicine Hat News photographer Howard Heid (1930-2005) from the private helicopter of John Bourn. Bourn was a pilot from Woodville, Wisconsin, who chartered his four-seater helicopter for sight-seers at exhibitions and stampedes across the county.

(Sources: Pat Currie, "Let 'Er Go!," Medicine Hat News, 19 July 1962,1; Harald Gunderson, "'Eye in the Sky' Best Parade View," Medicine Hat News, 19 July 1962,1; "Parade Starts at 9:30 Sharp," 18 July 1962) Scope and Content:

Photograph shows an aerial view of the Medicine Hat Exhibition and Stampede Parade route with a focus on the First Street SE and and the South Railway Street merge. A number of gas stations and garages are visible along this route and include Texaco, Shell, Ford, and B/A. The Fraternal Order of Eagles lodge is also visible.

Notes:	This photograph shows the neighbourhood before rezoning and commercial development.
Name Access:	Medicine Hat
	South Saskatchewan River
Subject Access:	parades
	floats
	aerial photography
	aerial views
	street scenes
	gardens
	fraternal organizations
	garages
Repro Restriction:	Subject to Canadian Copyright Law
Storage Location:	RG 5 photograph storage drawer 2 (hanging photos)
Arrangement:	
BR #3 Family photos	

