

S. J. McKee Archives



10th street power plant control room

http://archives.brandonu.ca/en/permalink/descriptions8764

Part Of: RG 11 Lawrence Stuckey fonds

Creator: Clark J. Smith

Description Level: Item
Series Number: 3.9

Item Number: 1-2002.3.9.131

Accession Number: 1-2002
GMD: graphic
Date Range: [n.d.]

Physical Description: 8" x 10" (b/w)

Scope and Content:

Photograph of the control room of the 10th Street Power Plant.

Repro Restriction: The McKee Archives is the copyright holder for the Stuckey materials.

Storage Location: RG 5 photograph storage drawer

Images





10th street power plant control room

http://archives.brandonu.ca/en/permalink/descriptions8765

Part Of: RG 11 Lawrence Stuckey fonds

Creator: Clark J. Smith

Description Level: Item
Series Number: 3.9

Item Number: 1-2002.3.9.132

Accession Number: 1-2002
GMD: graphic
Date Range: [n.d.]

Physical Description: 8" x 10" (b/w)


Scope and Content:

Photograph of the control room of the 10th Street Power Plant.

Repro Restriction: The McKee Archives is the copyright holder for the Stuckey materials.

Storage Location: RG 5 photograph storage drawer

Images





100 Block of Tenth Street

http://archives.brandonu.ca/en/permalink/descriptions9201

Part Of: RG 11 Lawrence Stuckey fonds

Creator: Clark J. Smith (?)

Description Level: Item
Series Number: 3.1

Item Number: 1-2002.3.1C13

Accession Number: 1-2002
GMD: graphic
Date Range: [ca. 1920]
Physical Description: 3 1/2" x 5"
Material Details: Negative

History / Biographical:

July 12 Orange Lodge parade in progress; Shows that there was a building in what was for many years, a small vacant lot behind the Bank of Montreal; Campbell & Campbell building and Security Block. Davidson (photography) Studio on awning - became Henfries studio and, in 1923, Jerrets' Studio.

Custodial History:

For custodial history see the collection level description of the Lawrence Stuckey collection.

Scope and Content:

100 Block of Tenth Street

Notes: Probably taken from Strathcona Block

Creator provided by Fred McGuinness collection (20-2009).

Name Access: 100 Block of Tenth Street

Subject Access: downtowns

businesses organizations fraternities

public ceremonies

parades

Brandon Street Scenes Before 1940

Repro Restriction: The McKee Archives is the copyright holder for the Stuckey materials.

Storage Location: Lawrence Stuckey collection

Images





1912 Brandon Fire Department Personnel

http://archives.brandonu.ca/en/permalink/descriptions9598

Part Of: RG 11 Lawrence Stuckey fonds

Creator: Clark J. Smith

Description Level: Item
Series Number: 3.1

Item Number: 1-2002.3.1F13

Accession Number: 1-2002
GMD: graphic
Date Range: 1912
Physical Description: 3 1/2" x 5"

Material Details: Negative

Custodial History:

For custodial history see the collection level description of the Lawrence Stuckey collection.

Scope and Content:

1912 Brandon Fire Department Personnel

Name Access: Brandon Fire Department Personnel


Subject Access: fire protection

Brandon Fire Department Stations & Equipment

Repro Restriction: The McKee Archives is the copyright holder for the Stuckey materials.

Storage Location: Lawrence Stuckey collection

Images





Brandon Bearcats Baseball Club

http://archives.brandonu.ca/en/permalink/descriptions9144

Part Of: RG 11 Lawrence Stuckey fonds

Creator: Clark J. Smith

Description Level: Item
Series Number: 3.1

Item Number: 1-2002.3.1AH13

Accession Number: 1-2002
GMD: graphic
Date Range: 1924
Physical Description: 3 1/2" x 5"
Material Details: Negative

Custodial History:

For custodial history see the collection level description of the Lawrence Stuckey collection.

Scope and Content:

Brandon Bearcats Baseball Club

Notes: names on mount

Name Access: Brandon Bearcats Baseball Club

Subject Access: recreational activities

sports

team sports baseball

Brandon sports people & activities

Repro Restriction: The McKee Archives is the copyright holder for the Stuckey materials.

Storage Location: Lawrence Stuckey collection

Images



Brandon Native Sons Hockey Club

http://archives.brandonu.ca/en/permalink/descriptions9120

Part Of: RG 11 Lawrence Stuckey fonds

Creator: Clark J. Smith



Description Level: Item
Series Number: 3.1

Item Number: 1-2002.3.1AH7

Accession Number: 1-2002
GMD: graphic
Date Range: 1933

Physical Description: 3 1/2" x 5"

Material Details: Negative

History / Biographical:

Junior champions of Manitoba and Thunder Bay; Brandon champions of Big Four League;

Source: A. Gurba

Custodial History:

For custodial history see the collection level description of the Lawrence Stuckey collection.

Scope and Content:

Brandon Native Sons Hockey Club, 1932-1933

Name Access: Brandon Native Sons Hockey Club

Subject Access: recreational activities

sports

team sports Hockey

Brandon sports people & activities

Repro Restriction: The McKee Archives is the copyright holder for the Stuckey materials.

Storage Location: Lawrence Stuckey collection

Images





Bus depot

http://archives.brandonu.ca/en/permalink/descriptions8739

Part Of: RG 11 Lawrence Stuckey fonds

Creator: Clark J. Smith (?)

Description Level: Item
Series Number: 3.9

Item Number: 1-2002.3.9.118

Accession Number: 1-2002
GMD: graphic
Date Range: 1940s

Physical Description: 8" x 10" (b/w)

History / Biographical:

The bus depot was located on the southeast corner of 11th Street and Princess Avenue. It is currently (August 2008) a professional building.


Scope and Content:

Photograph shows the ticket counter, benches in the waiting area and a portion of the lunch counter.

Repro Restriction: The McKee Archives is the copyright holder for the Stuckey materials.

Storage Location: RG 5 photograph storage drawer

Images





Bus depot

http://archives.brandonu.ca/en/permalink/descriptions10062

Part Of: RG 11 Lawrence Stuckey fonds

Creator: Clark J. Smith (?)

Description Level: Item
Series Number: 3.9

Item Number: 1-2002.3.9.117

Accession Number: 1-2002
GMD: graphic
Date Range: 1940s

Physical Description: 8" x 10" (b/w)

History / Biographical:

The bus depot was located on the southeast corner of 11th Street and Princess Avenue. It is currently (August 2008) a professional building.

Scope and Content:

Photograph shows the lunch counter.

Repro Restriction: The McKee Archives is the copyright holder for the Stuckey materials.

Storage Location: RG 5 photograph storage drawer

Images





Central refiners

http://archives.brandonu.ca/en/permalink/descriptions8753

Part Of: RG 11 Lawrence Stuckey fonds

Creator: Clark J. Smith

Description Level: Item
Series Number: 3.9

Item Number: 1-2002.3.9.128

Accession Number: 1-2002
GMD: graphic
Date Range: c. 1940
Physical Description: 8" x 10" (b/w)

History / Biographical:

Central Refiners, which opened in 1936, was located at the southeast corner of 18th Street and Richmond Avenue. Initially owned and operated locally, the refinery was born from one of the old skimming plants that predated refining in Western Canada. That early plant skimmed the gasoline products from Turner Valley crude oil, using the collection material basically as tractor fuels to supply the farmers of the area.

The operation took a big step forward when it was allied with Anglo Canadian, a Calgary-based oil drilling exploration company, and turned into a proper refinery to refine the crude oil. That crude oil was hauled to Brandon by tank cars from the Anglo Canadian Turner Valley wells until about 1950 when the first trans-Canada popline was completed and a loop extended to the Brandon refinery.

In the early 1940s, shortly after it had been completed as a catalytic refinery, the plant went in to war production, producing the aviation gasolines used by the Commonwealth Air Trining Program in western Manitoba.

As Central REfiners and as Anglo Canadian Oils, the company was essentially a local one with businessmen and farmers of Brandon and western Manitoba owning big portions of the shares. In 1951, the British American Oil company purchased sharsin Anglo Canadian Oils and in 1964 BA became the principal owner.

Due to techonological and economic factors British American Oil Company decided to close the Brandon refinery, effective April 1, 1969.

Scope and Content:

Photograph of Central Refiners.

Notes: History/Bio information taken from the article "Death knell for refinery" in

the September 18, 1968 edition of the Brandon Sun.

Repro Restriction: The McKee Archives is the copyright holder for the Stuckey materials.

Storage Location: RG 5 photograph storage drawer

Images



Central refiners



http://archives.brandonu.ca/en/permalink/descriptions8754

Part Of: RG 11 Lawrence Stuckey fonds

Creator: Clark J. Smith

Description Level: Item
Series Number: 3.9

Item Number: 1-2002.3.9.129

Accession Number: 1-2002
GMD: graphic
Date Range: c. 1940

Physical Description: 8" x 10" (b/w)

History / Biographical:

Central Refiners, which opened in 1936, was located at the southeast corner of 18th Street and Richmond Avenue. Initially owned and operated locally, the refinery was born from one of the old skimming plants that predated refining in Western Canada. That early plant skimmed the gasoline products from Turner Valley crude oil, using the collection material basically as tractor fuels to supply the farmers of the area.

The operation took a big step forward when it was allied with Anglo Canadian, a Calgary-based oil drilling exploration company, and turned into a proper refinery to refine the crude oil. That crude oil was hauled to Brandon by tank cars from the Anglo Canadian Turner Valley wells until about 1950 when the first trans-Canada popline was completed and a loop extended to the Brandon refinery.

In the early 1940s, shortly after it had been completed as a catalytic refinery, the plant went in to war production, producing the aviation gasolines used by the Commonwealth Air Trining Program in western Manitoba.

As Central REfiners and as Anglo Canadian Oils, the company was essentially a local one with businessmen and farmers of Brandon and western Manitoba owning big portions of the shares. In 1951, the British American Oil company purchased sharsin Anglo Canadian Oils and in 1964 BA became the principal owner.

Due to technological and economic factors British American Oil Company decided to close the Brandon refinery, effective April 1, 1969.

Scope and Content:

Photograph of Central Refiners.

Notes: History/Bio information taken from the article "Death knell for refinery" in

the September 18, 1968 edition of the Brandon Sun.

Repro Restriction: The McKee Archives is the copyright holder for the Stuckey materials.

Storage Location: RG 5 photograph storage drawer

Images





Central refiners

http://archives.brandonu.ca/en/permalink/descriptions8755

Part Of: RG 11 Lawrence Stuckey fonds

Creator: Clark J. Smith

Description Level: Item
Series Number: 3.9

Item Number: 1-2002.3.9.130

Accession Number: 1-2002
GMD: graphic
Date Range: c. 1940

Physical Description: 8" x 10" (b/w)

History / Biographical:

Central Refiners, which opened in 1936, was located at the southeast corner of 18th Street and Richmond Avenue. Initially owned and operated locally, the refinery was born from one of the old skimming plants that predated refining in Western Canada. That early plant skimmed the gasoline products from Turner Valley crude oil, using the collection material basically as tractor fuels to supply the farmers of the area.

The operation took a big step forward when it was allied with Anglo Canadian, a Calgary-based oil drilling exploration company, and turned into a proper refinery to refine the crude oil. That crude oil was hauled to Brandon by tank cars from the Anglo Canadian Turner Valley wells until about 1950 when the first trans-Canada popline was completed and a loop extended to the Brandon refinery.

In the early 1940s, shortly after it had been completed as a catalytic refinery, the plant went in to war production, producing the aviation gasolines used by the Commonwealth Air Trining Program in western Manitoba.

As Central REfiners and as Anglo Canadian Oils, the company was essentially a local one with businessmen and farmers of Brandon and western Manitoba owning big portions of the shares. In 1951, the British American Oil company purchased sharsin Anglo Canadian Oils and in 1964 BA became the principal owner.

Due to techonological and economic factors British American Oil Company decided to close the Brandon refinery, effective April 1, 1969.

Scope and Content:

Photograph of Central Refiners.

Notes: History/Bio information taken from the article "Death knell for refinery" in

the September 18, 1968 edition of the Brandon Sun.

Repro Restriction: The McKee Archives is the copyright holder for the Stuckey materials.

Storage Location: RG 5 photograph storage drawer

Images





Cumming & Dobbie Team, Dray & Office

http://archives.brandonu.ca/en/permalink/descriptions9503

Part Of: RG 11 Lawrence Stuckey fonds

Creator: Clark J. Smith

Description Level: Item
Series Number: 3.1

Item Number: 1-2002.3.1E23

Accession Number: 1-2002
GMD: graphic
Date Range: [192-]
Physical Description: 3 1/2" x 5"
Material Details: Negative

History / Biographical:

City weigh scale was in a lane behind city hall. Draymen had to weigh coal loads and get duplicate slips for customer & office.

Custodial History:

For custodial history see the collection level description of the Lawrence Stuckey collection.

Scope and Content:

Cumming & Dobbie Team, Dray & Office

Notes: Located on the east side of 200 block of Ninth St.

Original City Hall in background

Additional historical information provided by the Fred McGuinness

collection (20-2009).

Name Access: Cumming & Dobbie

Subject Access: businesses

coal wood

industrial minerals

Brandon business buildings & facilities before 1940

Repro Restriction: The McKee Archives is the copyright holder for the Stuckey materials.

Storage Location: Lawrence Stuckey collection

Images





Doig Store Ltd. window display

http://archives.brandonu.ca/en/permalink/descriptions8740

Part Of: RG 11 Lawrence Stuckey fonds

Creator: Clark J. Smith (?)

Description Level: Item
Series Number: 3.9

Item Number: 1-2002.3.9.119

Accession Number: 1-2002

GMD: graphic

Date Range: 1940s?

Physical Description: 8" x 10" (b/w)

History / Biographical:

Doig Store Ltd. was located on the west side of 10th Street in the 100 block. It opened c. 1906.


Scope and Content:

Photograph shows the Wabasso Cotton week window display at Doig Store Ltd. The photograph was taken at night.

Repro Restriction: The McKee Archives is the copyright holder for the Stuckey materials.

Storage Location: RG 5 photograph storage drawer

Images





Gillis & Warren Building

http://archives.brandonu.ca/en/permalink/descriptions9487

Part Of: RG 11 Lawrence Stuckey fonds

Creator: Clark J. Smith

Description Level: Item
Series Number: 3.1

Item Number: 1-2002.3.1E14

Accession Number: 1-2002
GMD: graphic
Date Range: [193-]
Physical Description: 3 1/2" x 5"
Material Details: Negative

Custodial History:

For custodial history see the collection level description of the Lawrence Stuckey collection.

Scope and Content:

Gillis & Warren Building

Notes: Located on the north side of the 1200 block of Princess Ave.

Name Access: Gillis & Warren Building

Subject Access: businesses

service stations

Brandon business buildings & facilities before 1940

Repro Restriction: The McKee Archives is the copyright holder for the Stuckey materials.

Storage Location: Lawrence Stuckey collection

Images





Katherine Stinson & Aircraft at Camp Hughes

http://archives.brandonu.ca/en/permalink/descriptions9781

Part Of: RG 11 Lawrence Stuckey fonds

Creator: Clark J. Smith

Description Level: Item
Series Number: 3.1

Item Number: 1-2002.3.1L8

Accession Number: 1-2002

GMD: graphic

Date Range: July 22, 1916

Physical Description: 3 1/2" x 5"

Material Details: Negative

History / Biographical:

This photo was taken by C.J. Smith for Bryant Studio. Bryant Studio (I believe) was opened in 1907 by Smith for Bryant. Smith later bought the studio when Bryant planned to close it. The same studio was subsequently purchased by L.A. Stuckey on January 1, 1958. LAS.

Custodial History:

For custodial history see the collection level description of the Lawrence Stuckey collection.

Scope and Content:

Photo of Katherine Stinson and her aircraft at Camp Hughes, including Army officers and nurses.

Notes: See Lawrence Stuckey file (Finding Aids) for biography of Katherine

Stinson.

Name Access: Katherine Stinson & Aircraft

Subject Access: Transportation

air transportation

aircraft airplanes

Brandon Transportation (other than rail)

Repro Restriction: The McKee Archives is the copyright holder for the Stuckey materials.

Storage Location: Lawrence Stuckey collection

Images





Lawrence Stuckey photograph collection - unsorted materials

http://archives.brandonu.ca/en/permalink/descriptions8622

Part Of: RG 11 Lawrence Stuckey fonds

Creator: Clark J. Smith

Lawrence Stuckey

Description Level: Sub-series

Series Number: 3.9
Accession Number: 1-2002
GMD: graphic

History / Biographical:

Stuckey left a variety of materials in his collection in an unsorted state. Rather than allocate those materials to one of the existing sub-series, the McKee Archives chose to artificially create this sub-series, which has been designated "unsorted materials."

For history/bio information for Lawrence Stuckey see the collection level description of the Lawrence Stuckey collection.

Custodial History:

For custodial history see the collection level description of the Lawrence Stuckey collection.

Scope and Content:

Sub-series consists of photographic prints, photograph albums, postcards and negatives covering a variety of subjects including Brandon, ships, boats, threshermens' reunions, and rural Manitoba. Some of the prints correspond with negatives held in other sub-series in the Stuckey collection. If possible, the connection between the print and negative has been made at the item level. Some of the items are original and quite rare.

The dates given for many of the prints in this sub-series refer to the date the photograph was taken and not the date the print was made from the original negative.

Notes: Unidentifiable photographs not taken by Lawrence Stuckey and

redundant prints were culled.

Repro Restriction: The McKee Archives is the copyright holder for the Stuckey materials.

Storage Location: Lawrence Stuckey collection



MacArthur Transportation Co. Ltd.

http://archives.brandonu.ca/en/permalink/descriptions9494

Part Of: RG 11 Lawrence Stuckey fonds

Creator: Clark J. Smith

Description Level: Item
Series Number: 3.1

Item Number: 1-2002.3.1E21

Accession Number: 1-2002
GMD: graphic
Date Range: [193-]
Physical Description: 3 1/2" x 5"
Material Details: Negative

Custodial History:

For custodial history see the collection level description of the Lawrence Stuckey collection.

Scope and Content:

MacArthur Transportation Co. Ltd.

Notes: Located on the east side of the 100 block of 7th Street (next to Fire Hall).

Photo shows Leyland bus used on south end route & furniture van.

Copy of 8x10 neg by C.J. Smith.

Name Access: MacArthur Transportation Co. Ltd.

MacArthur & Son Ltd.

Subject Access: businesses

buses trucking

passenger services

taxi

Brandon business buildings & facilities before 1940

Repro Restriction: The McKee Archives is the copyright holder for the Stuckey materials.

Storage Location: Lawrence Stuckey collection

Images





Manitoba power commission building and transformers

http://archives.brandonu.ca/en/permalink/descriptions8748

Part Of: RG 11 Lawrence Stuckey fonds

Creator: Clark J. Smith

Description Level: Item
Series Number: 3.9

Item Number: 1-2002.3.9.127

Accession Number: 1-2002
GMD: graphic
Date Range: c. 1920

Physical Description: 8" x 10" (b/w)

History / Biographical:

Located at 235 10th Street.

Scope and Content:

Photograph is looking southeast from the west side of 10th Street and shows the Manitoba Power Commission building and its transformers. The tracks for the Municipal Street Railway system are visible running north to south down 10th Street.

Repro Restriction: The McKee Archives is the copyright holder for the Stuckey materials.

Storage Location: RG 5 photograph storage drawer

Images





McLaren School

http://archives.brandonu.ca/en/permalink/descriptions9376

Part Of: RG 11 Lawrence Stuckey fonds

Creator: Clark J. Smith

Description Level: Item
Series Number: 3.1

Item Number: 1-2002.3.1DA24(1)

Accession Number: 1-2002
GMD: graphic
Date Range: 1917

Physical Description: 3 1/2" x 5"

Material Details: Negative

History /
Biographical:
Built 1917

Custodial History:

For custodial history see the collection level description of the Lawrence Stuckey collection.

Scope and Content:

First McLaren School

Notes: Located Between 2nd & 3rd Streets on Brandon Ave.

Two negatives - large is best.

[Mr. Stuckey put 2 negatives in the same envelope. We have separated

them and numbered them DA24(1) and DA24(2).]

Name Access: McLaren School

Subject Access: schools

elementary schools junior high schools Brandon Schools

Repro Restriction: The McKee Archives is the copyright holder for the Stuckey materials.

Storage Location: Lawrence Stuckey collection

Images





McLaren School

http://archives.brandonu.ca/en/permalink/descriptions9377

Part Of: RG 11 Lawrence Stuckey fonds

Creator: Clark J. Smith

Description Level: Item
Series Number: 3.1

Item Number: 1-2002.3.1DA24(2)

Accession Number: 1-2002
GMD: graphic
Date Range: 1917

Physical Description: 3 1/2" x 5"

Material Details: Negative

History /
Biographical:
Built 1917

Custodial History:

For custodial history see the collection level description of the Lawrence Stuckey collection.

Scope and Content:

First McLaren School

Notes: Located Between 2nd & 3rd Streets on Brandon Ave.

Two negatives - large is best.

[Mr. Stuckey put 2 negatives in the same envelope. We have separated

them and numbered them DA24(1) and DA24(2).]

Name Access: McLaren School

Subject Access: schools

elementary schools junior high schools Brandon Schools

Repro Restriction: The McKee Archives is the copyright holder for the Stuckey materials.

Storage Location: Lawrence Stuckey collection

Images

