

S. J. McKee Archives



Atkinson II site 2004 - day camp visitors

http://archives.brandonu.ca/en/permalink/descriptions12245

Part Of: RG 7 Beverley Nicholson fonds

Description Level: Item
Series Number: 2.1.3.5
Item Number: 2.1.3.5.5
Accession Number: 1-2010
GMD: graphic
Date Range: 2004

Physical Description: 1024 x 768 (302)

Material Details: JPEG

History / Biographical:

Photograph taken during 2004 Brandon University Archaeology excavations at Atkinson II site.

Scope and Content:

Day camp visitors at the Atkinson II site 2004.

Name Access: Atkinson II site 2004 - day camp visitors

Subject Access: Archaeology

North lauder locale Atkinson site DiMe-27

Atkinson II site 2004 photographs

Images





Flintstone Hill 1997 - students on top of the bank

http://archives.brandonu.ca/en/permalink/descriptions12313

Part Of: RG 7 Beverley Nicholson fonds

Description Level: Item
Series Number: 2.2.1.5
Item Number: 2.2.1.5.10
Accession Number: 1-2010
GMD: graphic
Date Range: 1997

Physical Description: 1118 x 790(489)

Material Details: JPEG

History / Biographical:

Photograph taken during 1997 Brandon University Archaeology survey at Flintstone Hill.

Scope and Content:

Students watching the bison skull recovery from the top of the bank.

Name Access: Flintstone Hill 1997 - students on top of the bank

Subject Access: Archaeology

North lauder locale Flintstone Hill DiMe-26

Flintstone Hill 1997 - students on top of the bank

Images





Robert Troy Blair fonds

http://archives.brandonu.ca/en/permalink/descriptions13300

Part Of: RG 1 Brandon College fonds

Description Level: Sub-series
Accession Number: 18-2013

GMD: multiple media

Date Range: September 1950 - June 1954

Physical Description: 2 scrapbooks (7.5 cm)

Physical Condition: Excellent

History / Biographical:

Robert (Bob) Troy Blair was born on March 11, 1930 in Brandon, MB. His first six years were spent in Alexander, MB, where his father and uncle operated a grocery store. In 1936, his family moved to Souris, MB, where his father ran a grocery store. Blair received his primary and high school education, with the exception of Grade 12, in Souris.

Blair remembers his school years in Souris as mainly happy years. He was involved with both piano and organ music lessons. he was never interested in physical sports with the exception of golf. World War II broke out in September of 1939. Souris became the site of #17 SFTS and home base for the British Commonwealth Air Training Plan. Many of the service men came from England, Australia and New Zealand. Blair's mother always entertained at least two for dinner every Sunday. Rationing of sugar, tea and coffee, butter and meat became a way of life. Blair had the job every Saturday of pasting the ration coupons into booklets. It was also when he was in Grade 6, that Blair realized he was more attracted to boys than to girls. Perhaps it was because so many attractive airmen surrounded him!

In November of 1947, the Blair family relocated to Alexander where Bob Blair finished his Grade 11. This was not a good year due to bullying. In September of 1948, Blair moved to Winnipeg to attend United College for his Grade 12. Upon completion of Grade 12, Blair remained in Winnipeg until June 1950. he worked at a number of businesses - Gestetner, Eaton's Mail Order shoe department, Maple Leaf Milling, and the drug store in the Medical Arts Building. In September 1950, he entered Brandon College. Blair was very active in extracurricular affairs while at Brandon College; particularly drama. Following his B.A. he enrolled in the Education Faculty, having decided to become a teacher.

Blair's teaching career spanned 34 years. All but one year was spent in the Brandon School Division. On his first day of teaching in the Division he met the man with whom he would spend the next 46 years. He was primarily a teacher of English and Music. A highlight of his career was exchange teaching in Sacramento, California in 1961. Orientation for exchange took place in August in Washington, D.C., where Blair had the opportunity to meet President J.F. Kennedy. He vividly recals the morning that JFK was assassinated on November 22, 1963. In September 1965, Blair assumed the principalship of Park School and in September of 1969, the same position at George Fitton School where re remained until his retirement in 1989. He was a member of the Brandon Picnipals' Association, the National Association of Elementary School Principals, and servedas President of the Brandon Teachers' Association. Among his major accomplishments during his time as principal were the introduction of a centralized school library in both Park and George Fitton Schools and the integration of special needs students into regular classroom situations wherever possible. He was made a Life Member of the Manitoba Teachers' Society (Brandon) in June 1990. Following his retirement Blair worked as a Library Automation Consultant (1989-1993).

Blair also had numerous community involvements during his time in Brandon. he was active in the Brandon Little Theatre (Best Actor Award, Manitoba Drama Festival for One Act Plays in 1963), the Brandon Festival of the Arts, the Eckhardt-Gramatte National Music Competition, and Arm Industries to name a few.

Following the death of his partner in 2001, Blair moved to Saskatoon to live with a younger gay couple. He has been active in volunteerism: as an Ambassador for the Saskatoon Airport Authority, assistant with the Saskatoon Health Region's Immunization Clinics, information clerk for the Festival of Trees, data entry clerk for the Saskatoon Music Festival, on the Board of the Saskatoon Jazz Society, and Hospitality Coordinator for the Saskatoon Jazz Festival.

As of October 2013, Bob Blair continues to live in Saskatoon, SK.

Custodial History:

Records were in Blair's possession until he donated them to the Mckee Archives on Homecoming weekend October 2013.

Scope and Content:

Fonds consists of two scrapbooks containing 145 photographs and ephemera (play and graduation programs, tickets, pins, newspaper clippings) documenting Bob Blair's days at Brandon College. Social events and extra-curricular activities are heavily featured in the two scrapbooks. Also included are graduation portraits for the Classes of 1951, 1952 and 1953. Of the 145 photographs all are black and white except for two photos of the Class of '53 reconvocation (May 1993), and one from the Class of '53 reunion (2003).

Notes: History/Bio provided by Bob Blair (October 2013).

Name Access: Brandon College

Angus Jackson Pat Magnacca Freshie Week Senior Stick

Harvest Cabaret

Sigma Mu Glee Club Bob Blair

Lady Stick

Jack Yeomans

Walter Dinsdale

Don Cronk

Bob McPherson Lorne Watson Marg Sanderson

Hazel Turnbull

Claudia Dickey

Gordon Bradley

Terry Prysiazniuk

Diane Lissaman

Joan Garnett

Doris Penstock

Dianne Macdonald

Ivey Graham

Joyce Pickard

Cathy Crawford

Roberta Wilkie

Marie Kullberg

Isabel Lyon

Shirley Pryce

J.R.C. Evans

Marjorie Kyles

Jo Thordarson

Ross George

Edward Perry

Ernest Birkinshaw

Barney Thordarson

Fall Formal

Variety Night

Installation Night

Paul McKinnon

The Saga of Brandon

Bill White

Ron Bell

Jerry Jerret

Rosa Ziolkowski

Murray Smith

Class of 1951

Harold Moffat

Bill Sutherland

Murray Coulthard

Frank Adamski

John McLean

Jack Medd

Jack Muir

Bill Fraser

Ken Morrison

Clifford Kitson

Ray Brown

Mike Doig

Ernie Shaw

Jack Scott

Doreen Dennison

Lois Kennedy

Lorna Prokaska

Ferne Henderson

Doreen Fedoruk

Marg Leckie

Freshie Parade

Helen Batho

Fred Calverly

Jim Crawford

Verda Peden

Olga Evasko

Betty Finch

Fred Schwarok

Jim Struthers

Muriel Bedford

John Brown

Freshie Royalty

Booster Night

Mary Jane Sexton

Marilyn Rust

Mildred McMurray

Mary-Jane MacLachlan

George Leask

George Jakubowski

Jack Purvis

My Sister Eileen

Edith Laycock

Ivey Robbins

Ken Campbell

Mac Andrews

Marion Simmons

Arnold Minish

Madeline Irving

Ernie Criddle

Don Dillistone

Gordon Hunter

Cathy Nelson

Jim Kelleher

JIIII I CHEHEL

Anne Kelleher

Neil McKellar

Ron Doupe

Bruce Watson

Neil MacKay

Peter Prokaska

Roger Ramsden

Bill Bridgett

Graham Hunt

John Muirhead

David Brodie

Murray MacDonald

Dr. Kidd

Cam Finlay

Blair MacRae

Donna McPhail

Louise Hoey

Agnes Nicholson

Jean Allan

Joan Urie

Royce Richardson

Don Rousell

Bill Black

Ken McNeeley

Rosalie Prokopchuk

Jean Morrison

Jacice Forrest

Fuzz Fedoruk

Brian Davison

Joan MacLachlan

First International Relations Club Conference

Minot Teachers' College

International Peace Gardens

Bruce McIlroy

Jean Shingfield

Campaign Week

Sigma Mu Dance

Arnold Wawruch

Jack Meyers

Jack Hilton

Bev Francis

Bert Gogol

Dick McDonald

Frank McKinnon

Stuart Craig

John Blackwood

Norman Hedison

Bob Hilton

John Minions

Kay Oliver

Mary Jane MacLachlan

Ben Ward

Ken Gunning

Trevor McNeely

Hilton Stewart

Jerry Graham

Bette Mitchell

Joan Curlock

Faye Myers

Jean Hannah

Mary Babuick

Mr. College Spirit

John Augustus McGee

Don Dillstone

Flora Johnson

Del Gusdal

Color Night

Don Burrows

Jim Casey Trophy

Marj Kyles

Prince Edward Hotel

Class Day

Dahl Harvey

Shirley Mitchell

Al Burton

Irving Bateman

Joyce Marie Thordarson

Eileen McFadden

Patricia Pope

Louise Astle

Ariel Genik

Western Canada Student Teacher Conference

Brandon College Glee Club

Be Your Age

lke Prokaska

Joan Hilton

Fred Lynch

Garth Kidd

lvy Robbins

Joyce Dunham

Shirley Popple

Grand March

Westley Wong

Stewart Perdue

H.V. Kidd

J.E.M. Young

Adelene Bailey

Mrs. Evans

Dennis Anderson

Stanley Knowles

Edward Schreyer

Lou Visentin

Subject Access: Student government

initiations

student activities

dances basketball talent shows

drama productions major productions

Hockey
graduations
programs
parades
dorm rooms
student housing
literary "B's"
college letters
class flags
banquets

Storage Location: 2013 accessions



Red banner day (Rosser Avenue)

http://archives.brandonu.ca/en/permalink/descriptions13362

Part Of: CKX fonds
Creator: CKX

Description Level: Item

Series Number: R

Item Number:11-2010.R93Accession Number:11-2010GMD:graphicDate Range:1963

Physical Description: 5" x 4" (b/w)
Material Details: Negative

Custodial History:

See fonds level of the CKX records for custodial history.

Scope and Content:

Image of a street in Brandon.

Name Access: CKX

Bank of Montreal
Tip Top Tailors

Ricki's Ladies' Ready to Wear Store

Binkley Motors

Dayton's

Clement Block

Brandon Musical Supply

Subject Access: building exteriors

businesses

signs and signboards

retail trade

winter

clothing stores

automobile dealerships

cars

persons

Storage Location: CKX fonds - 2010 accessions

Images





Umphrey Centre drawing

http://archives.brandonu.ca/en/permalink/descriptions13492

Part Of: RG 6 Brandon University fonds

Creator: Robinson
Description Level: Item

Series Number: 16.3 Item Number: 34

GMD: graphic Date Range: [197-]

Physical Description: 27" x 17.5" (color)

Material Details: On matting

Scope and Content:

Architectural rendering of the Jeff Umphrey Memorial Centre and Bank of Montreal located on the north side of Victoria Avenue.

Name Access: Jeff Umphrey Centre

Bank of Montreal Victoria Avenue

Subject Access: campus buildings

drawings

Storage Location: RG 6 Brandon University fonds

Series16: Brandon University/College artifacts

16.3 Artifacts - other

Storage Range: Oversize drawer 8



Dominion Day on Rosser Avenue

http://archives.brandonu.ca/en/permalink/descriptions13697

Part Of: Fred McGuinness collection

Description Level: Item

Series Number: McG 9

Item Number: 20-2009.7

Accession Number: 20-2009

GMD: graphic

Date Range: 1906

Physical Description: 6" x 4" (b/w)
Material Details: on matting

Physical Condition: Photographs have been glued to a backing board that has warped over

time

Scope and Content:

Photograph shows street view of north side of Rosser Avenue, primarily the 700 block. Horse and buggies are travelling on the avenue and pedestrians fill the sidewalks. Union Jacks and English flags are mounted from the windows on the Fleming and Beaubier blocks. Flag banners are drapped across Rosser Avenue. Businesses visible in the Fleming Block include: Lowes Brothers Clothing and Spring Park Nurseries. Businesses visible in the Beaubier Block include the Empire Hotel. Businesses east of the Empire Hotel are grocer A.M. Percival and the Brandon Hardware Company. An advertisement for the Northern Bank is affixed to a telephone pole on the southside of the street.

Notes: Writing on the front of the photograph matting reads: July 1 1906, 314.

One photograph (20-2009.8) is glued below and another, 20-2009.6, is glued on the reverse side. Page appears to be from a photo album.

Name Access: Fleming Block

Lowes Brothers Clothing

Spring Park Nurseries Limited

Empire Hotel

D.W. Beaubier Block

A.M. Percival

Brandon Hardware Company

Rosser Avenue

Subject Access: Street scene

Transportation

downtown

grocers

storefronts

Dominion Day

horses

Storage Location: RG 5 photograph storage drawer 2 (hanging photos)

Images





Dominion Day on Rosser Avenue

http://archives.brandonu.ca/en/permalink/descriptions13698

Part Of: Fred McGuinness collection

Description Level: Item
Series Number: McG 9

Item Number:20-2009.8Accession Number:20-2009GMD:graphicDate Range:1906

Physical Description: 6" x 4" (b/w)

Material Details: on matting

Physical Condition: Photographs have been glued to a backing board that has warped over

time

Scope and Content:

Photograph shows street view of north side of Rosser Avenue, primarily the 700 block. Horse and buggies are travelling on the avenue and pedestrians fill the sidewalks. Union Jacks and English flags are mounted from the windows on the Fleming and Beaubier blocks. Flag banners are drapped across Rosser Avenue. Businesses visible in the Fleming Block include: Lowes Brothers Clothing and Spring Park Nurseries. Businesses visible in the Beaubier Block include the Empire Hotel. Businesses east of the Empire Hotel are grocer A.M. Percival and the Brandon Hardware Company. An advertisement for the Northern Bank is affixed to a telephone pole on the southside of the street. The street is lined with litter and a number of dogs can be seen roaming the area.

Notes: Writing on the front of the photograph matting reads: 313 July 1906. One

photograph (20-2009.8) is glued below and another, 20-2009.6, is glued

on the reverse side. Page appears to be from a photo album.

Name Access: Fleming Block

Lowes Brothers Clothing

Spring Park Nurseries Limited

Empire Hotel

D.W. Beaubier Block

A.M. Percival

Brandon Hardware Company

Rosser Avenue

Subject Access: Street scene

Transportation

downtown

grocers

storefronts

Dominion Day

dogs

horses

Storage Location: RG 5 photograph storage drawer 2 (hanging photos)

Images





Men's lacrosse team

http://archives.brandonu.ca/en/permalink/descriptions13744

Part Of: Fred McGuinness collection

Creator: Photograph by: Mrs. R.E. Carr [Rosetta Ernestine Watson Carr],

Winnipeg

Description Level: Item

Series Number: McG 9

Item Number: 20-2009.55

Accession Number: 20-2009

GMD: graphic

Date Range: [1883-1899]

Physical Description: 5.5" x 3.25" (b/w)

Material Details: on matting

Physical Condition: Photograph is gouged

Scope and Content:

Photograph is a studio portrait of a men's lacrosse team. Two men are in suits and the remainder of the players are wearing striped sweaters and the goalie is wearing pads.

Notes: John Brodie is possibly in the photograph, back row, second from the left.

Photograph date obtained from time period in which Rosetta Ernestine Carr worked in Winnipeg. (Source: Virginia G. Berry, "WATSON, ROSETTA ERNESTINE," in Dictionary of Canadian Biography, vol. 13, University of Toronto/Université Laval, 2003—, accessed November 17,

2015,

http://www.biographi.ca/en/bio/watson_rosetta_ernestine_13E.html.)

Name Access: John Brodie

Subject Access: lacrosse

team photos team sports

sports

sports people & activities

Storage Location: RG 5 photograph storage drawer 2 (hanging photos)

Images



Law bowling team 1914-1915



http://archives.brandonu.ca/en/permalink/descriptions13794

Part Of: Fred McGuinness collection

Description Level: Item
Series Number: McG 9

Item Number:20-2009.103Accession Number:20-2009GMD:graphicDate Range:1915

Physical Description: 9.25" x 5" (b/w)

Material Details: On matting

Physical Condition: Top half of mat is missing

History / Biographical:

The Brandon Daily Sun (02 Februrary 1915, 7) identified the members of the five-man bowling team as: Bowler, Kerr, Foster, Buck, and Crawford. According to the Henderson's 1914 Brandon City Directory, these lawyers are: John R. Bowler and N. Whitby Kerr of Coldwell, Coleman & Bruce; G. Herbert Foster and A.G. buckingham of Kilgor, Buckingham & Foster; and Howard L. Crawford of S.H. McKay.

Scope and Content:

Photograph shows a team studio portrait of the lawyers' bowling team (1914-1915), winners of the Commerce League. All the men are standing and are arranged in the portrait according to height. (L to R): Herb Foster, Judge A.G.(Arthur Gordon) Buckingham, "Krug" (H.L.) Crawford, N. Whitby Kerr, and Reg Bowler.

Notes: Writing on the front of the photograph reads: Law Bowling Team, 1914-

1915, Winners Commerce League. Names for the photograph were

provided by Eileen Trott, Daly House Museum.

Name Access: Law Bowling Team

N.W. Kerr

H.L. Crawford

N. Whitby Kerr

Subject Access: athletes

sports people & activities

bowling lawyers

Storage Location: McGuinness oversize storage drawer (1-2015)

Images





Methodist Mission Sunday School Picnic

http://archives.brandonu.ca/en/permalink/descriptions14004

Part Of: Fred McGuinness collection

Description Level: Item
Series Number: McG 9
Item Number: 1-2015.74
Accession Number: 1-2015
GMD: graphic
Date Range: 1915

Physical Description: 5.5" x 3.5" (b/w)

Material Details: postcard

Physical Condition: Top left corner is bent

Custodial History:

Photograph was given to Fred McGuinness by Linda Bilkoski (nee Lepard) of Lac du Bonnet,

Scope and Content:

Photograph shows a large group of men, women and children posing in a park. A man in a WWI Canadian uniform is standing in the back row, left-hand side.

Notes: Writing on the back of the photograph reads: Methodist Mission Sunday

School Picnic taken in the Assiboine [sic.] Park. 1st 1915. 1915. Mr. Hugh Connolly Minister, Mr. Fred Denstedt, Teacher. Miss Hornbrook, Bible Class teacher. Mr. John Davies, Choir Leader. Mrs. Foreman in the center in dark dress the oldest member & four babies. Mrs. E. Harden,

33-10th Street N., City.

Name Access: Assiniboine Park

Subject Access: picnics

World War I churches

church & school people
Churches and Church Life

Storage Location:

RG 5 photograph storage drawer 2 (hanging photos)

Arrangement:

McG 4.1 File 27

Images





George and Mary Porterfield

http://archives.brandonu.ca/en/permalink/descriptions14008

Fred McGuinness collection

Description Level: ltem Series Number: McG9 Item Number: 1-2015.78 Accession Number: 1-2015 GMD: graphic Date Range: [1920s]

Physical Description: 5.5" x 3.25" (b/w)

Custodial History:

Photograph given to Fred McGuinness by Helen Turner

Scope and Content:

Photograph shows a man - George Porterfield - and woman - Mary Porterfield - posing with a vehicle on a farm property.

Notes: Writing on the back of the photograph reads: Taken in the Summer at one

> of the neighbour homes George & myself. Note attached to the back of the photograph reads: George & Mary got married on June 6th 1923 and

lived on the farm. This is their first car.

Name Access: George Porterfield

Subject Access: Transportation

> automobiles motor cars

farms rural life

Storage Location: RG 5 photograph storage drawer 2 (hanging photos)

Arrangement: McG 1.2 file 20

Images





Medicine Hat Exhibition and Stampede - Parade Day 1

http://archives.brandonu.ca/en/permalink/descriptions14142

Part Of: Fred McGuinness collection

Creator: Photographer: Howard Heid, Medicine Hat News

Description Level: Item
Series Number: McG 9
Item Number: 1-2015.211
Accession Number: 1-2015
GMD: graphic
Date Range: 1962

Physical Description: 10" x 8" (b/w)

History / Biographical:

The Medicine Hat Exhibition and Stampede Parade Day was held on Thursday, July 19, 1962, at 9:30 a.m. The local newspaper reported that approximately 24,000 people were in attendance to see parade marshall Rod Ashburner leading 175 entries consisting of 90 floats, 75 horses, and 10 bands. There were 19 parade categories eligible for \$12,000 in prize money and included: junior and senior cowboys and cowgirls; fancy and Shetland ponies; sulky class open; comic, commercial, industrial and organizational floats; decorated cars; special ranch class; 4-H Clubs; and a non-competitive class.

The parade route started at Second St. and Allowance Ave., from Second St. to Ash Ave., north on Ash to First St. S.E., from First St. S.E. to Fourth Ave., south to Second St. to South Railway St., south on South Railway St. to Third St., with a finish at McLeod Trail. A route map was published in the Medicine Hat News the day before the parade.

Aerial photographs of the parade were taken by Medicine Hat News photographer Howard Heid (1930-2005) from the private helicopter of John Bourn. Bourn was a pilot from Woodville, Wisconsin, who chartered his four-seater helicopter for sight-seers at exhibitions and stampedes across the county.

(Sources: Pat Currie, "Let 'Er Go!," Medicine Hat News, 19 July 1962,1; Harald Gunderson, "Eye in the Sky' Best Parade View," Medicine Hat News, 19 July 1962,1; "Parade Starts at 9:30 Sharp," 18 July 1962)

Scope and Content:

Photograph shows an aerial view of the Medicine Hat Exhibition and Stampede Parade route, with a focus on Second Street SE. A residential area showing homes with extensive backyard gardens can be seen. The South Saskatchewan River can be see on the right of the photograph.

Notes: This photograph shows the neighbourhood before rezoning and

commercial development.

Name Access: Medicine Hat

South Saskatchewan River

Subject Access: parades

floats

aerial photography

aerial views street scenes

gardens

Repro Restriction: Subject to Canadian Copyright Law

Storage Location: RG 5 photograph storage drawer 2 (hanging photos)

Arrangement:

BR #3 Family photos

Images





Medicine Hat Exhibition and Stampede - Parade Day 2

http://archives.brandonu.ca/en/permalink/descriptions14143

Part Of: Fred McGuinness collection

Creator: Photographer: Howard Heid, Medicine Hat News

Description Level: Item

Series Number: McG 9

Item Number: 1-2015.212

Accession Number: 1-2015
GMD: graphic
Date Range: 1962

Physical Description: 10" x 8" (b/w)

History / Biographical:

The Medicine Hat Exhibition and Stampede Parade Day was held on Thursday, July 19, 1962, at 9:30 a.m. The local newspaper reported that approximately 24,000 people were in attendance to see parade marshall Rod Ashburner leading 175 entries consisting of 90 floats, 75 horses, and 10 bands. There were 19 parade categories eligible for \$12,000 in prize money and included: junior and senior cowboys and cowgirls; fancy and Shetland ponies; sulky class open; comic, commercial, industrial and organizational floats; decorated cars; special ranch class; 4-H Clubs; and a non-competitive class.

The parade route started at Second St. and Allowance Ave., from Second St. to Ash Ave., north on Ash to First St. S.E., from First St. S.E. to Fourth Ave., south to Second St. to South Railway St., south on South Railway St. to Third St., with a finish at McLeod Trail. A route map was published in the Medicine Hat News the day before the parade.

Aerial photographs of the parade were taken by Medicine Hat News photographer Howard Heid (1930-2005) from the private helicopter of John Bourn. Bourn was a pilot from Woodville, Wisconsin, who chartered his four-seater helicopter for sight-seers at exhibitions and stampedes across the county.

(Sources: Pat Currie, "Let 'Er Go!," Medicine Hat News, 19 July 1962,1; Harald Gunderson, "Eye in the Sky' Best Parade View," Medicine Hat News, 19 July 1962,1; "Parade Starts at 9:30 Sharp," 18 July 1962)

Scope and Content:

Photograph shows an aerial view of the Medicine Hat Exhibition and Stampede Parade route, with a focus on Second Street SE. Visible store signs include: China Wonderland, Grey Cup Cafe, Lane Bros. & Gibson Ltd., Joy's, Marshall's, Monarch, Gardener's Used Cars, Provincial Treasury Branch, Furvey's Furniture and Appliances, J.J. Moore & Son, Club Cafe, Black Hardware Ltd., Regency Billards, and Sair's Shoe Hospital.

Name Access: Medicine Hat

South Saskatchewan River

Subject Access: parades

floats

aerial photography

aerial views street scenes

Repro Restriction: Subject to Canadian Copyright Law

Storage Location: RG 5 photograph storage drawer 2 (hanging photos)

Arrangement:

BR #3 Family photos

Images





Medicine Hat Exhibition and Stampede - Parade Day ${\bf 3}$

http://archives.brandonu.ca/en/permalink/descriptions14144

Part Of: Fred McGuinness collection

Creator: Photographer: Howard Heid, Medicine Hat News

Description Level: Item
Series Number: McG 9
Item Number: 1-2015.213
Accession Number: 1-2015
GMD: graphic
Date Range: 1962

Physical Description: 10" x 8" (b/w)

History / Biographical:

The Medicine Hat Exhibition and Stampede Parade Day was held on Thursday, July 19, 1962, at 9:30 a.m. The local newspaper reported that approximately 24,000 people were in attendance to see parade marshall Rod Ashburner leading 175 entries consisting of 90 floats, 75 horses, and 10 bands. There were 19 parade categories eligible for \$12,000 in prize money and included: junior and senior cowboys and cowgirls; fancy and Shetland ponies; sulky class open; comic, commercial, industrial and organizational floats; decorated cars; special ranch class; 4-H Clubs; and a non-competitive class.

The parade route started at Second St. and Allowance Ave., from Second St. to Ash Ave., north on Ash to First St. S.E., from First St. S.E. to Fourth Ave., south to Second St. to South Railway St., south on South Railway St. to Third St., with a finish at McLeod Trail. A route map was published in the Medicine Hat News the day before the parade.

Aerial photographs of the parade were taken by Medicine Hat News photographer Howard Heid (1930-2005) from the private helicopter of John Bourn. Bourn was a pilot from Woodville, Wisconsin, who chartered his four-seater helicopter for sight-seers at exhibitions and stampedes across the county.

(Sources: Pat Currie, "Let 'Er Go!," Medicine Hat News, 19 July 1962,1; Harald Gunderson, "Eye in the Sky' Best Parade View," Medicine Hat News, 19 July 1962,1; "Parade Starts at 9:30 Sharp," 18 July 1962)

Scope and Content:

Photograph shows an aerial view of the Medicine Hat Exhibition and Stampede Parade route, with a focus on the First Street SE and North Railway Street merge.

Notes: This photograph appeared on the front page of The Medicine Hat News

(19 July 1962).

Name Access: Medicine Hat

South Saskatchewan River

Subject Access: parades

floats

aerial photography

aerial views street scenes


Repro Restriction: Subject to Canadian Copyright Law


Storage Location: RG 5 photograph storage drawer 2 (hanging photos)

Arrangement:

BR #3 Family photos

Images





Medicine Hat Exhibition and Stampede - Parade Day 4

http://archives.brandonu.ca/en/permalink/descriptions14145

Part Of: Fred McGuinness collection

Creator: Photographer: Howard Heid, Medicine Hat News

Description Level: Item
Series Number: McG 9

Item Number: 1-2015.214

Accession Number: 1-2015
GMD: graphic
Date Range: 1962

Physical Description: 10" x 8" (b/w)

History / Biographical:

The Medicine Hat Exhibition and Stampede Parade Day was held on Thursday, July 19, 1962, at 9:30 a.m. The local newspaper reported that approximately 24,000 people were in attendance to see parade marshall Rod Ashburner leading 175 entries consisting of 90 floats, 75 horses, and 10 bands. There were 19 parade categories eligible for \$12,000 in prize money and included: junior and senior cowboys and cowgirls; fancy and Shetland ponies; sulky class open; comic, commercial, industrial and organizational floats; decorated cars; special ranch class; 4-H Clubs; and a non-competitive class.

The parade route started at Second St. and Allowance Ave., from Second St. to Ash Ave., north on Ash to First St. S.E., from First St. S.E. to Fourth Ave., south to Second St. to South Railway St., south on South Railway St. to Third St., with a finish at McLeod Trail. A route map was published in the Medicine Hat News the day before the parade.

Aerial photographs of the parade were taken by Medicine Hat News photographer Howard Heid (1930-2005) from the private helicopter of John Bourn. Bourn was a pilot from Woodville, Wisconsin, who chartered his four-seater helicopter for sight-seers at exhibitions and stampedes across the county.

(Sources: Pat Currie, "Let 'Er Go!," Medicine Hat News, 19 July 1962,1; Harald Gunderson, "Eye in the Sky' Best Parade View," Medicine Hat News, 19 July 1962,1; "Parade Starts at 9:30 Sharp," 18 July 1962)

Scope and Content:

Photograph shows an aerial view of the Medicine Hat Exhibition and Stampede Parade route with a focus on the First Street SE. A number of gas stations and garages are visible along this route and include Texaco, Shell, Ford, and B/A. The Fraternal Order of Eagles lodge is also visible.

Notes: This photograph appeared on the front page of The Medicine Hat News

(19 July 1962).

Name Access: Medicine Hat

South Saskatchewan River

Subject Access: parades

floats

aerial photography

aerial views street scenes

fraternal organizations

garages


Repro Restriction: Subject to Canadian Copyright Law

Storage Location: RG 5 photograph storage drawer 2 (hanging photos)

Arrangement:

BR #3 Family photos

Images





Medicine Hat Exhibition and Stampede - Parade Day 5

http://archives.brandonu.ca/en/permalink/descriptions14146

Part Of: Fred McGuinness collection

Creator: Photographer: Howard Heid, Medicine Hat News

Description Level: Item
Series Number: McG 9
Item Number: 1-2015.215

Accession Number: 1-2015
GMD: graphic
Date Range: 1962

Physical Description: 10" x 8" (b/w)

History / Biographical:

The Medicine Hat Exhibition and Stampede Parade Day was held on Thursday, July 19, 1962, at 9:30 a.m. The local newspaper reported that approximately 24,000 people were in attendance to see parade marshall Rod Ashburner leading 175 entries consisting of 90 floats, 75 horses, and 10 bands. There were 19 parade categories eligible for \$12,000 in prize money and included: junior and senior cowboys and cowgirls; fancy and Shetland ponies; sulky class open; comic, commercial, industrial and organizational floats; decorated cars; special ranch class; 4-H Clubs; and a non-competitive class.

The parade route started at Second St. and Allowance Ave., from Second St. to Ash Ave., north on Ash to First St. S.E., from First St. S.E. to Fourth Ave., south to Second St. to South Railway St., south on South Railway St. to Third St., with a finish at McLeod Trail. A route map was published in the Medicine Hat News the day before the parade.

Aerial photographs of the parade were taken by Medicine Hat News photographer Howard Heid (1930-2005) from the private helicopter of John Bourn. Bourn was a pilot from Woodville, Wisconsin, who chartered his four-seater helicopter for sight-seers at exhibitions and stampedes across the county.

(Sources: Pat Currie, "Let 'Er Go!," Medicine Hat News, 19 July 1962,1; Harald Gunderson, "'Eye in the Sky' Best Parade View," Medicine Hat News, 19 July 1962,1; "Parade Starts at 9:30 Sharp," 18 July 1962)

Scope and Content:

Photograph shows an aerial view of the Medicine Hat Exhibition and Stampede Parade route with a focus on the First Street SE and Ash Street. A residential area showing homes with extensive backyard gardens can be seen.

Notes: This photograph shows the neighbourhood before rezoning and

commercial development.

Name Access: Medicine Hat

South Saskatchewan River

Subject Access: parades

floats

aerial photography

aerial views street scenes gardens


Repro Restriction: Subject to Canadian Copyright Law

Storage Location: RG 5 photograph storage drawer 2 (hanging photos)

Arrangement:

BR #3 Family photos

Images





Medicine Hat Exhibition and Stampede - Parade Day 6

http://archives.brandonu.ca/en/permalink/descriptions14147

Part Of: Fred McGuinness collection

Creator: Photographer: Howard Heid, Medicine Hat News

Description Level: Item
Series Number: McG 9

Item Number: 1-2015.216

Accession Number: 1-2015
GMD: graphic
Date Range: 1962

Physical Description: 10" x 8" (b/w)

History / Biographical:

The Medicine Hat Exhibition and Stampede Parade Day was held on Thursday, July 19, 1962, at 9:30 a.m. The local newspaper reported that approximately 24,000 people were in attendance to see parade marshall Rod Ashburner leading 175 entries consisting of 90 floats, 75 horses, and 10 bands. There were 19 parade categories eligible for \$12,000 in prize money and included: junior and senior cowboys and cowgirls; fancy and Shetland ponies; sulky class open; comic, commercial, industrial and organizational floats; decorated cars; special ranch class; 4-H Clubs; and a non-competitive class.

The parade route started at Second St. and Allowance Ave., from Second St. to Ash Ave., north on Ash to First St. S.E., from First St. S.E. to Fourth Ave., south to Second St. to South Railway St., south on South Railway St. to Third St., with a finish at McLeod Trail. A route map was published in the Medicine Hat News the day before the parade.

Aerial photographs of the parade were taken by Medicine Hat News photographer Howard Heid (1930-2005) from the private helicopter of John Bourn. Bourn was a pilot from Woodville, Wisconsin, who chartered his four-seater helicopter for sight-seers at exhibitions and stampedes across the county.

(Sources: Pat Currie, "Let 'Er Go!," Medicine Hat News, 19 July 1962,1; Harald Gunderson, "Eye in the Sky' Best Parade View," Medicine Hat News, 19 July 1962,1; "Parade Starts at 9:30 Sharp," 18 July 1962)

Scope and Content:

Photograph shows an aerial view of the Medicine Hat Exhibition and Stampede Parade route with a focus on the First Street SE and and the South Railway Street merge. A number of gas stations and garages are visible along this route and include Texaco, Shell, Ford, and B/A. The Fraternal Order of Eagles lodge is also visible.

Notes: This photograph shows the neighbourhood before rezoning and

commercial development.

Name Access: Medicine Hat

South Saskatchewan River

Subject Access: parades

floats

aerial photography

aerial views street scenes gardens

fraternal organizations

garages

Repro Restriction: Subject to Canadian Copyright Law

Storage Location: RG 5 photograph storage drawer 2 (hanging photos)

Arrangement:

BR #3 Family photos

Images



Medicine Hat Exhibition and Stampede - Parade Day 7

http://archives.brandonu.ca/en/permalink/descriptions14148

Part Of: Fred McGuinness collection

Creator: Photographer: Howard Heid, Medicine Hat News

Description Level: Item
Series Number: McG 9



Item Number: 1-2015.217

Accession Number: 1-2015

GMD: graphic

Date Range: 1962

Physical Description: 10" x 8" (b/w)

History / Biographical:

The Medicine Hat Exhibition and Stampede Parade Day was held on Thursday, July 19, 1962, at 9:30 a.m. The local newspaper reported that approximately 24,000 people were in attendance to see parade marshall Rod Ashburner leading 175 entries consisting of 90 floats, 75 horses, and 10 bands. There were 19 parade categories eligible for \$12,000 in prize money and included: junior and senior cowboys and cowgirls; fancy and Shetland ponies; sulky class open; comic, commercial, industrial and organizational floats; decorated cars; special ranch class; 4-H Clubs; and a non-competitive class.

The parade route started at Second St. and Allowance Ave., from Second St. to Ash Ave., north on Ash to First St. S.E., from First St. S.E. to Fourth Ave., south to Second St. to South Railway St., south on South Railway St. to Third St., with a finish at McLeod Trail. A route map was published in the Medicine Hat News the day before the parade.

Aerial photographs of the parade were taken by Medicine Hat News photographer Howard Heid (1930-2005) from the private helicopter of John Bourn. Bourn was a pilot from Woodville, Wisconsin, who chartered his four-seater helicopter for sight-seers at exhibitions and stampedes across the county.

(Sources: Pat Currie, "Let 'Er Go!," Medicine Hat News, 19 July 1962,1; Harald Gunderson, "Eye in the Sky' Best Parade View," Medicine Hat News, 19 July 1962,1; "Parade Starts at 9:30 Sharp," 18 July 1962)

Scope and Content:

Photograph shows an aerial view of the Medicine Hat Exhibition and Stampede Parade route with a focus on the First Street SE and Sixth Avenue intersection. A number of gas stations and garages are visible along this route and include Texaco, Shell, Ford, and B/A. A number of observers can be seen sitting on rooftops.

Notes: This photograph shows the neighbourhood before rezoning and

commercial development.

Name Access: Medicine Hat

South Saskatchewan River

Subject Access: parades

floats

aerial photography

aerial views street scenes

garages

Repro Restriction: Subject to Canadian Copyright Law

Storage Location: RG 5 photograph storage drawer 2 (hanging photos)

Arrangement:

BR #3 Family photos

Images





Medicine Hat Exhibition and Stampede - Parade Day 8

http://archives.brandonu.ca/en/permalink/descriptions14149

Part Of: Fred McGuinness collection

Creator: Photographer: Howard Heid, Medicine Hat News

Description Level: Item
Series Number: McG 9

Item Number: 1-2015.218
Accession Number: 1-2015
GMD: graphic
Date Range: 1962

9

Physical Description: 10" x 8" (b/w)

History / Biographical:

The Medicine Hat Exhibition and Stampede Parade Day was held on Thursday, July 19, 1962, at 9:30 a.m. The local newspaper reported that approximately 24,000 people were in attendance to see parade marshall Rod Ashburner leading 175 entries consisting of 90 floats, 75 horses, and 10 bands. There were 19 parade categories eligible for \$12,000 in prize money and included: junior and senior cowboys and cowgirls; fancy and Shetland ponies; sulky class open; comic, commercial, industrial and organizational floats; decorated cars; special ranch class; 4-H Clubs; and a non-competitive class.

The parade route started at Second St. and Allowance Ave., from Second St. to Ash Ave., north on Ash to First St. SE., from First St. S.E. to Fourth Ave., south to Second St. to South Railway St., south on South Railway St. to Third St., with a finish at McLeod Trail. A route map was published in the Medicine Hat News the day before the parade.

Aerial photographs of the parade were taken by Medicine Hat News photographer Howard Heid (1930-2005) from the private helicopter of John Bourn. Bourn was a pilot from Woodville, Wisconsin, who chartered his four-seater helicopter for sight-seers at exhibitions and stampedes across the county.

(Sources: Pat Currie, "Let 'Er Go!," Medicine Hat News, 19 July 1962,1; Harald Gunderson, "'Eye in the Sky' Best Parade View," Medicine Hat News, 19 July 1962,1; "Parade Starts at 9:30 Sharp," 18 July 1962)

Scope and Content:

Photograph shows an aerial view of the Medicine Hat Exhibition and Stampede Parade route, with a focus on Second Street SE. Visible store signs include: Gardener's Used Cars, Provincial Treasury Branch, Furvey's Furniture and Appliances, J.J. Moore & Son Furniture, Alberta Credit Jewellers, James Richardson & Sons, Medicine Hat Gas Power Water City Owned Utilities.

Notes: This photograph shows the neighbourhood before rezoning and

commercial development.

Name Access: Medicine Hat

South Saskatchewan River

Subject Access: parades

floats

aerial photography

aerial views street scenes garages

Repro Restriction: Subject to Canadian Copyright Law

Storage Location: RG 5 photograph storage drawer 2 (hanging photos)

Arrangement:

BR #3 Family photos

Images





Medicine Hat Exhibition and Stampede - Parade Day 9

http://archives.brandonu.ca/en/permalink/descriptions14150

Part Of: Fred McGuinness collection

Creator: Photographer: Howard Heid, Medicine Hat News

Description Level: Item
Series Number: McG 9
Item Number: 1-2015.219

Accession Number: 1-2015
GMD: graphic
Date Range: 1962

Physical Description: 10" x 8" (b/w)

History / Biographical:

The Medicine Hat Exhibition and Stampede Parade Day was held on Thursday, July 19, 1962, at 9:30 a.m. The local newspaper reported that approximately 24,000 people were in attendance to see parade marshall Rod Ashburner leading 175 entries consisting of 90 floats, 75 horses, and 10 bands. There were 19 parade categories eligible for \$12,000 in prize money and included: junior and senior cowboys and cowgirls; fancy and Shetland ponies; sulky class open; comic, commercial, industrial and organizational floats; decorated cars; special ranch class; 4-H Clubs; and a non-competitive class.

The parade route started at Second St. and Allowance Ave., from Second St. to Ash Ave., north on Ash to First St. SE., from First St. S.E. to Fourth Ave., south to Second St. to South Railway St., south on South Railway St. to Third St., with a finish at McLeod Trail. A route map was published in the Medicine Hat News the day before the parade.

Aerial photographs of the parade were taken by Medicine Hat News photographer Howard Heid (1930-2005) from the private helicopter of John Bourn. Bourn was a pilot from Woodville, Wisconsin, who chartered his four-seater helicopter for sight-seers at exhibitions and stampedes across the county.

(Sources: Pat Currie, "Let 'Er Go!," Medicine Hat News, 19 July 1962,1; Harald Gunderson, "'Eye in the Sky' Best Parade View," Medicine Hat News, 19 July 1962,1; "Parade Starts at 9:30 Sharp," 18 July 1962)

Scope and Content:

Photograph shows an aerial view of the Medicine Hat Exhibition and Stampede Parade route with a focus on the First Street SE and Ash Street. A residential area showing homes with extensive backyard gardens can be seen.

Notes: This photograph shows the neighbourhood before rezoning and

commercial development.

Name Access: Medicine Hat

South Saskatchewan River

Subject Access: parades

floats

aerial photography

aerial views street scenes gardens

Repro Restriction: Subject to Canadian Copyright Law

Storage Location: RG 5 photograph storage drawer 2 (hanging photos)

Arrangement:

BR #3 Family photos

Images

