BRANDON UNIVERSITY S. J. McKee Archives



Mental Hospital's parade float, 1927, Canada's Diamond anniversary

http://archives.brandonu.ca/en/permalink/descriptions13742

Part Of:	Fred McGuinness collection
Description Level:	ltem
Series Number:	McG 9
Item Number:	20-2009.53
Accession Number:	20-2009
GMD:	graphic
Date Range:	1927
Physical Description:	5.5" x 3.25" (b/w)

Scope and Content:

Photograph shows the Mental Hospital parade float pulled by two clydesdale horses. The parade is in honour of the diamond anniversary of Canada's Confederation. The side of the float is decorated with Canada's coat of arms and the words "Sixty Years." In the centre of the float is a three-tiered birthday cake with a Union Jack affixed to its top. Four women are draped in toga-like gowns and each are holding provincial (small) coat of arms for New Brunswick, British Columbia, Nova Scotia, and Ontario. Two men can be seen wearing top hats and coats.

Notes:	Writing on the back of the photograph reads: Mental Hospital foat in 1927.
Subject Access:	parades
	Transportation
	parade floats
	horses
	Confederation
	anniversaries
	Diamond anniversary
Storage Location:	RG 5 photograph storage drawer 2 (hanging photos)

Images

Ν





T. Eaton Company parade float, 1927, Canada's Diamond anniversary

http://archives.brandonu.ca/en/permalink/descriptions13743

Part Of:	Fred McGuinness collection
Description Level:	ltem
Series Number:	McG 9
Item Number:	20-2009.54
Accession Number:	20-2009
GMD:	graphic
Date Range:	1927
Physical Description:	5.5" x 3.25" (b/w)

Scope and Content:

Photograph shows the Timothy Eaton Company's parade float pulled by two clydesdale horses. The parade is in honour of the diamond anniversary of Canada's Confederation. The side of the float reads: Canada's Power in the Affairs of the World. A large globe is strapped to the back of the float and the provincial coat of arms for Prince Edward Island, British Columbia, Nova Scotia, New Brunswick, Quebec, and the Dominion of Canada line the side. The Canadian Red Ensign is mounted at the front of the float.

Notes:	Writing on the back of the photograph reads: T. Eaton Co. float, 1927, 60th Anniversary of, Confederation.
Name Access:	Timothy Eaton
	Eaton's
Subject Access:	parades
	Transportation
	parade floats
	horses
	Confederation
	anniversaries
	Diamond anniversary
Storage Location:	RG 5 photograph storage drawer 2 (hanging photos)





City of Brandon parade float

http://archives.brandonu.ca/en/permalink/descriptions10118

Part Of:	RG 12 Brandon and Area Photograph Collection	
Description Level:	ltem	
Series Number:	2	
Item Number:	BAPC 2.5	
GMD:	graphic	
Date Range:	October 1980	
Physical Description:	3.5" x 4.5" (color)	
Scope and Content:		
Photograph of the City of Brandon float advertising Brandon's Centennial in 1982.		

Name Access:	City of Brandon
Subject Access:	centennials
	parades
	floats
	public ceremonies
Storage Location:	BAPC photograph drawer

Images





Parade on 8th Street

Part Of:	Fred McGuinness collection
Description Level:	ltem
Series Number:	McG 9
Item Number:	20-2009.6
Accession Number:	20-2009
GMD:	graphic
Date Range:	1906
Physical Description:	8" x 6" (b/w)
Material Details:	on matting
Physical Condition:	Photographs have been glued to a backing board that has warped over time

Scope and Content:

Photograph shows parade floats travelling on 100 block of 8th Street (Brandon). Horse-drawn floats appear to belong to the Amalgamated Society of Carpenters and Joiners, Murdock/Murdoch Brothers (furniture dealers), and F.W. Durst (cement contractor). Businesses visible in the background include the Sylvester Brothers Manufacturing Company and McDiarmid and Clarke lumber and fuel yard. Spectators in the foreground are leaning on a wooden fence likely belonging to the Old City Hall.

Notes:	Writing on the front of the photograph matting reads: 315 July 1906. Two photographs (20-2009.7, 20-2009.6) are glued on the reverse side. Page appears to be from a photo album.
Name Access:	Sylvester Brothers Manufacturing Co.
	8th Street
	McDiarmid & Clarke
	Murdoch Brothers
	Murdock Brothers
	F.W. Durst
Subject Access:	parades
	Transportation
	parade floats
	horses
	downtown
Storage Location:	RG 5 photograph storage drawer 2 (hanging photos)

Images





Queen Victoria's Diamond Jubilee, Winnipeg 1899

Part Of:	Fred McGuinness collection
Description Level:	ltem
Series Number:	McG 9
Item Number:	20-2009.88
Accession Number:	20-2009
GMD:	graphic
Date Range:	1899

Physical Description:8" x 6" (b/w)Material Details:on mattingHistory /siographical:

According to the Manitoba Historical Society, the Volunteer Monument was unveiled at Winnipeg's Old City Hall on September 28, 1886. The monument commemorated the soldiers of 90th Winnipeg Rifles (also known as the "Little Black Devils") who were killed during the 1885 North West Rebellion. In 1968, the monument was moved to the east side of Main Street, between the Centennial Concert Hall and the Manitoba Museum.

Scope and Content:

Photograph shows a parade marching south along Main Street in front of the Volunteer Monument on Winnipeg's Old City Hall grounds (1886-1962). The parade was in honour of Queen Victoria's Diamond Jubilee that was held June 22, 1899. Businesses visible on the west (left) side of Main Street include: the Great Northern Railway Line, Gurney Stove & Range Co., Sherman House, The Arlington Hotel, Hurtley & Co., Central Drug Hall, Inman Optical Co. On the east side of Main Street, the Conferation Life Block is draped with bunting and a large ensign flag is flying from its tower. Specators line the streets and can be seen on roof tops and leaning from windows.

Notes:	The front of the photograph reads: Jublee [sic.] Procession June 22/99 Winnipeg
Name Access:	Queen Victoria Diamond Jubilee
	The Volunteer Monument
	Main Street (Winnipeg)
	Great Northern Railway
	Gurney Stove & Range Company
	Sherman House
	Arlington Hotel
	Hurtley & Company
	Central Drug Hall
	Inman Optical Company
	Confederation Life Block
Subject Access:	anniversaries
	parades
	monuments
	Diamond anniversary
Storage Location:	RG 5 photograph storage drawer 2 (hanging photos)





CFB Shilo parade float

http://archives.brandonu.ca/en/permalink/descriptions10121

Part Of:	RG 12 Brandon and Area Photograph Collection
Description Level:	ltem
Series Number:	2
Item Number:	BAPC 2.8
GMD:	graphic
Date Range:	October 1980
Physical Description:	3.5" x 4.5" (color)
Scope and Content:	

Photograph of the Canadian Forces Base Shilo float during a Brandon parade.

Name Access:	CFB Shilo
Subject Access:	parades
	floats
	public ceremonies
Storage Location:	BAPC photograph drawer





City of Brandon "See you in '82" float

http://archives.brandonu.ca/en/permalink/descriptions14318

Part Of:	Brandon and Area Photograph Collection
Description Level:	ltem
Series Number:	2
Item Number:	BAPC 2.44
GMD:	graphic
Date Range:	c. 1980
Physical Description:	5" x 8" (b/w)
Soona and Contant:	

Scope and Content:

Item is a photograph of the City of Brandon's "See you in '82" float advertising Brandon's upcoming Centennial in 1982. The float is a steamboat and features a number of posters.

Name Access:	City of Brandon
Subject Access:	parades
	floats
	centennials
	celebrations
Storage Location:	BAPC photograph drawer





Neelin High School parade float

http://archives.brandonu.ca/en/permalink/descriptions10119

Part Of:	RG 12 Brandon and Area Photograph Collection	
Description Level:	ltem	
Series Number:	2	
Item Number:	BAPC 2.6	
GMD:	graphic	
Date Range:	October 1980	
Physical Description:	3.5" x 4.5" (color)	
Scope and Content:		
Photograph of the Neelin High School float during a parade.		
Name Access:	Neelin High School	
Subject Access:	parades	
	floats	
	public ceremonies	

Storage Location:

BAPC photograph drawer





BUSU homecoming parade float

http://archives.brandonu.ca/en/permalink/descriptions10124

Part Of:	RG 12 Brandon and Area Photograph Collection
Description Level:	ltem
Series Number:	2
Item Number:	BAPC 2.11
GMD:	graphic
Date Range:	1979
Physical Description:	5" x 7" (b/w)

Scope and Content:

Photograph of the Brandon University Students' Union (BUSU) float in Brandon University's homecoming parade.

Name Access:	Shinerama
	BUSU
	Bank of Montreal
	Rosser Avenue
	Crocus Credit Union
	Yukon Block
Subject Access:	parades
	floats
	public ceremonies
	homecoming
	university activities
Storage Location:	BAPC photograph drawer





Neelin High School homecoming parade float

http://archives.brandonu.ca/en/permalink/descriptions10122

Part Of:	RG 12 Brandon and Area Photograph Collection
Description Level:	ltem
Series Number:	2
Item Number:	BAPC 2.9
GMD:	graphic
Date Range:	1980
Physical Description:	5" x 7" (b/w)

Scope and Content:

Photograph of the Neelin High School float travelling east on Rosser Avenue during Brandon University's Homecoming parade. The float won "best entry from the Westman community." Individuals on the float include: Rick Piche, Lynn Nicol, Susan Anderson, Karen Ashby, Jill Stewart, Jill Habing, Susan Medd, Felicity Adams and Wendy Muirhead.

Notes:	Names and float information provided by Susan Medd.
Name Access:	Neelin High School
Subject Access:	parades
	floats
	public ceremonies
	homecoming
Storage Location:	BAPC photograph drawer





Brandon University Alumni Association parade march

http://archives.brandonu.ca/en/permalink/descriptions10123

Part Of:	RG 12 Brandon and Area Photograph Collection
Description Level:	ltem
Series Number:	2
Item Number:	BAPC 2.10
GMD:	graphic
Date Range:	1980
Physical Description:	5" x 7" (b/w)

Scope and Content:

Photograph shows Robert (Bob) Ford dressed as the Pied Piper playing a soprano saxophone surrounded by children in costume, some carrying Brandon University Alumni pennants. Photo was taken during the Brandon University Homecoming Parade held in downtown Brandon.

Name Access:	Brandon University Alumni Association
	Bob Ford
	Narvey's
	The Ski Shop
	Dirty Don's Denim
	Don Gardener's
	Robert Ford
Subject Access:	parades
	floats
	public ceremonies
	homecoming
	university activities
Storage Location:	BAPC photograph drawer





Lowes Bros. Parade Float

http://archives.brandonu.ca/en/permalink/descriptions9084

Part Of:	RG 11 Lawrence Stuckey fonds
Description Level:	ltem
Series Number:	3.1
Item Number:	1-2002.3.1AD5
Accession Number:	1-2002
GMD:	graphic
Date Range:	[19-?]
Physical Description:	3 1/2" x 5"
Material Details:	Negative
Custodial History:	

For custodial history see the collection level description of the Lawrence Stuckey collection. Scope and Content:

Lowes Bros. Clothing parade float

Notes:	[Courtesy of] H.F. Lowes RR1 Brandon.
Name Access:	Lowes Bros. Parade Float
Subject Access:	public ceremonies
	parades
	Brandon business & professional people & activities
Repro Restriction:	The McKee Archives is the copyright holder for the Stuckey materials.
Storage Location:	Lawrence Stuckey collection





McDiarmid & Clarke Parade Float

http://archives.brandonu.ca/en/permalink/descriptions9085

Part Of:	RG 11 Lawrence Stuckey fonds
Description Level:	ltem
Series Number:	3.1
Item Number:	1-2002.3.1AD6(1)
Accession Number:	1-2002
GMD:	graphic
Date Range:	[19-?]
Physical Description:	3 1/2" x 5"
Material Details:	Negative
Custodial History:	

For custodial history see the collection level description of the Lawrence Stuckey collection.

Scope and Content:

McDiarmid & Clarke parade float

Notes:	[Mr. Stuckey put a negative and a print in the same envelope. We have separated them and numbered the negative AD6(1) and the print AD6(1a).]
Name Access:	McDiarmid & Clarke Parade Float
Subject Access:	public ceremonies
	parades
	Brandon business & professional people & activities
Repro Restriction:	The McKee Archives is the copyright holder for the Stuckey materials.
Storage Location:	Lawrence Stuckey collection





McDiarmid & Clarke Parade Float

http://archives.brandonu.ca/en/permalink/descriptions9086

Part Of:	RG 11 Lawrence Stuckey fonds
Description Level:	ltem
Series Number:	3.1
Item Number:	1-2002.3.1AD6(1a)
Accession Number:	1-2002
GMD:	graphic
Date Range:	[19-?]
Physical Description:	3 1/4" x 4 1/2"
Physical Description: Material Details:	3 1/4" x 4 1/2" Photograph

For custodial history see the collection level description of the Lawrence Stuckey collection.

Scope and Content:

McDiarmid & Clarke parade float

Notes:	[Mr. Stuckey put a negative and a print in the same envelope. We have separated them and numbered the negative AD6(1) and the print AD6(1a).]
Name Access:	McDiarmid & Clarke Parade Float
Subject Access:	public ceremonies
	parades
	Brandon business & professional people & activities
Repro Restriction:	The McKee Archives is the copyright holder for the Stuckey materials.
Storage Location:	Lawrence Stuckey collection

Images





Medicine Hat Exhibition and Stampede - Parade Day 2

Part Of:	Fred McGuinness collection
Creator:	Photographer: Howard Heid, Medicine Hat News
Description Level:	ltem
Series Number:	McG 9
Item Number:	1-2015.212

Accession Number:	1-2015
GMD:	graphic
Date Range:	1962
Physical Description:	10" x 8" (b/w)
History /	

Biographical:

The Medicine Hat Exhibition and Stampede Parade Day was held on Thursday, July 19, 1962, at 9:30 a.m. The local newspaper reported that approximately 24,000 people were in attendance to see parade marshall Rod Ashburner leading 175 entries consisting of 90 floats, 75 horses, and 10 bands. There were 19 parade categories eligible for \$12,000 in prize money and included: junior and senior cowboys and cowgirls; fancy and Shetland ponies; sulky class open; comic, commercial, industrial and organizational floats; decorated cars; special ranch class; 4-H Clubs; and a non-competitive class.

The parade route started at Second St. and Allowance Ave., from Second St. to Ash Ave., north on Ash to First St. SE., from First St. S.E. to Fourth Ave., south to Second St. to South Railway St., south on South Railway St. to Third St., with a finish at McLeod Trail. A route map was published in the Medicine Hat News the day before the parade.


Aerial photographs of the parade were taken by Medicine Hat News photographer Howard Heid (1930-2005) from the private helicopter of John Bourn. Bourn was a pilot from Woodville, Wisconsin, who chartered his four-seater helicopter for sight-seers at exhibitions and stampedes across the county.

(Sources: Pat Currie, "Let 'Er Go!," Medicine Hat News, 19 July 1962,1; Harald Gunderson, "'Eye in the Sky' Best Parade View," Medicine Hat News, 19 July 1962,1; "Parade Starts at 9:30 Sharp," 18 July 1962)

Scope and Content:

Photograph shows an aerial view of the Medicine Hat Exhibition and Stampede Parade route, with a focus on Second Street SE. Visible store signs include: China Wonderland, Grey Cup Cafe, Lane Bros. & Gibson Ltd., Joy's, Marshall's, Monarch, Gardener's Used Cars, Provincial Treasury Branch, Furvey's Furniture and Appliances, J.J. Moore & Son, Club Cafe, Black Hardware Ltd., Regency Billards, and Sair's Shoe Hospital.

Name Access:	Medicine Hat
	South Saskatchewan River
Subject Access:	parades
	floats
	aerial photography
	aerial views
	street scenes
Repro Restriction:	Subject to Canadian Copyright Law
Storage Location:	RG 5 photograph storage drawer 2 (hanging photos)
Arrangement:	
BR #3 Family photo	DS





Medicine Hat Exhibition and Stampede - Parade Day 3

http://archives.brandonu.ca/en/permalink/descriptions14144

Part Of:	Fred McGuinness collection
Creator:	Photographer: Howard Heid, Medicine Hat News
Description Level:	ltem
Series Number:	McG 9
Item Number:	1-2015.213
Accession Number:	1-2015
GMD:	graphic
Date Range:	1962
Physical Description:	10" x 8" (b/w)
History /	

Biographical:

The Medicine Hat Exhibition and Stampede Parade Day was held on Thursday, July 19, 1962, at 9:30 a.m. The local newspaper reported that approximately 24,000 people were in attendance to see parade marshall Rod Ashburner leading 175 entries consisting of 90 floats, 75 horses, and 10 bands. There were 19 parade categories eligible for \$12,000 in prize money and included: junior and senior cowboys and cowgirls; fancy and Shetland ponies; sulky class open; comic, commercial, industrial and organizational floats; decorated cars; special ranch class; 4-H Clubs; and a non-competitive class.

The parade route started at Second St. and Allowance Ave., from Second St. to Ash Ave., north on Ash to First St. SE., from First St. S.E. to Fourth Ave., south to Second St. to South Railway St., south on South Railway St. to Third St., with a finish at McLeod Trail. A route map was published in the Medicine Hat News the day before the parade.

Aerial photographs of the parade were taken by Medicine Hat News photographer Howard Heid (1930-2005) from the private helicopter of John Bourn. Bourn was a pilot from Woodville, Wisconsin, who chartered his four-seater helicopter for sight-seers at exhibitions and stampedes across the county.

(Sources: Pat Currie, "Let 'Er Go!," Medicine Hat News, 19 July 1962,1; Harald Gunderson, "'Eye in the Sky' Best Parade View," Medicine Hat News, 19 July 1962,1; "Parade Starts at 9:30 Sharp," 18 July 1962) Scope and Content:


Photograph shows an aerial view of the Medicine Hat Exhibition and Stampede Parade route, with a focus on the First Street SE and North Railway Street merge.

Notes:	This photograph appeared on the front page of The Medicine Hat News
	(19 July 1962).
Name Access:	Medicine Hat

	South Saskatchewan River
Subject Access:	parades
	floats
	aerial photography
	aerial views
	street scenes
Repro Restriction:	Subject to Canadian Copyright Law
Storage Location:	RG 5 photograph storage drawer 2 (hanging photos)
Arrangement:	

BR #3 Family photos

Images





Medicine Hat Exhibition and Stampede - Parade Day 1

Part Of:	Fred McGuinness collection
Creator:	Photographer: Howard Heid, Medicine Hat News
Description Level:	ltem
Series Number:	McG 9
Item Number:	1-2015.211
Accession Number:	1-2015
GMD:	graphic
Date Range:	1962
Physical Description:	10" x 8" (b/w)

History /

Biographical:

The Medicine Hat Exhibition and Stampede Parade Day was held on Thursday, July 19, 1962, at 9:30 a.m. The local newspaper reported that approximately 24,000 people were in attendance to see parade marshall Rod Ashburner leading 175 entries consisting of 90 floats, 75 horses, and 10 bands. There were 19 parade categories eligible for \$12,000 in prize money and included: junior and senior cowboys and cowgirls; fancy and Shetland ponies; sulky class open; comic, commercial, industrial and organizational floats; decorated cars; special ranch class; 4-H Clubs; and a non-competitive class.

The parade route started at Second St. and Allowance Ave., from Second St. to Ash Ave., north on Ash to First St. SE., from First St. S.E. to Fourth Ave., south to Second St. to South Railway St., south on South Railway St. to Third St., with a finish at McLeod Trail. A route map was published in the Medicine Hat News the day before the parade.

Aerial photographs of the parade were taken by Medicine Hat News photographer Howard Heid (1930-2005) from the private helicopter of John Bourn. Bourn was a pilot from Woodville, Wisconsin, who chartered his four-seater helicopter for sight-seers at exhibitions and stampedes across the county.

(Sources: Pat Currie, "Let 'Er Go!," Medicine Hat News, 19 July 1962,1; Harald Gunderson, "'Eye in the Sky' Best Parade View," Medicine Hat News, 19 July 1962,1; "Parade Starts at 9:30 Sharp," 18 July 1962)

Scope and Content:

Photograph shows an aerial view of the Medicine Hat Exhibition and Stampede Parade route, with a focus on Second Street SE. A residential area showing homes with extensive backyard gardens can be seen. The South Saskatchewan River can be see on the right of the photograph.

Notes:	This photograph shows the neighbourhood before rezoning and commercial development.
Name Access:	Medicine Hat
	South Saskatchewan River
Subject Access:	parades
	floats
	aerial photography
	aerial views
	street scenes
	gardens
Repro Restriction:	Subject to Canadian Copyright Law
Storage Location:	RG 5 photograph storage drawer 2 (hanging photos)
Arrangement:	
BR #3 Family photo	DS





Medicine Hat Exhibition and Stampede - Parade Day 5

http://archives.brandonu.ca/en/permalink/descriptions14146

Part Of:	Fred McGuinness collection
Creator:	Photographer: Howard Heid, Medicine Hat News
Description Level:	ltem
Series Number:	McG 9
Item Number:	1-2015.215
Accession Number:	1-2015
GMD:	graphic
Date Range:	1962
Physical Description:	10" x 8" (b/w)
History/	

History /

Biographical:

The Medicine Hat Exhibition and Stampede Parade Day was held on Thursday, July 19, 1962, at 9:30 a.m. The local newspaper reported that approximately 24,000 people were in attendance to see parade marshall Rod Ashburner leading 175 entries consisting of 90 floats, 75 horses, and 10 bands. There were 19 parade categories eligible for \$12,000 in prize money and included: junior and senior cowboys and cowgirls; fancy and Shetland ponies; sulky class open; comic, commercial, industrial and organizational floats; decorated cars; special ranch class; 4-H Clubs; and a non-competitive class.

The parade route started at Second St. and Allowance Ave., from Second St. to Ash Ave., north on Ash to First St. SE., from First St. S.E. to Fourth Ave., south to Second St. to South Railway St., south on South Railway St. to Third St., with a finish at McLeod Trail. A route map was published in the Medicine Hat News the day before the parade.

Aerial photographs of the parade were taken by Medicine Hat News photographer Howard Heid (1930-2005) from the private helicopter of John Bourn. Bourn was a pilot from Woodville, Wisconsin, who chartered his four-seater helicopter for sight-seers at exhibitions and stampedes across the county.

(Sources: Pat Currie, "Let 'Er Go!," Medicine Hat News, 19 July 1962,1; Harald Gunderson, "'Eye in the Sky' Best Parade View," Medicine Hat News, 19 July 1962,1; "Parade Starts at 9:30 Sharp," 18 July 1962)

Scope and Content:

Photograph shows an aerial view of the Medicine Hat Exhibition and Stampede Parade route with a focus on the First Street SE and Ash Street. A residential area showing homes with extensive backyard gardens can be seen.

Notes:	This photograph shows the neighbourhood before rezoning and commercial development.
Name Access:	Medicine Hat
	South Saskatchewan River
Subject Access:	parades
	floats
	aerial photography
	aerial views
	street scenes
	gardens

Repro Restriction:

Subject to Canadian Copyright Law


RG 5 photograph storage drawer 2 (hanging photos)

Storage Location:

Arrangement:

BR #3 Family photos

Images





Medicine Hat Exhibition and Stampede - Parade Day 7

Part Of:	Fred McGuinness collection
Creator:	Photographer: Howard Heid, Medicine Hat News
Description Level:	ltem
Series Number:	McG 9
Item Number:	1-2015.217
Accession Number:	1-2015
GMD:	graphic
Date Range:	1962
Physical Description:	10" x 8" (b/w)

History /

Biographical:

The Medicine Hat Exhibition and Stampede Parade Day was held on Thursday, July 19, 1962, at 9:30 a.m. The local newspaper reported that approximately 24,000 people were in attendance to see parade marshall Rod Ashburner leading 175 entries consisting of 90 floats, 75 horses, and 10 bands. There were 19 parade categories eligible for \$12,000 in prize money and included: junior and senior cowboys and cowgirls; fancy and Shetland ponies; sulky class open; comic, commercial, industrial and organizational floats; decorated cars; special ranch class; 4-H Clubs; and a non-competitive class.

The parade route started at Second St. and Allowance Ave., from Second St. to Ash Ave., north on Ash to First St. SE., from First St. S.E. to Fourth Ave., south to Second St. to South Railway St., south on South Railway St. to Third St., with a finish at McLeod Trail. A route map was published in the Medicine Hat News the day before the parade.

Aerial photographs of the parade were taken by Medicine Hat News photographer Howard Heid (1930-2005) from the private helicopter of John Bourn. Bourn was a pilot from Woodville, Wisconsin, who chartered his four-seater helicopter for sight-seers at exhibitions and stampedes across the county.

(Sources: Pat Currie, "Let 'Er Go!," Medicine Hat News, 19 July 1962,1; Harald Gunderson, "'Eye in the Sky' Best Parade View," Medicine Hat News, 19 July 1962,1; "Parade Starts at 9:30 Sharp," 18 July 1962)

Scope and Content:

Photograph shows an aerial view of the Medicine Hat Exhibition and Stampede Parade route with a focus on the First Street SE and Sixth Avenue intersection. A number of gas stations and garages are visible along this route and include Texaco, Shell, Ford, and B/A. A number of observers can be seen sitting on rooftops.

Notes:	This photograph shows the neighbourhood before rezoning and commercial development.	
Name Access:	Medicine Hat	
	South Saskatchewan River	
Subject Access:	parades	
	floats	
	aerial photography	
	aerial views	
	street scenes	
	garages	
Repro Restriction:	Subject to Canadian Copyright Law	
Storage Location:	RG 5 photograph storage drawer 2 (hanging photos)	
Arrangement:		
BR #3 Family photos		





Medicine Hat Exhibition and Stampede - Parade Day 8

http://archives.brandonu.ca/en/permalink/descriptions14149

Part Of:	Fred McGuinness collection
Creator:	Photographer: Howard Heid, Medicine Hat News
Description Level:	ltem
Series Number:	McG 9
Item Number:	1-2015.218
Accession Number:	1-2015
GMD:	graphic
Date Range:	1962
Physical Description:	10" x 8" (b/w)
History /	

Biographical:

The Medicine Hat Exhibition and Stampede Parade Day was held on Thursday, July 19, 1962, at 9:30 a.m. The local newspaper reported that approximately 24,000 people were in attendance to see parade marshall Rod Ashburner leading 175 entries consisting of 90 floats, 75 horses, and 10 bands. There were 19 parade categories eligible for \$12,000 in prize money and included: junior and senior cowboys and cowgirls; fancy and Shetland ponies; sulky class open; comic, commercial, industrial and organizational floats; decorated cars; special ranch class; 4-H Clubs; and a non-competitive class.

The parade route started at Second St. and Allowance Ave., from Second St. to Ash Ave., north on Ash to First St. SE., from First St. S.E. to Fourth Ave., south to Second St. to South Railway St., south on South Railway St. to Third St., with a finish at McLeod Trail. A route map was published in the Medicine Hat News the day before the parade.

Aerial photographs of the parade were taken by Medicine Hat News photographer Howard Heid (1930-2005) from the private helicopter of John Bourn. Bourn was a pilot from Woodville, Wisconsin, who chartered his four-seater helicopter for sight-seers at exhibitions and stampedes across the county.

(Sources: Pat Currie, "Let 'Er Go!," Medicine Hat News, 19 July 1962,1; Harald Gunderson, "'Eye in the Sky' Best Parade View," Medicine Hat News, 19 July 1962,1; "Parade Starts at 9:30 Sharp," 18 July 1962)

Scope and Content:

Photograph shows an aerial view of the Medicine Hat Exhibition and Stampede Parade route, with a focus on Second Street SE. Visible store signs include: Gardener's Used Cars, Provincial Treasury Branch, Furvey's Furniture and Appliances, J.J. Moore & Son Furniture, Alberta Credit Jewellers, James Richardson & Sons, Medicine Hat Gas Power Water City Owned Utilities.

Notes:	This photograph shows the neighbourhood before rezoning and commercial development.
Name Access:	Medicine Hat
	South Saskatchewan River
Subject Access:	parades
	floats
	aerial photography
	aerial views
	street scenes
	garages
Repro Restriction:	Subject to Canadian Copyright Law
Storage Location:	RG 5 photograph storage drawer 2 (hanging photos)
Arrangement:	

BR #3 Family photos

