

S. J. McKee Archives



St. Agnes Anglican (1902) Church and manse, Carberry, Manitoba.

http://archives.brandonu.ca/en/permalink/descriptions10629

Part Of: RG 11 Lawrence Stuckey fonds

Creator: L.A. Stuckey

Description Level: Item
Series Number: 3.3

Item Number: 1-2002.3.3.CPR[97a]

Accession Number: 1-2002 GMD: graphic

Date Range: December 12, 1978

Physical Description: 2.5"x2.5"

Material Details: Negative

Custodial History:

For custodial history see the collection level description of the Lawrence Stuckey collection.

Scope and Content:

Image of St. Agnes Anglican (1902) Church and manse, Carberry, Manitoba. Image was taken along the CPR Carberry Subdivision track.

Notes: [Mr. Stuckey put four negatives in the same envelope. We have

separated them and numbered them (97a) to (97d)].

Name Access: Carberry, Manitoba

St. Agnes Anglican Church

Subject Access: Church buildings

churches houses

Repro Restriction: The McKee Archives is the copyright holder of the Stuckey materials.

Storage Location: Lawrence Stuckey collection

Images





St. Agnes Anglican (1902) Church and manse, Carberry, Manitoba.

http://archives.brandonu.ca/en/permalink/descriptions10626

Part Of: RG 11 Lawrence Stuckey fonds

Creator: L.A. Stuckey

Description Level: Item
Series Number: 3.3

Item Number: 1-2002.3.3.CPR[97b]

Accession Number: 1-2002 GMD: graphic

Date Range: December 12, 1978

Physical Description: 2.5"x2.5"

Material Details: Negative

Custodial History:

For custodial history see the collection level description of the Lawrence Stuckey collection.

Scope and Content:

Image of St. Agnes Anglican (1902) Church and manse, Carberry, Manitoba. Image was taken along the CPR Carberry Subdivision track.

Notes: [Mr. Stuckey put four negatives in the same envelope. We have

separated them and numbered them (97a) to (97d)].

Name Access: Carberry, Manitoba

St. Agnes Anglican Church


Subject Access: Church buildings

churches

Repro Restriction: The McKee Archives is the copyright holder of the Stuckey materials.

Storage Location: Lawrence Stuckey collection

Images





St. Agnes Anglican (1902) Church and manse, Carberry, Manitoba.

http://archives.brandonu.ca/en/permalink/descriptions10630

Part Of: RG 11 Lawrence Stuckey fonds

Creator: L.A. Stuckey

Description Level: Item
Series Number: 3.3

Item Number: 1-2002.3.3.CPR[97c]

Accession Number: 1-2002 GMD: graphic

Date Range: December 12, 1978

Physical Description: 2.5"x2.25"

Material Details: Negative

Custodial History:

For custodial history see the collection level description of the Lawrence Stuckey collection.

Scope and Content:

Image of St. Agnes Anglican (1902) Church and manse, Carberry, Manitoba. Image was taken along the CPR Carberry Subdivision track.

Notes: [Mr. Stuckey put four negatives in the same envelope. We have

separated them and numbered them (97a) to (97d)].

Name Access: Carberry, Manitoba

St. Agnes Anglican Church

Subject Access: Church buildings

churches

Repro Restriction: The McKee Archives is the copyright holder of the Stuckey materials.

Storage Location: Lawrence Stuckey collection

Images



St. Mary's Anglican Church and manse

http://archives.brandonu.ca/en/permalink/descriptions10369



Part Of: RG 11 Lawrence Stuckey fonds

Creator: L.A. Stuckey

Description Level: Item
Series Number: 3.3

Item Number: 1-2002.3.3.CPR[41a]

Accession Number: 1-2002 GMD: graphic

Date Range: January 8, 1979

Physical Description: 2" x 2" (b/w)

Material Details: Negative

History / Biographical:

Stuckey's notes: built in 1892 of field stone. Typist's note: There is a common misconception that this house was the Anglican manse. Although it was built around the same time, it was never owned by the church and was always a private residence. Natalie Griffith.

Custodial History:

For custodial history see the collection level description of the Lawrence Stuckey collection.

Scope and Content:

Image of St. Mary's Anglican church and manse, taken along the CPR Broadview substation rail lines.

Name Access: St. Mary's Anglican Church

CPR Broadview substation

Subject Access: railways

Church buildings/Churches


Repro Restriction: The McKee Archives is the copyright holder of the Stuckey materials.

Storage Location: Lawrence Stuckey collection

Arrangement:

[Mr. Stuckey put two negatives in same envelope. We have separated them and numbered them (41a) and (41b).]

Images





St. Mary's Anglican Church and manse

http://archives.brandonu.ca/en/permalink/descriptions10370

Part Of: RG 11 Lawrence Stuckey fonds

Creator: L.A. Stuckey

Description Level: Item
Series Number: 3.3

Item Number: 1-2002.3.3.CPR[41b]

Accession Number: 1-2002
GMD: graphic

Date Range: January 8, 1979

Physical Description: 2" x 2" (b/w)

Material Details: Negative

History / Biographical:

Stuckey's notes: built in 1892 of field stone. Typist's note: There is a common misconception that this house was the Anglican manse. Although it was built around the same time, it was never owned by the church and was always a private residence. Natalie Griffith.

Custodial History:

For custodial history see the collection level description of the Lawrence Stuckey collection.

Scope and Content:

Image of St. Mary's Anglican church and manse, taken along the CPR Broadview substation rail lines.

Name Access: St. Mary's Anglican Church

CPR Broadview substation

Subject Access: railways

Church buildings/Churches

Repro Restriction: The McKee Archives is the copyright holder of the Stuckey materials.

Storage Location: Lawrence Stuckey collection

Arrangement:

[Mr. Stuckey put two negatives in same envelope. We have separated them and numbered them (41a) and (41b).]

Images





St. Mary's Anglican church and manse - Virden, Manitoba

http://archives.brandonu.ca/en/permalink/descriptions8689

Part Of: RG 11 Lawrence Stuckey fonds

Creator: Lawrence Stuckey

Description Level: Item
Series Number: 3.9

Item Number: 1-2002.3.9.69

Accession Number: 1-2002
GMD: graphic

Date Range: January 8, 1979

Physical Description: 8" x 10" (b/w)

History / Biographical:

The Anglican Church first became active in Virden in 1882. At that time services were held in the home of one of the parishioners. In August of 1885, the Canadian North West Land Company gave the Anglican community a parcel of land at the corner of Ninth Avenue and Queen Street. In December of 1885, a wood frame Church was constructed on the property. The parish of St. Mary the Virgin was officially created on April 20, 1886

The original church remained on the site until 1891, at which time it was sold and removed. The present church was then constructed on the site using field stones from the Assiniboine River valley. The stones were hauled to the site, split and put in position. Construction began in 1892, with the corner stone being laid by Mrs. Nina Gertrude Watts, wife of the rector. A tin box containing newspapers, building plans and other items was also placed in the foundation at that time.

It is believed that the building's architect, Walter Chesterson of Winnipeg, designed St. Mary's from a small church located on the Isle of Wight.. The resulting structure is a basilica styled Church with a large stone tower at the south east corner, numerous stained glass windows and beautiful woodwork throughout.

It took some years to completely pay off the debt incurred in building, but the congregation persisted and as a result, the church was consecrated in 1905 by the Archbishop of Rupert's Land, the Right Reverend Samuel Prichard Matheson.

Since then, there have been additions built onto the original building, but during each expansion, great care was taken to preserve the look and feel of the original building. Included in these expansions were a fieldstone fence, the addition of a clostier and a entension of the roof to protect the sidewalk. The last major work done was upgrading the foundation under the tower. This was finished in the late 1970's.

The church is located at 633 9th Avenue South.

Scope and Content:

Photograph shows the church and manse.

Notes: Corresponds with negative RA - CPR Broadview Sub [41a]. There is a

common misconception that this house was the Anglican manse. Although it was built around the same time, it was never owned by the church and was always a private residence. (Source: Natalie Griffith, Virden resident). History/Bio information taken from the St. Mary's Anglican Church history page on the Community of Virden website,

available at:

http://virden.cimnet.ca/cim/187C2_3T178T4T628T5T1176.dhtm (August

7, 2008).

Repro Restriction: The McKee Archives is the copyright holder for the Stuckey materials.

Storage Location: RG 5 photograph storage drawer

Related Material: RA - CPR Broadview Sub [41a] to [41b].

Images





St. John's Anglican Church, Rounthwaite, Manitoba

http://archives.brandonu.ca/en/permalink/descriptions10533

Part Of: RG 11 Lawrence Stuckey fonds

Creator: L.A. Stuckey

Description Level: Item
Series Number: 3.3

Item Number: 1-2002.3.3.CNR[191a]

Accession Number: 1-2002
GMD: graphic

Date Range: October 22, 1978

Physical Description: 2.25" x 2.25" (b/w)

Material Details: Negative

History / Biographical:

Stuckey's notes: Interior and exterior.

Custodial History:

For custodial history see the collection level description of the Lawrence Stuckey collection.

Scope and Content:

Image of St. John's Anglican Church, Rounthwaite, Manitoba, taken along the CNR line, Wawanesa substation.

Name Access: CNR

Rounthwaite, Manitoba

Subject Access: railways

Church buildings/Churches

Repro Restriction: The McKee Archives is the copyright holder of the Stuckey materials.

Storage Location: Lawrence Stuckey collection

Arrangement:

[Mr. Stuckey put three negatives in same envelope. We have separated them and numbered them (191a) to (191c)].

Images





St. John's Anglican Church, Rounthwaite, Manitoba

http://archives.brandonu.ca/en/permalink/descriptions10534

Part Of: RG 11 Lawrence Stuckey fonds

Creator: L.A. Stuckey

Description Level: Item
Series Number: 3.3

Item Number: 1-2002.3.3.CNR[191b]

Accession Number: 1-2002
GMD: graphic

Date Range: October 22, 1978

Physical Description: 2.25" x 2.25" (b/w)

Material Details: Negative

History / Biographical:

Stuckey's notes: Interior and exterior.

Custodial History:

For custodial history see the collection level description of the Lawrence Stuckey collection.

Scope and Content:

Image of St. John's Anglican Church, Rounthwaite, Manitoba, taken along the CNR line, Wawanesa substation.

Name Access: CNR

Rounthwaite, Manitoba

Subject Access: railways

Church buildings/Churches

Repro Restriction: The McKee Archives is the copyright holder of the Stuckey materials.

Storage Location: Lawrence Stuckey collection

Arrangement:

[Mr. Stuckey put three negatives in same envelope. We have separated them and numbered them (191a) to (191c)].

Images





St. John's Anglican Church, Rounthwaite, Manitoba

http://archives.brandonu.ca/en/permalink/descriptions10535

Part Of: RG 11 Lawrence Stuckey fonds

Creator: L.A. Stuckey

Description Level: Item
Series Number: 3.3

Item Number: 1-2002.3.3.CNR[191c]

Accession Number: 1-2002
GMD: graphic

Date Range: October 22, 1978

Physical Description: 2.25" x 2.25" (b/w)

Material Details: Negative

History / Biographical:

Stuckey's notes: Interior and exterior.

Custodial History:

For custodial history see the collection level description of the Lawrence Stuckey collection.

Scope and Content:

Image of St. John's Anglican Church, Rounthwaite, Manitoba, taken along the CNR line, Wawanesa substation.

Name Access: CNR

Rounthwaite, Manitoba

Subject Access: railways

Church buildings/Churches

Repro Restriction: The McKee Archives is the copyright holder of the Stuckey materials.

Storage Location: Lawrence Stuckey collection

Arrangement:

[Mr. Stuckey put three negatives in same envelope. We have separated them and numbered them (191a) to (191c)].

Images





Methodist (United) Church (1903), Carberry, Manitoba.

http://archives.brandonu.ca/en/permalink/descriptions10597

Part Of: RG 11 Lawrence Stuckey fonds

Creator: L.A. Stuckey

Description Level: Item
Series Number: 3.3

Item Number: 1-2002.3.3.CPR[92]

Accession Number: 1-2002 GMD: graphic

Date Range: December 12, 1978

Physical Description: 2.5 x 2.5" (b/w)

Material Details: Negative

Custodial History:

For custodial history see the collection level description of the Lawrence Stuckey collection.

Scope and Content:

Image of the Methodist (United) Church (1903), Carberry, Manitoba. Image was taken along the CPR Carberry Subdivision track.

Name Access: Carberry, Manitoba

Methodist Church

Subject Access: Church buildings

Repro Restriction: The McKee Archives is the copyright holder of the Stuckey materials.

Storage Location: Lawrence Stuckey collection

Images





Church of St. Albans - Blenheim (Anglican), south of Birtle, Manitoba

http://archives.brandonu.ca/en/permalink/descriptions10695

Part Of: RG 11 Lawrence Stuckey fonds

Creator: L.A. Stuckey

Description Level: Item
Series Number: 3.3

Item Number: 1-2002.3.3.BNW[265a]

Accession Number: 1-2002 GMD: graphic

Date Range: July 21, 1963

Physical Description: 2.25" x 2.25" (b/w)

Material Details: Negative

History / Biographical:

Stuckey's notes: Community of Thoona, Manitoba. Officially opened December 27, 1903 by Rt. Rev. S.P. Matheson, Bishop of Rupert's Land. Last annual meeting of congregation committee December, 1953. Officially closed November 1, 1964 by Rt. Rev. Ivor A. Norris, Bishop of Brandon, after special service in Birtle - St. George's Church. Exterior and interior.

Custodial History:

For custodial history see the collection level description of the Lawrence Stuckey collection. Scope and Content:

Image shows the Church of St. Albans - Blenheim (Anglican), south of Birtle, Manitoba.

Notes: [Brandon NW includes communities north of Trans-Canada #1 highway

and west of PTH #10.]

Name Access: Birtle, Manitoba

Subject Access: Church buildings/Churches

Repro Restriction: The McKee Archives is the copyright holder of the Stuckey materials.

Storage Location: Lawrence Stuckey collection

Arrangement:

[Mr. Stuckey put five negatives in same envelope. We have separated them and numbered them (265a) to (265e)].

Images





Church of St. Albans - Blenheim (Anglican), south of Birtle, Manitoba

http://archives.brandonu.ca/en/permalink/descriptions10696

Part Of: RG 11 Lawrence Stuckey fonds

Creator: L.A. Stuckey

Description Level: Item

Series Number: 3.3

Item Number: 1-2002.3.3.BNW[265b]

Accession Number: 1-2002 GMD: graphic

Date Range: July 21, 1963

Physical Description: 2.25" x 2.25" (b/w)

Material Details: Negative

History / Biographical:

Stuckey's notes: Community of Thoona, Manitoba. Officially opened December 27, 1903 by Rt. Rev. S.P. Matheson, Bishop of Rupert's Land. Last annual meeting of congregation committee December, 1953. Officially closed November 1, 1964 by Rt. Rev. Ivor A. Norris, Bishop of Brandon, after special service in Birtle - St. George's Church. Exterior and interior.

Custodial History:

For custodial history see the collection level description of the Lawrence Stuckey collection. Scope and Content:

Image shows the Church of St. Albans - Blenheim (Anglican), south of Birtle, Manitoba.

Notes: [Brandon NW includes communities north of Trans-Canada #1 highway

and west of PTH #10.]

Name Access: Birtle, Manitoba

Subject Access: Church buildings/Churches

Repro Restriction: The McKee Archives is the copyright holder of the Stuckey materials.

Storage Location: Lawrence Stuckey collection

Arrangement:

[Mr. Stuckey put five negatives in same envelope. We have separated them and numbered them (265a) to (265e)].

Images



Church of St. Albans - Blenheim (Anglican), south of Birtle, Manitoba

http://archives.brandonu.ca/en/permalink/descriptions10697



Part Of: RG 11 Lawrence Stuckey fonds

Creator: L.A. Stuckey

Description Level: Item
Series Number: 3.3

Item Number: 1-2002.3.3.BNW[265c]

Accession Number: 1-2002 GMD: graphic

Date Range: July 21, 1963

Physical Description: 2.25" x 2.25" (b/w)

Material Details: Negative

History / Biographical:

Stuckey's notes: Community of Thoona, Manitoba. Officially opened December 27, 1903 by Rt. Rev. S.P. Matheson, Bishop of Rupert's Land. Last annual meeting of congregation committee December, 1953. Officially closed November 1, 1964 by Rt. Rev. Ivor A. Norris, Bishop of Brandon, after special service in Birtle - St. George's Church. Exterior and interior.

Custodial History:

For custodial history see the collection level description of the Lawrence Stuckey collection.

Scope and Content:

Image shows the Church of St. Albans - Blenheim (Anglican), south of Birtle, Manitoba.

Notes: [Brandon NW includes communities north of Trans-Canada #1 highway

and west of PTH #10.]

Name Access: Birtle, Manitoba

Subject Access: Church buildings/Churches

Repro Restriction: The McKee Archives is the copyright holder of the Stuckey materials.

Storage Location: Lawrence Stuckey collection

Arrangement:

[Mr. Stuckey put five negatives in same envelope. We have separated them and numbered them (265a) to (265e)].

Images



Church of St. Albans - Blenheim (Anglican), south of Birtle,



Manitoba

http://archives.brandonu.ca/en/permalink/descriptions10698

Part Of: RG 11 Lawrence Stuckey fonds

Creator: L.A. Stuckey

Description Level: Item
Series Number: 3.3

Item Number: 1-2002.3.3.BNW[265d]

Accession Number: 1-2002
GMD: graphic

Date Range: July 21, 1963

Physical Description: 2.25" x 2.25" (b/w)

Material Details: Negative

History / Biographical:

Stuckey's notes: Community of Thoona, Manitoba. Officially opened December 27, 1903 by Rt. Rev. S.P. Matheson, Bishop of Rupert's Land. Last annual meeting of congregation committee December, 1953. Officially closed November 1, 1964 by Rt. Rev. Ivor A. Norris, Bishop of Brandon, after special service in Birtle - St. George's Church. Exterior and interior.

Custodial History:

For custodial history see the collection level description of the Lawrence Stuckey collection.

Scope and Content:

Image shows the Church of St. Albans - Blenheim (Anglican), south of Birtle, Manitoba.

Notes: [Brandon NW includes communities north of Trans-Canada #1 highway

and west of PTH #10.]

Name Access: Birtle, Manitoba

Subject Access: Church buildings/Churches

Repro Restriction: The McKee Archives is the copyright holder of the Stuckey materials.

Storage Location: Lawrence Stuckey collection

Arrangement:

[Mr. Stuckey put five negatives in same envelope. We have separated them and numbered them (265a) to (265e)].

Images





Church of St. Albans - Blenheim (Anglican), south of Birtle, Manitoba

http://archives.brandonu.ca/en/permalink/descriptions10699

Part Of: RG 11 Lawrence Stuckey fonds

Creator: L.A. Stuckey

Description Level: Item
Series Number: 3.3

Item Number: 1-2002.3.3.BNW[265e]

Accession Number: 1-2002 GMD: graphic

Date Range: July 21, 1963

Physical Description: 2.25" x 2.25" (b/w)

Material Details: Negative

History / Biographical:

Stuckey's notes: Community of Thoona, Manitoba. Officially opened December 27, 1903 by Rt. Rev. S.P. Matheson, Bishop of Rupert's Land. Last annual meeting of congregation committee December, 1953. Officially closed November 1, 1964 by Rt. Rev. Ivor A. Norris, Bishop of Brandon, after special service in Birtle - St. George's Church. Exterior and interior.

Custodial History:

 $\label{thm:constraint} For \ custodial \ history \ see \ the \ collection \ level \ description \ of \ the \ Lawrence \ Stuckey \ collection.$

Scope and Content:

Image shows the Church of St. Albans - Blenheim (Anglican), south of Birtle, Manitoba.

Notes: [Brandon NW includes communities north of Trans-Canada #1 highway

and west of PTH #10.]

Name Access: Birtle, Manitoba

Subject Access: Church buildings/Churches

Repro Restriction: The McKee Archives is the copyright holder of the Stuckey materials.

Storage Location: Lawrence Stuckey collection

Arrangement:

[Mr. Stuckey put five negatives in same envelope. We have separated them and numbered them (265a) to (265e)].

Images





St. Mary's Anglican Church

http://archives.brandonu.ca/en/permalink/descriptions9395

Part Of: RG 11 Lawrence Stuckey fonds

Creator: L.A. Stuckey

Description Level: Item

Series Number: 3.1

Item Number: 1-2002.3.1DB12

Accession Number: 1-2002 GMD: graphic

Date Range: April 11, 1981

Physical Description: 2 1/2" x 2 1/2"

Material Details: Negative

History /
Biographical:
Built 1908.

For custodial history see the collection level description of the Lawrence Stuckey collection.

Scope and Content:

Custodial History:

St. Mary's Anglican Church

Notes: Located on the SE corner of 1st St. & Louise Ave.

Name Access: St. Mary's Anglican Church

Subject Access: Christianity

Church buildings
Brandon Churches

Repro Restriction: The McKee Archives is the copyright holder for the Stuckey materials.

Storage Location: Lawrence Stuckey collection

Images





St. George's Anglican Church

http://archives.brandonu.ca/en/permalink/descriptions9396

Part Of: RG 11 Lawrence Stuckey fonds

Description Level: Item
Series Number: 3.1

Item Number: 1-2002.3.1DB13

Accession Number: 1-2002
GMD: graphic
Date Range: [194-?]
Physical Description: 3 1/2" x 5"
Material Details: Negative

History / Biographical:

Built 1905

First Brandon church of Bishop Ivor Norris

Congregation moved from this church to new building at 5th St. & Southern Avenue in 1956

This church was used by Full Gospel Church 1956 - 1977

Destroyed by fire January 31, 1977

Custodial History:

For custodial history see the collection level description of the Lawrence Stuckey collection.

Scope and Content:

St. George's Anglican Church, located on the southeast corner of 10th St. & College Ave.

Notes: Additional information provided by Fred McGuinness collection (20-

2009).

Name Access: St. George's Anglican Church

Ivor Arthur Norris

Subject Access: Christianity

Church buildings
Brandon Churches

Repro Restriction: The McKee Archives is the copyright holder for the Stuckey materials.

Storage Location: Lawrence Stuckey collection

Images





Old Petrel Church, north of Carberry, Manitoba (Petrel District)

http://archives.brandonu.ca/en/permalink/descriptions10900

RG 11 Lawrence Stuckey fonds

Creator: L.A. Stuckey

Description Level: ltem Series Number: 3.3

Item Number: 1-2002.3.3.BNE[319a]

Accession Number: 1-2002 GMD: graphic

Date Range: December 12, 1978 Physical Description: 2.25" x 2.25" (b/w)

Material Details: Negative

History / Biographical:

Stuckey's notes: Petrel Presbyterian built 1900, south east corner section 1-12-15.

Custodial History:

For custodial history see the collection level description of the Lawrence Stuckey collection.

Scope and Content:

Image of old Petrel Church, north of Carberry, Manitoba (Petrel District).

[Brandon NE includes communities north of Trans-Canada #1 highway Notes:

and east of PTH #10.]

Name Access: Carberry, Manitoba

Subject Access: Church buildings/Churches

Repro Restriction: The McKee Archives is the copyright holder of the Stuckey materials.

Storage Location: Lawrence Stuckey collection

Arrangement:

[Mr. Stuckey put two negatives in same envelope. We have separated them and numbered them (319a) and (319b)].

Images





Old Petrel Church, north of Carberry, Manitoba (Petrel District)

http://archives.brandonu.ca/en/permalink/descriptions10903

Part Of: RG 11 Lawrence Stuckey fonds

Creator: L.A. Stuckey

Description Level: Item
Series Number: 3.3

Item Number: 1-2002.3.3.BNE[319b]

Accession Number: 1-2002 GMD: graphic

Date Range: December 12, 1978

Physical Description: 2.25" x 2.25" (b/w)

Material Details: Negative

History / Biographical:

Stuckey's notes: Petrel Presbyterian built 1900, south east corner section 1-12-15.

Custodial History:

For custodial history see the collection level description of the Lawrence Stuckey collection.

Scope and Content:

Image of old Petrel Church, north of Carberry, Manitoba (Petrel District).

Notes: [Brandon NE includes communities north of Trans-Canada #1 highway

and east of PTH #10.]

Name Access: Carberry, Manitoba

Subject Access: Church buildings/Churches


Repro Restriction: The McKee Archives is the copyright holder of the Stuckey materials.

Storage Location: Lawrence Stuckey collection

Arrangement:

[Mr. Stuckey put two negatives in same envelope. We have separated them and numbered them (319a) and (319b)].

Images





"The gingerbread house", Carberry, Manitoba.

http://archives.brandonu.ca/en/permalink/descriptions10633

Part Of: RG 11 Lawrence Stuckey fonds

Creator: L.A. Stuckey

Description Level: Item
Series Number: 3.3

Item Number: 1-2002.3.3.CPR[98]

Accession Number: 1-2002
GMD: graphic

Date Range: December 12, 1978

Physical Description: 2.5"x2.25"

Material Details: Negative

Custodial History:

For custodial history see the collection level description of the Lawrence Stuckey collection.

Scope and Content:

Image of "the gingerbread house", Carberry, Manitoba. Image was taken along the CPR Carberry Subdivision track.

Name Access: Carberry, Manitoba

Subject Access: houses

Repro Restriction: The McKee Archives is the copyright holder of the Stuckey materials.

Storage Location: Lawrence Stuckey collection

Images

