BRANDON UNIVERSITY S. J. McKee Archives



Aerial view: Brandon College

http://archives.brandonu.ca/en/permalink/descriptions594

Part Of:	Brandon University Photograph collection
Description Level:	ltem
Series Number:	2.1
Item Number:	BUPC 2.1.2
GMD:	graphic
Date Range:	[fall 1964?]
Physical Description:	5" x 4" (b/w)
Scope and Content:	

Brandon College looking south from 19th Street. Photograph was taken after Flora Cowan Hall was built but before construction of the Education Building.

Subject Access:	aerial photographs
	campus photographs
	campus buildings
	Brandon streets





Aerial view: Brandon College from 23rd Street

http://archives.brandonu.ca/en/permalink/descriptions602

Part Of:	Brandon University Photograph collection
Description Level:	ltem
Series Number:	2.1
Item Number:	BUPC 2.1.9
GMD:	graphic
Date Range:	[1963-1966]
Physical Description:	5" x 4" (b/w)

Scope and Content:

Image is looking east northeast from approximately the 300 block of 23rd Street between Lorne and Louise Avenues. Photograph shows the Brandon College campus after the opening of the original Music Building in 1963, but before the construction of the Education Building in 1966. A number of house on the 300 blocks of 22nd and 21st Streets are visible in the foreground, with the A.E. McKenzie Seed Co., the Prince Edward Hotel and various grain elevators on the horizon.

Subject Access:

aerial photographs campus photographs campus buildings Brandon streets Grain elevators





Aerial view - Brandon College looking southwest

http://archives.brandonu.ca/en/permalink/descriptions601

Part Of:	Brandon University Photograph collection
Description Level:	ltem
Series Number:	2.1
Item Number:	BUPC 2.1.8
GMD:	graphic
Date Range:	[1963-1966]
Physical Description:	5" x 4" (b/w)

Scope and Content:

Image shows the Brandon College campus from 17th Street looking southwest. The photo was taken after the completion of the original Music Building in 1963, but construction of the Education Building. Also visible are a number of properties on the 200 block of 18th Street and the 200 block of 20th Street.

Subject Access:

aerial photographs campus photographs campus buildings Brandon streets





http://archives.brandonu.ca/en/permalink/descriptions7989

Part Of:	Brandon University Photograph collection
Creator:	Photograph commissioned by Brandon University and taken by Yourview Aerial Scenics Ltd.
Description Level:	Item
Series Number:	2.1
Item Number:	BUPC 2.1.55
GMD:	graphic
Date Range:	c. 2000
Physical Description:	6" x 4" (colour)

Scope and Content:

View is southwest from approximately 16th Street between Princess and Rosser Avenues. Photograph shows the Brandon University campus, as well as surrounding residential blocks, including Flemming, J.R. Reid and Vincent Massey schools.

Subject Access: aerial photographs

campus photographs

campus buildings Brandon streets





http://archives.brandonu.ca/en/permalink/descriptions7990

Part Of:	Brandon University Photograph collection
Creator:	Photograph commissioned by Brandon University and taken by Yourview Aerial Scenics Ltd.
Description Level:	Item
Series Number:	2.1
Item Number:	BUPC 2.1.56
GMD:	graphic
Date Range:	c. 2000
Physical Description:	6" x 4" (colour)

Scope and Content:

View is west southwest from approximately 16th Street between Princess and Lorne Avenues. Photograph shows the Brandon University campus, as well as surrounding residential blocks between 16th and 23rd Streets, Princess and Louise Avenues..

Subject Access:

aerial photographs campus photographs campus buildings Brandon streets





http://archives.brandonu.ca/en/permalink/descriptions7991

Part Of:	Brandon University Photograph collection
Creator:	Photograph commissioned by Brandon University and taken by Yourview Aerial Scenics Ltd.
Description Level:	Item
Series Number:	2.1
Item Number:	BUPC 2.1.57
GMD:	graphic
Date Range:	c. 2000
Physical Description:	6" x 4" (colour)

Scope and Content:

View is west from approximatley 17th Street between Lorne and Louise Avenues. Photograph shows a portion of the Brandon University campus (excluding the Education Building and anything north of it), as well as surrounding residential blocks from approximatley 17th Street to 22nd Street.

Subject Access:

aerial photographs campus photographs campus buildings Brandon streets





http://archives.brandonu.ca/en/permalink/descriptions7992

Brandon University Photograph collection
ltem
2.1
BUPC 2.1.58
graphic
c. 1990
5" x 3.5" (colour)

Scope and Content:

View is west northwest from approximatley 16th Street and Louise Avenue. Photograph shows the Brandon University campus, prior to the Library Extension, and a large portion of the city to the west of the campus.

Subject Access:

aerial photographs campus photographs campus buildings Brandon streets





http://archives.brandonu.ca/en/permalink/descriptions7993

Brandon University Photograph collection
ltem
2.1
BUPC 2.1.59
graphic
c. 1990
5" x 3.5" (colour)

Scope and Content:

View is northwest from approximately 16th Street and Louise Avenue. Photograph shows the Brandon University campus, prior to the Library Extension, and a large portion of the city to the west of the campus.

Subject Access:

aerial photographs campus photographs

campus buildings

Brandon streets



http://archives.brandonu.ca/en/permalink/descriptions8005


Part Of:	Brandon University Photograph collection
Creator:	Photographer: Sandy Black
Description Level:	ltem
Series Number:	2.1
Item Number:	BUPC 2.1.71
GMD:	graphic
Date Range:	c. 1996
Physical Description:	4" x 6" (colour)

Scope and Content:

View is northeast probably from the roof of McMaster Hall. Photograph shows the construction of the new roof on Clark Hall and the Brandon College Building. A portion of the east side of the 000 and 100 blocks of 18th Street, as well as the corner of 18th Street and Rosser Avenue are visible in the upper left hand corner. This includes the "Downtown Brandon" sign.

Subject Access:

campus photographs campus buildings campus construction Brandon streets





http://archives.brandonu.ca/en/permalink/descriptions8006

Part Of:	Brandon University Photograph collection
Creator:	Photographer: Sandy Black
Description Level:	ltem
Series Number:	2.1
Item Number:	BUPC 2.1.72
GMD:	graphic
Date Range:	c. 1996
Physical Description:	6" x 4" (colour)

Scope and Content:

View is north northeast probably from the roof of McMaster Hall. Photograph shows the construction of the new roof on Clark Hall and the Brandon College Building, as well as the construction of the extension to Clark Hall and the skywalk. Portions of the city as far north as the Assiniboine River are also visible.

Subject Access:

campus photographs campus buildings campus construction Brandon streets





http://archives.brandonu.ca/en/permalink/descriptions8016

Part Of:	Brandon University Photograph collection
Creator:	Photographer: Sandy Black
Description Level:	ltem
Series Number:	2.1
Item Number:	BUPC 2.1.82
GMD:	graphic
Date Range:	c. 1996
Physical Description:	4" x 6" (colour)

Scope and Content:

View is northeast from the Brandon College Building. Photograph shows the inside of the Brandon College Building after it had been gutted and then partially rebuilt. The exterior fascade of the west side of the building can be clearly seen in this photograph. A number of houses on the east side of 200 block of 18th Street are also visible, as is the stone fence on Princess Avenue and the flag pole on the front lawn.

Subject Access:

campus photographs campus construction Brandon streets





http://archives.brandonu.ca/en/permalink/descriptions8018

Brandon University Photograph collection
ltem
2.1
BUPC 2.1.84
graphic
c. 1996
6" x 4" (colour)

Scope and Content:

View is north northeast from the roof of McMaster Hall. Photograph shows the campus under construction during the renovation of the Brandon College Building and Clark Hall. The photograph was taken in late fall after the roof had been removed from the buildings but before the construction of the extension of Clark Hall. Construction materials litter the courtyard and driveway. The view looking north extends to The North Hill - a number of residential blocks, particularly to the northeast of 18th Street are visible. Buildings include the International Harvester Building and Kin Village.

Subject Access:

campus photographs campus buildings campus construction Brandon streets





http://archives.brandonu.ca/en/permalink/descriptions8020

Part Of:	Brandon University Photograph collection
Creator:	Photographer: Sandy Black
Description Level:	ltem
Series Number:	2.1
Item Number:	BUPC 2.1.86
GMD:	graphic
Date Range:	c. 1996
Physical Description:	6" x 4" (colour)

Scope and Content:

View is north northeast probably from the roof of McMaster Hall. Photograph shows the construction of the new roof on Clark Hall and the Brandon College Building, as well as the construction of the extension to Clark Hall and the skywalk. The view looking north extends to The North Hill - a number of residential blocks, particularly to the northeast of 18th Street are visible. Buildings include the International Harvester Building and Kin Village.

Subject Access: campus photographs campus buildings campus construction Brandon streets



East side of the A.E. McKeznie Building

Image Not Available

(Copyright Restrictions)

http://archives.brandonu.ca/en/permalink/descriptions861	
Part Of:	Brandon University Photograph collection
Description Level:	ltem
Series Number:	2.4
Item Number:	BUPC 2.4.1
GMD:	graphic
Date Range:	c .1985

Physical Description: 3.5" x 5" (colour)

Scope and Content:

Photograph is looking west from the sidewalk between Clark Hall and the Education Building and shows the east side of the A.E. McKenzie Building as well as a trailer that housed the Canada Manpower office (career councelling) in the 1960s. The trailer was later moved near the Kinsmen Stadium where it housed the Quill office.





House removal

http://archives.brandonu.ca/en/permalink/descriptions7994

Brandon University Photograph collection
ltem
2.1
BUPC 2.1.60
graphic
c. 1985
5" x 3.5" (colour)

Scope and Content:

Photograph shows the removal of one of the houses formerly located on 20th Street between Louise and Princess Avenues. The houses on those blocks were removed to create parking lots for the University. A Fed Zavislak Ltd. Well Drilling & Trucking pickup truck is visible at the curb.

Subject Access:

campus photographs Brandon streets





House removal

http://archives.brandonu.ca/en/permalink/descriptions7995

Part Of:	Brandon University Photograph collection
Description Level:	ltem
Series Number:	2.1
Item Number:	BUPC 2.1.61
GMD:	graphic
Date Range:	c. 1985
Physical Description:	5" x 3.5" (colour)

Scope and Content:


Photograph shows the removal of one of the houses formerly located on 20th Street between Louise and Princess Avenues. The houses on those blocks were removed to create parking lots for the University.

Subject Access:

campus photographs

Brandon streets






Housing conference at the Memorial Hall, Farringdon Street, March 1st, 1900

http://archives.brandonu.ca/en/permalink/specialcollections588

Part Of:	MG 2 2.16 Robert Dudley Howland Collection
Collection:	Robert Dudley Howland Fabian Society Collection
Creator:	Fabian Society (Great Britain)
Description Level:	ltem
Item Number:	Archives 15-3-180
Item Number Range:	Archives 15-3-180
Start Date:	1900
Date Range:	1900
Publication:	London : Fabian Society
Physical Description:	36 p. ; 21 cm
Notes:	"Some of the papers to be read and a bibliography of housing"cover
Subject Access:	Socialism Great Britain

Documents



FABIAN SOCIETY

LABOUR IN THE WEST INDIES The Birth of a Workers' Movement W. ARTHUR LEWIS A CREATE INTERNIE

RESEARCH SERIES NO 44 1/-

Labour in the West Indies : the birth of a Workers' Movement http://archives.brandonu.ca/en/permalink/specialcollections624

Part Of:	MG 2 2.16 Robert Dudley Howland Collection
Collection:	Robert Dudley Howland Fabian Society Collection
Creator:	Lewis, W. Arthur (William Arthur), 1915
	Fabian Society (Great Britain)
Description Level:	ltem
Item Number:	Archives 15-3-216
Item Number Range:	Archives 15-3-216
Responsibility:	by W. Arthur Lewis ; with a preface by A. Creech Jones
Start Date:	1939
Date Range:	1939
Publication:	London : Fabian Society
Physical Description:	44 p. ; 21 cm
Subject Access:	Socialism Great Britain

Documents





North side of the A.E. McKenzie Building

http://archives.brandonu.ca/en/permalink/descriptions770

Part Of:	Brandon University Photograph collection
Description Level:	ltem
Series Number:	2.4
Item Number:	BUPC 2.4.3
GMD:	graphic
Date Range:	c. mid 1980s
Physical Description:	3.5" x 5" (colour)

Scope and Content:

Photograph is looking southwest from in front of the Original Music Building and shows the north side of the A.E. McKenzie Building and the west side of the Queen Elizabeth II Music Building (including the link). A number of cars in the parking lot are also visible.



THE FABIAN SOCIETY.

REPORT AND RESOLUTIONS of the Special Committee appointed to consider Socialist. Representation in Parliament. Transmitted by the Exrecutive Committee to the Members for discussion at a Business Meeting to be held at Easex Hall, Essex Se, Strand, on Friday, and Jaa. 1098, at 7,30 p.m.

ROBE THE REPORT WITH YOU TO THE MEETING big these preventing the Report in the date will be adminticles question.

Report and resolutions of the Special Committee appointed to consider Socialist representation in parliament ; Committee on amendments to the constitution ; Fabian Society business meeting, March 8th, 1907 ; [Motion presented to] Fabian members' meeting January 8th [1909]

http://archives.brandonu.ca/en/permalink/specialcollections592

Part Of:	MG 2 2.16 Robert Dudley Howland Collection
Collection:	Robert Dudley Howland Fabian Society Collection
Creator:	Fabian Society (Great Britain)
Description Level:	ltem
Item Number:	Archives 15-3-184
Item Number Range:	Archives 15-3-184
Start Date:	[1907-09]
Date Range:	[1907-09]
Publication:	London : Fabian Society
Physical Description:	5 parts ; 21 cm
Subject Access:	Socialism Great Britain
Storage Location:	2 copies of Fabian members' meeting Jaunary 8th [1909]
Storage Range:	2 copies of Fabian members' meeting Jaunary 8th [1909]

Documents

STERCTAF PERVATE AND CONTINUENTIAL For the same of Managements: THE FABIAN SOCIETY.
REPORT AND RESOLUTIONS of the Special Committee appointed to consider Socialist Representation in Parliament. Transmitted by the Ex- ecutive Committee to the Members for discussion at a Business Meeting to be held at Essex Hall, Essex St., Strand, on Friday, 24th Jan., 1908, at 7.30 p.m.
MUNIC THIS MUNIFY WYTH 100 TO THE WEATING, MUNICIPAL PROPERTY IN THE WEATING, MUNICIPAL PROPERTY IN THE WORK WARE WORKS
howland_184_1.pdf
Read PDF
🕹 Download PDF