

S. J. McKee Archives



6th Street

http://archives.brandonu.ca/en/permalink/descriptions6508

Part Of: Alf Fowler collection
Creator: Davidson & Gowen

Description Level: Item

Item Number:6-1999.84Accession Number:6-1999GMD:graphicDate Range:ca. 1911

Physical Description: 9.25" x 7" (b/w)

Custodial History:

See fonds level description of the Alf Fowler collection for custodial history.


Scope and Content:

Photo shows 6th Street.

Storage Range: RG 5 Western Manitoba Manuscript collection - photograph storage

drawer

Images





http://archives.brandonu.ca/en/permalink/descriptions6502

Part Of: Alf Fowler collection
Creator: Davidson & Gowen

Description Level: Item

Item Number:6-1999.78Accession Number:6-1999GMD:graphicDate Range:ca. 1911Physical Description:9" x 7" (b/w)

Custodial History:

See fonds level description of the Alf Fowler collection for custodial history.

Scope and Content:

Photo shows 8th Street. The view is looking south with the First Methodist and Presbyterian Churches on the left.

Storage Range: RG 5 Western Manitoba Manuscript collection - photograph storage

drawer

Images





9th street south from Pacific avenue

http://archives.brandonu.ca/en/permalink/descriptions6446

Part Of: Alf Fowler collection
Creator: Davidson & Gowen

Description Level: Item

Item Number:6-1999.21Accession Number:6-1999GMD:graphicDate Range:ca. 1911Physical Description:9" x 7" (b/w)

Custodial History:

See fonds level description of the Alf Fowler collection for custodial history.

Scope and Content:

Photo was taking from Pacific Avenue looking south down 9th Street. Visible in the photo are the Grand View Hotel and A.E. McKenzie Seeds Ltd.

Storage Range: RG 5 Western Manitoba Manuscript collection - photograph storage

drawer

Images





10th street south from Pacific avenue

http://archives.brandonu.ca/en/permalink/descriptions6428

Part Of: Alf Fowler collection
Creator: Davidson & Gowen

Description Level: Item

Item Number:6-1999.3Accession Number:6-1999GMD:graphicDate Range:ca. 1911Physical Description:9" x 7" (b/w)

Custodial History:

See fonds level description of the Alf Fowler collection for custodial history.

Scope and Content:

Photo was taken of 10th Street from Pacific Avenue looking sourth. Visible businesses include: the Cecil Hotel; the Canadian Bank of Commerce; Campbell and Campbell; and the Bank of British North America

Storage Range: RG 5 Western Manitoba Manuscript collection - photograph storage

drawer

Images





http://archives.brandonu.ca/en/permalink/descriptions6504

Part Of: Alf Fowler collection
Creator: Davidson & Gowen

Description Level: Item

Item Number:6-1999.80Accession Number:6-1999GMD:graphicDate Range:ca. 1911

Physical Description: 9.25" x 7.25" (b/w)

Custodial History:

See fonds level description of the Alf Fowler collection for custodial history.

Scope and Content:

Photo shows 11th Street, between Princess and Lorne Avenues, looking south down the west side of the street. The First Baptist Church is on the left.

Storage Range: RG 5 Western Manitoba Manuscript collection - photograph storage

drawer

Images





http://archives.brandonu.ca/en/permalink/descriptions6505

Part Of: Alf Fowler collection
Creator: Davidson & Gowen

Description Level: Item

Item Number:6-1999.81Accession Number:6-1999GMD:graphicDate Range:ca. 1911

Physical Description: 9.25" x 7.25" (b/w)

Custodial History:

See fonds level description of the Alf Fowler collection for custodial history.

Scope and Content:

Photo shows 13th Street between Louise and Victoria Avenues, looking north(?).

Storage Range: RG 5 Western Manitoba Manuscript collection - photograph storage

drawer

Images





http://archives.brandonu.ca/en/permalink/descriptions6506

Part Of: Alf Fowler collection
Creator: Davidson & Gowen

Description Level: Item

Item Number:6-1999.82Accession Number:6-1999GMD:graphicDate Range:ca. 1911

Physical Description: 9.25" x 7.25" (b/w)

Custodial History:

See fonds level description of the Alf Fowler collection for custodial history.


Scope and Content:

Photo shows 13th Street between Lorne and Louise Avenues.

Storage Range: RG 5 Western Manitoba Manuscript collection - photograph storage

drawer

Images





Canadian Pacific Railway tracks from 1st street bridge west http://archives.brandonu.ca/en/permalink/descriptions6443

Part Of: Alf Fowler collection
Creator: Davidson & Gowen

Description Level: Item

Item Number:6-1999.18Accession Number:6-1999GMD:graphicDate Range:ca. 1911

Physical Description: 9" x 7.25" (b/w)

Custodial History:

See fonds level description of the Alf Fowler collection for custodial history.

Scope and Content:

Photo of the Canadian Pacific Railway tracks from the 1st Street bridge, looking west.

Storage Range: RG 5 Western Manitoba Manuscript collection - photograph storage

drawer

Images





Corner of 10th street and Rosser avenue

http://archives.brandonu.ca/en/permalink/descriptions6449

Part Of: Alf Fowler collection
Creator: Davidson & Gowen

Description Level: Item

Item Number:6-1999.24Accession Number:6-1999GMD:graphicDate Range:ca. 1911

Physical Description: 9.25" x 7" (b/w)

Custodial History:

See fonds level description of the Alf Fowler collection for custodial history.

Scope and Content:

Photo shows the the corner of 10th Street and Rosser Avenue, looking northwest. Visible businesses include: the Canadian Bank of Commerce; The Sun; Canadian Pacific; Brandon Brick Co.; T. Bronson; Fraser and Co.; and the John E. Smith Block.

Storage Range: RG 5 Western Manitoba Manuscript collection - photograph storage

drawer

Images





The foot of 10th street

http://archives.brandonu.ca/en/permalink/descriptions6427

Part Of: Alf Fowler collection
Creator: Davidson & Gowen

Description Level: Item

Item Number:6-1999.2Accession Number:6-1999GMD:graphicDate Range:ca. 1911Physical Description:9" x 7" (b/w)

Custodial History:

See fonds level description of the Alf Fowler collection for custodial history.

Scope and Content:

Photo was taken from the 100 block of 10th Street looking north. At the bottom of 10th Street is the CPR Station. Also visible are the Canadian Bank of Commerce, the Cecil Hotel, The Sun, the Royal Bank of Canada and the awning on Davidson & Gowen.

Notes: An 11.75" x 8" (b/w) print of this photograph is located with the original at

6-1999.2. A digital scan of the photograph is available on a CD located

in the Archives' office.

Storage Range: RG 5 Western Manitoba Manuscript collection - photograph storage

drawer

Images





Nation & Shewan block

http://archives.brandonu.ca/en/permalink/descriptions6448

Part Of: Alf Fowler collection
Creator: Davidson & Gowen

Description Level: Item

Item Number:6-1999.23Accession Number:6-1999GMD:graphicDate Range:1912

3.

Physical Description: 9.5" x 7.25" (b/w)

History / Biographical:

Erected in 1889, at 806 Rosser Avenue (the southeast corner of Rosser Avenue and 7th Street), the building was designed by Brandon architect W.H. Shillinglaw. At the time of its construction the structure housed the Nation Department Store, which became Nation & Shewan Department Store in 1894. One of Brandon's largest and most successful drygoods businesses, the venture was owned and operated by Fred Nation and Alexander Shewan.

Built adjacent to an existing three storey brick building known as the A.D. Rankin Block (built sometime between 1885 and 1888), this smaller building was eventually absorbed by the Nation and Shewan Block after 1897, when Rankin Drygoods moved into the newly constructed Syndicate Block located farther east down Rosser Ave. Later, the Rankin Block became known as Nation Chambers. These two structures comprised what was known as the Nation and Shewan Block.

Major improvements were made to the store and an annex was added in 1910. Some of the renovation additions included, but were not limited to: an updated frontage with new copper sash windows and prismatic glass tops, plate glass windows, new fixtures and carpet. With the renovations the floor space of the business was almost doubled. The stock of the business also increased, with the Brandon Weekly Sun reporting that when finished, Nation & Shewan would be a "store of which the citizens of Brandon will be justly proud."

The drygoods firm operated until Nation's death 1926, when it became known as A. Shewan Limited. From 1933 to 1944, the business was known as Shewan and Son. Shortly thereafter, the Metropolitan Stores Ltd began operating out of the Nation & Shewan Block.

In 2000, the Town Centre prepared to knock down what was then known as the Red Apple Building, the former Nation & Shewan Block. The demolition was to make way for the new atrium and entrance for the mall, and begin a new period of redevelopment at the downtown shopping centre.

Custodial History:

See fonds level description of the Alf Fowler collection for custodial history.


Scope and Content:

Photo shows the front of the Nation & Shewan Block, which was located in the 800 block of Rosser Avenue on the southside.

Storage Range: R

RG 5 Western Manitoba Manuscript collection - photograph storage drawer

Images





Rosser avenue east from 11th street

http://archives.brandonu.ca/en/permalink/descriptions6447

Part Of: Alf Fowler collection
Creator: Davidson & Gowen

Description Level: Item

Item Number:6-1999.22Accession Number:6-1999GMD:graphicDate Range:ca. 1911

Physical Description: 9.25" x 7" (b/w)

Custodial History:

See fonds level description of the Alf Fowler collection for custodial history.

Scope and Content:

Photo was taken of Rosser Avenue, looking east from 11th Street. Visible in the photo are the Merchant's Bank of Canada, A. Smith, and the Union Bank of Canada. A number of people and vehicles are also visible.

Storage Range: RG 5 Western Manitoba Manuscript collection - photograph storage

drawer

Images





Rosser avenue west from 7th street

http://archives.brandonu.ca/en/permalink/descriptions6429

Part Of: Alf Fowler collection
Creator: Davidson & Gowen

Description Level: Item

Item Number:6-1999.4Accession Number:6-1999GMD:graphicDate Range:ca. 1911

Physical Description: 9.25" x 7.25" (b/w)

Custodial History:

See fonds level description of the Alf Fowler collection for custodial history.

Scope and Content:

Photo was taken of Rosser Avenue from 7th Street looking west. Visible businesses include: ? and Ball; Vincent & MacPherson; W.N. Finlay; Christie's; J. Burchill; the Empire Hotel; and Fleming's Drug Store. A number of people and vehicles are visible on both sides of the street.

Notes: A digital scan of the photograph is available on a CD located in the

Archives' office.

Storage Range: RG 5 Western Manitoba Manuscript collection - photograph storage

drawer

Images





View east-southeast from tower of Brandon Brewery

http://archives.brandonu.ca/en/permalink/descriptions6440

Part Of: Alf Fowler collection
Creator: Davidson & Gowen

Description Level: Item

Item Number:6-1999.15Accession Number:6-1999GMD:graphicDate Range:ca. 1911

Physical Description: 9.5" x 7.25" (b/w)

Custodial History:

See fonds level description of the Alf Fowler collection for custodial history.

Scope and Content:

Photo shows view east-southeast from tower of Brandon Brewery. Assiniboine Avenue and the west ramp of the Overhead bridge are visible.

Storage Range: RG 5 Western Manitoba Manuscript collection - photograph storage

drawer

Images





View from 1st street bridge looking west

http://archives.brandonu.ca/en/permalink/descriptions6438

Part Of: Alf Fowler collection
Creator: Davidson & Gowen

Description Level: Item

Item Number:6-1999.13Accession Number:6-1999GMD:graphicDate Range:ca. 1911

Physical Description: 9.5" x 7.5" (b/w)

Custodial History:

See fonds level description of the Alf Fowler collection for custodial history.

Scope and Content:

Photo shows Brandon from the 1st Street bridge, looking west. Massey-Harris Co. Limited and the Cockshutt Plow Company Limited are visible.

Storage Range: RG 5 Western Manitoba Manuscript collection - photograph storage

drawer

Images

