

S. J. McKee Archives



AJAX treasure hunt

http://archives.brandonu.ca/en/permalink/descriptions10957

Part Of:	CKX fonds
Creator:	СКХ
Description Level:	ltem
Item Number:	11-2010.A4b
Accession Number:	11-2010
GMD:	graphic
Date Range:	after 1954
Physical Description:	4" x 5" (b/w)
Material Details:	Negative
Custodial History	

Custodial History:

See fonds level of the CKX records for custodial history.

Scope and Content:

Image of road construction related (presumably) in some way to the AJAX treasure hunt.

Name Access:	СКХ
	AJAX
Subject Access:	television broadcasting
	construction of roads
	machinery
	vehicles
Storage Location:	CKX fonds - 2010 accessions





Album - Bridal Veil Falls

http://archives.brandonu.ca/en/permalink/descriptions14219

Part Of:	Fred McGuinness collection
Description Level:	ltem
Series Number:	McG 9
Item Number:	1-2015.277.A11
Accession Number:	1-2015
GMD:	graphic
GMD: Date Range:	graphic [1900s]
Date Range:	[1900s]
Date Range: Physical Description:	[1900s] 4" x 2.5" (b/w)

Scope and Content:

Photograph shows a water fall surrounded by pines. A man is standing on a wall at the base of the falls. A pile of lumber is in the foreground.

Notes:	Writing beneath the photograph in the album reads: Bridal Veil Falls [British Columbia]
Subject Access:	waterfalls
Storage Location:	1-2015 McG 1.4 Box 1 (in stacks, top shelf)





Album - Lake Superior

http://archives.brandonu.ca/en/permalink/descriptions14210

Part Of:	Fred McGuinness collection
Description Level:	ltem
Series Number:	McG 9
Item Number:	1-2015.277.A2
Accession Number:	1-2015
GMD:	graphic
Date Range:	[1900s]
Physical Description:	4" x 2.5" (b/w)
Material Details:	mounted in album
Physical Condition:	Photo is warped
Scope and Content:	

Photograph shows the shores of Lake Superior

Notes:	Writing beneath the photograph in the album reads: Lake Superior
Name Access:	Lake Superior
Subject Access:	lakes
Storage Location:	1-2015 McG 1.4 Box 1 (in stacks, top shelf)





Album - view from the hill

http://archives.brandonu.ca/en/permalink/descriptions14229

Part Of:	Fred McGuinness collection
Description Level:	ltem
Series Number:	McG 9
Item Number:	1-2015.277.A21
Accession Number:	1-2015
GMD:	graphic
Date Range:	[1900s]
Physical Description:	4" x 2.5" (b/w)
Material Details:	mounted in album
Physical Condition:	Photo is warped
Scope and Content:	

Photograph shows a view from a hill overlooking a lake.

Notes:	Writing beneath the photograph in the album reads: View from the Hill
Subject Access:	lakes
Storage Location:	1-2015 McG 1.4 Box 1 (in stacks, top shelf)





Album - Wawa Lake

http://archives.brandonu.ca/en/permalink/descriptions14224

Part Of:	Fred McGuinness collection
Description Level:	ltem
Series Number:	McG 9
Item Number:	1-2015.277.A16
Accession Number:	1-2015
GMD:	graphic
GMD: Date Range:	graphic [1900s]
Date Range:	[1900s]
Date Range: Physical Description:	[1900s] 4" x 2.5" (b/w)

Scope and Content:

Photograph shows two wooden buildings along a lake shore. Stencilled on one building is: The Mammoth Clothing. A wood-framed boat rests behind one of the structures.

Notes:	Writing beneath the photograph in the album reads: Wawa Lake
Name Access:	Wawa, Ontario
Subject Access:	lakes
Storage Location:	1-2015 McG 1.4 Box 1 (in stacks, top shelf)





Album - winter road

http://archives.brandonu.ca/en/permalink/descriptions14226

Part Of:	Fred McGuinness collection
Description Level:	ltem
Series Number:	McG 9
Item Number:	1-2015.277.A18
Accession Number:	1-2015
GMD:	graphic
Date Range:	[1900s]
Physical Description:	4" x 2.5" (b/w)
Material Details:	mounted in album
Physical Condition:	Photo is warped
Scope and Content:	

Photograph shows a winter road cutting through the brush.

Notes:	Writing beneath the photograph in the album reads: winter road on way from Wawa to Helen?
Name Access:	Wawa, Ontario
Subject Access:	winter
	roads
Storage Location:	1-2015 McG 1.4 Box 1 (in stacks, top shelf)





Assiniboine Ave. Ramp to First Street Bridge

http://archives.brandonu.ca/en/permalink/descriptions9159

Part Of:	RG 11 Lawrence Stuckey fonds
Creator:	Geo. Harris
Description Level:	ltem
Series Number:	3.1
Item Number:	1-2002.3.1BA4
Accession Number:	1-2002
GMD:	graphic
Date Range:	November 1937
Physical Description:	3 1/2" x 5"
Material Details:	Negative

Custodial History:

For custodial history see the collection level description of the Lawrence Stuckey collection.

Scope and Content:

Assiniboine Avenue ramp to First Street bridge, including CPR Extra 5178 West

Notes:	Copy: LAS
Name Access:	Assiniboine Ave. Ramp to FIrst Street Bridge
Subject Access:	manmade geographic features
	bridges
	Transportation
	rail transportation
	railways
	trains
	Brandon Second First-Street Bridge
Repro Restriction:	The McKee Archives is the copyright holder for the Stuckey materials.
Location Copy:	1-2002.3.9.103
Storage Location:	Lawrence Stuckey collection





Assiniboine River Bridge North of Kemnay

http://archives.brandonu.ca/en/permalink/descriptions9920

Part Of:	RG 11 Lawrence Stuckey fonds
Creator:	George H. Harris
Description Level:	ltem
Series Number:	3.1
Item Number:	1-2002.3.1OB5(1)
Accession Number:	1-2002
GMD:	graphic
Date Range:	[ca. 1938]
Physical Description:	2 1/2" x 2 1/2"
Material Details:	Negative

History /

Biographical:

This bridge was condemned in the late 1930s but cyclists continued to use it until it was torn down (approximately 1940)

Until the early 1920s the Canadian Pacific Railway maintained a well and pumping station near the southeast corner of this bridge, which pumped water through a pipeline to a locomotive watering tank at Kemnay.

Custodial History:

For custodial history see the collection level description of the Lawrence Stuckey collection.

Scope and Content:

Assiniboine River Bridge North of Kemnay

Notes:	[Mr. Stuckey put a negative and print in the same envelope. We have separated them, numbering the negative OB5(1) and the print OB5(1a).]
Name Access:	Assiniboine River Bridge North of Kemnay
Subject Access:	manmade geographic features
	bridges
	Brandon Area Bridges
Repro Restriction:	The McKee Archives is the copyright holder for the Stuckey materials.
Storage Location:	Lawrence Stuckey collection





Assiniboine River Bridge North of Kemnay

http://archives.brandonu.ca/en/permalink/descriptions9921

Part Of:	RG 11 Lawrence Stuckey fonds
Creator:	George H. Harris
Description Level:	ltem
Series Number:	3.1
Item Number:	1-2002.3.1OB5(1a)
Accession Number:	1-2002
GMD:	graphic
Date Range:	[ca. 1938]
Physical Description:	2 1/2" x 2 1/2"
Material Details:	Photograph

History /

Biographical:

This bridge was condemned in the late 1930s but cyclists continued to use it until it was torn down (approximately 1940)

Until the early 1920s the Canadian Pacific Railway maintained a well and pumping station near the southeast corner of this bridge, which pumped water through a pipeline to a locomotive watering tank at Kemnay.

Custodial History:

For custodial history see the collection level description of the Lawrence Stuckey collection.

Scope and Content:

Assiniboine River Bridge North of Kemnay

Notes:	[Mr. Stuckey put a negative and print in the same envelope. We have separated them, numbering the negative OB5(1) and the print OB5(1a).]
Name Access:	Assiniboine River Bridge North of Kemnay
Subject Access:	manmade geographic features
	bridges
	Brandon Area Bridges
Repro Restriction:	The McKee Archives is the copyright holder for the Stuckey materials.
Storage Location:	Lawrence Stuckey collection





Brandon flood

http://archives.brandonu.ca/en/permalink/descriptions10136

Part Of:	RG 12 Brandon and Area Photograph Collection
Creator:	Photographer: H.H. Allen
Description Level:	ltem
Series Number:	2
Item Number:	BAPC 2.24
GMD:	graphic
Date Range:	1922
Physical Description:	9.5" x 7.5" (b/w)
Material Details:	On matting
Physical Condition:	Some spotting on the image
History /	

Biographical:

The "flats" refers to the Assiniboine River floodplane from 18th Street to First Street on either side of the river. See p. 223 of G.F. Barker's Brandon: A City for a description of the 1922 flood.

Custodial History:

The photo was owned by Mrs. Wes Railton prior to its donation to the Archives.

Scope and Content:

Photograph contains an image of houses on the Assiboine floodplane (Brandon's "flats") submerged in flood-waters.

Name Access:	Brandon
	Assiniboine River
Subject Access:	northend
	floods
	natural phenomena
Storage Location:	BAPC oversize storage drawer





Brandon House No. 2 Cairn

http://archives.brandonu.ca/en/permalink/descriptions9873

Part Of:	RG 11 Lawrence Stuckey fonds
Creator:	L.A. Stuckey
Description Level:	ltem
Series Number:	3.1
Item Number:	1-2002.3.1NA7(1)
Accession Number:	1-2002
GMD:	graphic
Date Range:	July 10, 1961
Physical Description:	2 1/2" x 2 1/2"
Material Details:	Negative

Custodial History:

For custodial history see the collection level description of the Lawrence Stuckey collection.

Scope and Content:

Brandon House No. 2 Cairn

Notes:	[Cairn reads: "Brandon House No. 2 established on this site 10 A.M. Oct. 7 1828 by Chief Trader Francis Heron of the H.B. Co.; Abandoned 1832; This cairn Dedicated Oct. 7 1928; Erected by The Brandon Rotary Club" (P.E. 23/07/09).]
Name Access:	Brandon House
Subject Access:	monuments
	historical markers
	political geographic features
	trading posts
	Brandon Miscellaneous History
Repro Restriction:	The McKee Archives is the copyright holder for the Stuckey materials.
Storage Location:	Lawrence Stuckey collection

Images



Brandon House No. 2 Cairn http://archives.brandonu.ca/en/permalink/descriptions9874



Part Of:	RG 11 Lawrence Stuckey fonds
Creator:	L.A. Stuckey
Description Level:	ltem
Series Number:	3.1
Item Number:	1-2002.3.1NA7(2)
Accession Number:	1-2002
GMD:	graphic
Date Range:	July 10, 1961
Physical Description:	2 1/2" x 2 1/2"
Material Details:	Negative
Custodial History:	


For custodial history see the collection level description of the Lawrence Stuckey collection.

Scope and Content:

Brandon House No. 2 Cairn

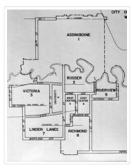
Notes:	[Cairn reads: "Brandon House No. 2 established on this site 10 A.M. Oct. 7 1828 by Chief Trader Francis Heron of the H.B. Co.; Abandoned 1832; This cairn Dedicated Oct. 7 1928; Erected by The Brandon Rotary Club" (P.E. 23/07/09).]
Name Access:	Brandon House
Subject Access:	monuments
	historical markers
	political geographic features
	trading posts
	Brandon Miscellaneous History
Repro Restriction:	The McKee Archives is the copyright holder for the Stuckey materials.
Storage Location:	Lawrence Stuckey collection

Images



Brandon Ward Map

http://archives.brandonu.ca/en/permalink/descriptions9872



Part Of:	RG 11 Lawrence Stuckey fonds
Description Level:	ltem
Series Number:	3.1
Item Number:	1-2002.3.1NA6
Accession Number:	1-2002
GMD:	graphic
Date Range:	1971
Physical Description:	3 1/2" x 5"
Material Details:	Negative
History /	
D	

Biographical:

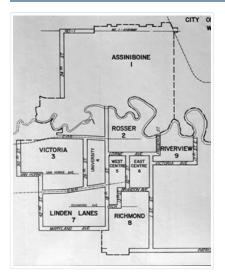
The City of Brandon (by decree of the Province) went to a ward system of government with the civic elections of October of 1971. Ten aldermen, who had to reside in their wards, were elected by the people of their wards. The Mayor was elected by the city at large. The previous committee system was abolished and individual aldermen henceforth had no specific responsibilities.

Custodial History:

For custodial history see the collection level description of the Lawrence Stuckey collection.

Scope and Content:

Brandon Ward Map	
Name Access:	Brandon Ward Map
Subject Access:	politics
	political geographic features
	cities
	districts
	Brandon Miscellaneous History
Repro Restriction:	The McKee Archives is the copyright holder for the Stuckey materials.
Storage Location:	Lawrence Stuckey collection





Bridge guard, Rivers, Manitoba

http://archives.brandonu.ca/en/permalink/descriptions10428

Part Of:	RG 11 Lawrence Stuckey fonds
Creator:	L.A. Stuckey
Description Level:	ltem
Series Number:	3.3
Item Number:	1-2002.3.3.CNR[137]
Accession Number:	1-2002
GMD:	graphic
Date Range:	May 5, 1940
Physical Description:	2.5" x 4.5" (b/w)
Material Details:	Negative
History /	
Biographical:	

Stuckey's notes: collection of George H. Harris, Winnipeg, Manitoba.

Custodial History:

For custodial history see the collection level description of the Lawrence Stuckey collection.

Scope and Content:

Image of bridge guard at Rivers, Manitoba, taken along the CNR mainline, Rivers substation.

Notes:	From the collection of George H. Harris, Winnipeg, Manitoba.
Name Access:	CNR
	Rivers, Manitoba
Subject Access:	railways
	towns
	geographic features
	bridges
Repro Restriction:	The McKee Archives is the copyright holder of the Stuckey materials.
Storage Location:	Lawrence Stuckey collection





C. J. Barnes fonds

http://archives.brandonu.ca/en/permalink/descriptions4808

Part Of:	RG 5 Western Manitoba Manuscript Collection
Description Level:	Collection
Accession Number:	20-1997
GMD:	textual records
Date Range:	ca. 1962
Physical Description:	2 cm

History /

Biographical:

C. J. Barnes was born in Brandon, Manitoba in February 1884. His parents were native Nova Scotians who arrived in Brandon in the early 1880s. In 1884, the family settled on a homestead near the present town of Lauder. This homestead was sold in 1899, and the family moved to farm in the district of Medora. C. J. Barnes took over the operation of this farm in the early 1900s. He farmed until 1924. Barnes was educated in schools in the Truro School District and the village of Lauder. He was active in the original Territorial Grain Growers' Association.

Custodial History:

This fonds was accessioned by the McKee archives in 1997. Prior custodial history is unknown.

Scope and Content:

Fonds contains a pamphlet written and published by C.J. Barnes titled Seventy Years in Southwestern Manitoba. The pamphlet contains an account of life in rural southwestern Manitoba from the 1880s through to the 1940s. The pamphlet is based on a variety of sources including diaries written by Mr. Barnes' father. Fonds also includes some hand-drawn maps not included in the published version of the pamphlet, as well as four letters c.1962, between C.J. Barnes and Rev. Robert Harvey in his capacity as a columnist for the Brandon Sun.

Notes:	CAIN No. 202605
Subject Access:	Rev. Robert Harvey
	Lauder
	Medora
	Deloraine
	Southwestern Manitoba
	Agriculture
	Boundary Commission Trails
Storage Location:	1997 accessions
Storage Range:	1997 accessions



Construction of Great Northern (BS&HB) Railway Bridge at Bunclody - Grade

nds

http://archives.brandonu.ca/en/permalink/descriptions9977

Part Of:	RG 11 Lawrence Stuckey for
Description Level:	ltem
Series Number:	3.1
Item Number:	1-2002.3.1PE1

Accession Number:	1-2002
GMD:	graphic
Date Range:	[1905 or 1906]
Physical Description:	3 1/2" x 5"
Material Details:	Negative
History /	

Biographical:

According to Stuckey and Bain (1996), "The Brandon, Saskatchewan & Hudson's Bay Railway was built and operated as a totally owned subsidiary of the Great Northern Railway. Construction commenced in late 1905 and by the end of 1905, less than a mile of track had been laid north of the boundary at St. John. In 1906, the remaining 68.6 miles to Brandon were laid and service commenced that year. During the Depression of the 1930s, traffic declined significantly and the entire branch was abandoned in 1936. Over much of the branch's length, the ties and rails were laid on the prairie without ballast and today little remains of the line apart from traces where there were cuts and bridges." (p. 18)

Stuckey, L. A., & Bain, D. M. (1996). The Great Northern and Northern Pacific railways in Canada. Calgary, Alberta: British Railway Modellers of North America.

Custodial History:

For custodial history see the collection level description of the Lawrence Stuckey collection.

Scope and Content:

View of the Great Northern (BS&HB) Railway building a grade [to their bridge] at Bunclody, Manitoba.

Notes:	[This railway bridge crossed the Souris River. P.E.]
	From the collection of Gilford Copeland of Bunclody, Manitoba
	Copy negative LAS.
Name Access:	Construction of Great Northern (BS&HB) Railway
	Brandon, Saskatchewan & Hudson's Bay Railway
	Great Northern Railway
Subject Access:	railroads
	railways
	manmade geographic features
	construction
	construction of bridges
	bridges
	Great Northern Railway from Church's Ferry ND to Brandon MB
Repro Restriction:	The McKee Archives is the copyright holder for the Stuckey materials.
Storage Location:	Lawrence Stuckey collection





Construction of Great Northern (BS&HB) Railway Bridge at Bunclody - Grading Station

http://archives.brandonu.ca/en/permalink/descriptions9978

Part Of:	RG 11 Lawrence Stuckey fonds
Description Level:	ltem
Series Number:	3.1
Item Number:	1-2002.3.1PE2
Accession Number:	1-2002
GMD:	graphic
Date Range:	[1905 or 1906]
Physical Description:	3 1/2" x 5"
Material Details:	Negative
History /	

Biographical:

According to Stuckey and Bain (1996), "The Brandon, Saskatchewan & Hudson's Bay Railway was built and operated as a totally owned subsidiary of the Great Northern Railway. Construction commenced in late 1905 and by the end of 1905, less than a mile of track had been laid north of the boundary at St. John. In 1906, the remaining 68.6 miles to Brandon were laid and service commenced that year. During the Depression of the 1930s, traffic declined significantly and the entire branch was abandoned in 1936. Over much of the branch's length, the ties and rails were laid on the prairie without ballast and today little remains of the line apart from traces where there were cuts and bridges." (p. 18)

Stuckey, L. A., & Bain, D. M. (1996). The Great Northern and Northern Pacific railways in Canada. Calgary, Alberta: British Railway Modellers of North America.

Custodial History:

For custodial history see the collection level description of the Lawrence Stuckey collection.

Scope and Content:

View of the Great Northern (BS&HB) Railway building a grade [to their bridge] at Bunclody, Manitoba.

Notes:	Grading station site
	From the collection of Gilford Copeland of Bunclody, Manitoba
	Copy negative LAS.
Name Access:	Construction of Great Northern (BS&HB) Railway
	Brandon, Saskatchewan & Hudson's Bay Railway
	Great Northern Railway
Subject Access:	railroads
	railways
	manmade geographic features
	construction
	construction of bridges
	bridges
	Great Northern Railway from Church's Ferry ND to Brandon MB
Repro Restriction:	The McKee Archives is the copyright holder for the Stuckey materials.

Storage Location: Lawr





Construction of Second First Street Bridge

http://archives.brandonu.ca/en/permalink/descriptions9152

Part Of:	RG 11 Lawrence Stuckey fonds
Description Level:	ltem
Series Number:	3.1
Item Number:	1-2002.3.1BA1
Accession Number:	1-2002
GMD:	graphic
Date Range:	[1908 or 1909]
Physical Description:	3 1/2" x 5"
Material Details:	Negative
Custodial History:	

For custodial history see the collection level description of the Lawrence Stuckey collection. Scope and Content:

Construction of Second First Street Bridge

Name Access:	Construction of Second First Street Bridge
Subject Access:	manmade geographic features
	construction
	construction of bridges
	bridges
	Brandon Second First-Street Bridge
Repro Restriction:	The McKee Archives is the copyright holder for the Stuckey materials.
Storage Location:	Lawrence Stuckey collection





Construction of third First Street bridge

http://archives.brandonu.ca/en/permalink/descriptions9161

Part Of:	RG 11 Lawrence Stuckey fonds
Creator:	L.A. Stuckey
Description Level:	ltem
Series Number:	3.1
Item Number:	1-2002.3.1BB1(1)
Accession Number:	1-2002
GMD:	graphic
Date Range:	June 11, 1972
Physical Description:	2 1/2" x 2 1/2"
Material Details:	Negative

Custodial History:

For custodial history see the collection level description of the Lawrence Stuckey collection.

Scope and Content:

Third First Street bridge under construction

Construction of Third First Street Bridge
manmade geographic features
bridges
construction
construction of bridges
Brandon Third First-Street Bridge
The McKee Archives is the copyright holder for the Stuckey materials.
Lawrence Stuckey collection

Arrangement:

[Mr. Stuckey put 5 negatives in the same envelope. We have separated them and numbered them BB1(1) through BB1(5); He also included 5 prints which, intentionally or not, present images that are reversed (backwards). We present these images as he did, numbered BB1(1a) through BB1(5a), and have placed them in separate envelopes.]





Construction of third First Street bridge

http://archives.brandonu.ca/en/permalink/descriptions9162

Part Of:	RG 11 Lawrence Stuckey
Creator:	L.A. Stuckey
Description Level:	ltem
Series Number:	3.1
ltem Number:	1-2002.3.1BB1(1a)
Accession Number:	1-2002
GMD:	graphic
Date Range:	June 11, 1972
Physical Description:	2 1/2" x 2 1/2"
Material Details:	Photograph

Custodial History:

For custodial history see the collection level description of the Lawrence Stuckey collection.

fonds

Scope and Content:

Third First Street bridge under construction (reversed/backwards image).

Construction of Third First Street Bridge
manmade geographic features
bridges
construction
construction of bridges
Brandon Third First-Street Bridge
The McKee Archives is the copyright holder for the Stuckey materials.
Lawrence Stuckey collection

Arrangement:

[Mr. Stuckey put 5 negatives in the same envelope. We have separated them and numbered them BB1(1) through BB1(5); He also included 5 prints which, intentionally or not, present images that are reversed (backwards). We present these images as he did, numbered BB1(1a) through BB1(5a), and have placed them in separate envelopes.]

