

# S. J. McKee Archives



### 8th Street and Rosser Avenue intersection

http://archives.brandonu.ca/en/permalink/descriptions13701

Part Of: Fred McGuinness collection

Description Level: Item
Series Number: McG 9
Item Number: 20-2009.11
Accession Number: 20-2009

GMD: graphic
Date Range: [1906]

Physical Description: 6.5" x 4.25" (b/w)

Material Details: on matting

Physical Condition: Photograph is scratched and has been glued to a backing board that has

warped over time

Scope and Content:

Photograph shows street view of intersection of the 000 block of 8th Street and Rosser Avenue. Horse and buggies are travelling on both roads. Businesses on the east side of 8th Street from Pacific to Rosser Avenues are clearly visible and include: a Lunch Room (likely Aagaard's Lunch Counter), the Hotel Imperial Annex, Liverpool House (a boarding house), R.S. Thompson and Company Real Estate Office (Land Office), a barber shop (likely J. Coulter's), Frank Gowen photography studio, and Fleming's Drug Store. A possible street fair is in progress on Rosser Avenue. One man is surrounded by a crowd adjacent to the Fleming Block, another man stands on a soap box in the middle of the intersection, while a third man is standing behind a booth. Building construction appears to be happening on the west corner of 7th Street and Rosser Avenue.

Notes: Writing on the front of the photograph matting reads: 296. One

photograph (20-2009.12) is glued above and two others are glued on the

reverse side. Page appears to be from a photo album.

Name Access: Fleming Block

Fleming's Drug Store

Frank Gowen Photographer

Liverpool House

Hotel Imperial Annex

8th Street

Rosser Avenue

Aagaard's

R.S. Thompson 8th Street Bridge

Subject Access: Street scene

Transportation downtown

storefronts

store exteriors

hotels

boarding houses barber shops restaurants druggists

photographers

bridge horses dogs

land agents

Storage Location: RG 5 photograph storage drawer 2 (hanging photos)

### **Images**





### 8th Street and Rosser Avenue intersection

http://archives.brandonu.ca/en/permalink/descriptions13768

Part Of: Fred McGuinness collection

Description Level: Item
Series Number: McG 9

Item Number:20-2009.79Accession Number:20-2009GMD:graphicDate Range:[1906]

Physical Description: 4.25" x 3.25" (b/w)

Material Details: on matting

Physical Condition: Photograph is scratched and has been glued to a backing board that has

warped over time

#### Scope and Content:

Photograph shows street view of the northeast intersection of the 000 block of 8th Street and Rosser Avenue. Horse and buggies are parked along the east side of 8th Street. Businesses on the east side of 8th Street from Pacific to Rosser Avenues are clearly visible and include: a Lunch Room (likely Aagaard's Lunch Counter), the Hotel Imperial Annex, Liverpool House (a boarding house), R.S. Thompson and Company Real Estate Office (Land Office), a barber shop (likely J. Coulter's), Frank Gowen photography studio, and Fleming's Drug Store. A possible street fair is in progress on Rosser Avenue. One man is standing on a soap box and is surrounded by a crowd in the middle of 8th Street. Another man can be seen standing behind a booth on the northwest street corner. Building construction appears to be happening on the west corner of 8th Street and Rosser Avenue.

Notes: Writing on the front of the photograph matting reads: 297. One

photograph (20-2009.80) is glued below the photograph. Another photograph is glued on the reverse side. Page appears to be from a

photo album.

Name Access: Fleming Block

Fleming's Drug Store

Frank Gowen Photographer

Liverpool House

Hotel Imperial Annex

8th Street

Rosser Avenue

Aagaard's

R.S. Thompson

8th Street Bridge

Subject Access: Street scene

Transportation

downtown

storefronts

store exteriors

hotels

boarding houses

barber shops

restaurants

druggists

photographers

bridge

horses

dogs

buggies

Storage Location: RG 5 photograph storage drawer 2 (hanging photos)

#### **Images**





# 9th Street aerial view facing south, Brandon, Manitoba

http://archives.brandonu.ca/en/permalink/descriptions8419

Part Of: Joseph H. Hughes collection
Creator: Photographer: Jerrett Photo

Description Level: Item

Series Number: 3-1997.1

Item Number: 3-1997.1.41

Accession Number: 3-1997

GMD: graphic

Date Range: c. 1940

Physical Description: 5.5" x 3.5" (b/w)

Material Details: postcard

Physical Condition: good

Scope and Content:

Postcard shows an aerial view of 9th Street facing south in Brandon, Manitoba. Visible businesses and landmarks include: Beaubier Hotel, YMCA/police station, the original CKX Radio station towers on 8th Street (est. 1928 - moved 1940), the old City Hall, Prince Edward Hotel, and the original Manitoba Power commission smokestack on 10th Street.

Notes: Writing on the front of the photograph reads: Brandon, Man., Jerrett

Photo. This photograph shows a rare view of the 800-block between

Rosser and Princess Avenues.

Name Access: Beaubier Hotel

City Hall CKX

Prince Edward Hotel

Manitoba Power Company

Subject Access: downtowns

street scenes

Brandon business buildings & facilities before 1940

aerial views

building exteriors

Storage Location: RG 5 photograph storage drawer

#### **Images**





# 9th street south from Pacific avenue

http://archives.brandonu.ca/en/permalink/descriptions6446

Part Of: Alf Fowler collection
Creator: Davidson & Gowen

Description Level: Item

Item Number:6-1999.21Accession Number:6-1999GMD:graphicDate Range:ca. 1911Physical Description:9" x 7" (b/w)

Custodial History:

See fonds level description of the Alf Fowler collection for custodial history.


Scope and Content:

Photo was taking from Pacific Avenue looking south down 9th Street. Visible in the photo are the Grand View Hotel and A.E. McKenzie Seeds Ltd.

Storage Range: RG 5 Western Manitoba Manuscript collection - photograph storage

drawer

### **Images**





### 10th street south from Pacific avenue

http://archives.brandonu.ca/en/permalink/descriptions6428

Part Of: Alf Fowler collection
Creator: Davidson & Gowen

Description Level: Item

Item Number:6-1999.3Accession Number:6-1999GMD:graphicDate Range:ca. 1911Physical Description:9" x 7" (b/w)

Custodial History:

See fonds level description of the Alf Fowler collection for custodial history.

Scope and Content:

Photo was taken of 10th Street from Pacific Avenue looking sourth. Visible businesses include: the Cecil Hotel; the Canadian Bank of Commerce; Campbell and Campbell; and the Bank of British North America

Storage Range: RG 5 Western Manitoba Manuscript collection - photograph storage

drawer

### **Images**





# 18th International Rally - Wally Byam Caravan Club International

http://archives.brandonu.ca/en/permalink/descriptions10195

Part Of: RG 12 Brandon and Area Photograph Collection

Description Level: Item
Series Number: 6

Item Number:BAPC 6.1GMD:graphicDate Range:1975

Publication: Printed by Leech Printing Ltd., Brandon, MB

Physical Description: 8.5" x 11" (b/w)

Scope and Content:

Aerial photograph of the 18th International Rally of the Wally Byam Caravan Club International

held in Brandon, MB at the Keystone Centre.

Name Access: Wally Byam Caravan Club International

Keystone Centre

Subject Access: touring

aerial photographs

Storage Location: BAPC photograph drawer

#### **Images**





### A.E. McKenzie Seed Co. Ltd. fonds

http://archives.brandonu.ca/en/permalink/descriptions4309

Part Of: RG 3 A.E. McKenzie Company fonds

Description Level: Fonds

GMD: multiple media

Date Range: 1887-1996; predominantly 1910-1974

Physical Description: 7.47 m of textual records

500 photographs

History / Biographical:

The A.E. McKenzie Seed Co. Ltd. originated with the McKenzie family Flour, Grain and Seed business, started by F. B. McKenzie in the early 1880's. When F. B. McKenzie passed away in

1896, his son, Albert Edward McKenzie, assumed control of the company, and renamed it The Brandon Seed House. With its main office and plant in Brandon, Manitoba, the company specialized in the production and sale of field seeds and service exclusively to seed buyers in the prairie provinces and British Columbia. In later years, a complete line of products including garden seeds, lawn grass, and other allied lines was developed for sale across Canada.

In 1906, the company underwent a change of name when A. E. delete determined that the growth of the country demanded a larger seed institute than could be managed by one man. As a result, the company was incorporated under provincial statutes and the federal Joint Stock Companies Act as A. E. McKenzie Seed Co. Ltd., and new personnel were hired.

Under the Joint Stock Companies Act, A.E. McKenzie Seed Co. Ltd. was required to elect a Board of Directors of not less than three, and not more than nine individuals. Only shareholders of the company were eligible for election, and election was to take place yearly with each shareholder entitled to as many votes as shares owned in the company. The Act also dictated that the directors were, from time to time, to elect from among themselves, a president of the company. They were also able to appoint and remove all other officers of the company and to create company by-laws. The directors were not obliged to pay any dividend on shares if the company should became insolvent. Under the Act, the stock of the company was deemed a personal estate and was only transferable as such. In addition, the company could acquire, hold, and transfer real estate, and was required to submit annual statements.

A. E. McKenzie was elected President of the newly constituted company. For the memaninder of his natural life he remained in this position and supervised the operation of the company. S. A. Bradford, who was given responsibility for various company departments, filled the position of General Manager. H. L. Patmore became the Vice-President, overseeing the nursery business, while W. A. McCracken was put in charge of the warehouse stock, and shipping department. McCracken also supervised the mail order department.

The Company was intially comprised of three divisions: The Brandon Seed House, Brandon Nurseries, and Brandon Greenhouses. Each division was registered under Dominion Patents. Later, the company was divided into Retail Mail Order, Wholesale and Commission Packet Trade divisions. It also undertook some export business.

By registering the divisions of the company under under federal legislation affecting trademarks and industrial designs, McKenzie and the Board, were able to register both the company's trademarks and to protect the company's industrial techniques. Thet company could thus patent the methods and processes of its operations so that no other individual or business could duplicate them.

Located at 30 9th Street, the head office and plant of A.E. McKenzie Seed Co. Ltd. housed all the facilities and staff of the company, with the exception of the regional sales offices and warehouses. The business of the A. E. McKenzie Co. Ltd. was conducted from a frame warehouse until the current McKenzie building was constructed on the same site after a fire destroyed the original premises. Designed by architect Thomas Sinclair, and built by the Brandon Construction Company, the new building opened in 1911. In time, The A. E. McKenzie Co. Ltd. came to be known as Western Canada's Greatest Seed House.

During the 1930's, before a new building was erected in 1945, the A. E. McKenzie Co. occupied space at five different locations in Brandon, including the Massey Harris Building, the International Harvester Building and the Security Building. The last of these premises was destroyed by fire in 1972. As a result of its proximity to the Security Building, the main McKenzie Building also suffered heavy fire and water damage. A. E. McKenzie Co. Ltd. also utilized a warehouse on the north side of Pacific Avenue alongside the Canadian Pacific Railway tracks between 5th and 6th streets. This building and its contents were destroyed by fire (1946). In May of 1949, the company purchased and erected a Quonset structure on the west side of 15th Street between Rosser and Pacific Avenues.

In 1908, the first branch of the A. E. McKenzie Seed Co. Ltd. was established at Calgary. In the following sixteen years, additional branches were established in Edmonton and Saskatoon (1923), Moose Jaw, Toronto (1934) and Winnipeg (1935). Both the Edmonton and Saskatoon branches were seasonal, operating for a four-month period, March to June inclusive. Business in the Maritime Provinces of Prince Edward Island, Nova Scotia and New Brunswick further extended the company's operations by the mid 1940's. In 1946, the company purchased property in Gilbert Plains, Manitoba, 120 miles north of Brandon. This purchase enabled the company to handle larger quantities of Sweet Clover, a popular crop that was grown in the surrounding area. Additional offices were opened in Vancouver and Quebec City in rented premises by the early 1960's.

In the years 1944-1945, the McKenzie Foundation was created. Through the Foundation, arrangements were put in place to transfer shares of the company to the Manitoba Government for the benefit of higher education, specifically Brandon College. In return for this gift, which included 90% of all capital resources of the company together with all of the income earned each year, except for the amount retained annually to ensure sufficient operating capital, the A.E. McKenzie Co. Ltd. received exemption from paying Corporate Tax.

Prior to the establishment of the McKenzie Foundation, in 1945, the National Trust for the benefit of the College held the shares of McKenzie Seeds. On April 7, 1945 the Manitoba Legislature passed legislation whereby A. E. McKenzie retained effective management control of his company, but 1031 shares out of 1145 issued shares were gifted to the Provincial Government. In return, the government agreed that all financial benefits from the shares would go to Brandon College through the A. E. McKenzie Foundation. When Mr. McKenzie passed away in 1964, the primary responsibility of appointing the Board of Directors for McKenzie Seeds passed to the Provincial government.

The remaining 114 shares of the Company were turned over to the Crown on July 16, 1975 in accordance with an agreement between Brandon University, A. E. McKenzie Co. Ltd. and the Manitoba government. The same agreement also turned the McKenzie Foundation over to Brandon University. Therefore, since 1975 the crown has held all shares of the McKenzie Co. through the Province of Manitoba.

A.E. McKenzie died on September 25, 1964 at the age of 94 and was succeeded as President of the company by J. Lasby Lowes. When Mr. Lowes retired in 1968, A. R. Swanson was appointed by the government to fill the position and was responsible for all operations of the company under a Board of Directors comprised mainly of appointees of the government. It has proven impossible to establish a complete list of those individuals who held the positions of President/General Manager of McKenzie Seeds after 1964. A partial account is as follows: Anthony J. Maruca became President of A. E. McKenzie Co. Ltd. in 1972. In 1975, the Board of Directors appointed William Moore General Manager, creating a new position to relieve the President of the company from management of plant operations. At the same time, Pat Kelleher was named new interim President. Following the resignation of Kelleher, William Moore assumed the role of President as well. Moore left the company in the early 1980s. He was later convicted of criminal misconduct as President of the company. Keith Guelpa became President/General Manager in the mid 1980's; Raymond West was his successor.

Beginning in 1969, the A. E. McKenzie Seed Co. Ltd. began phasing out the Field Seed division of their company, including business related to forage crops and cereals. Seed cleaning equipment located in Brandon and and the company's Calgary and Toronto cleaning plants was sold. The Company concentration its resources on the production and sale of vegetable and flower seeds, and lawn and turf grasses. It acted as a wholesaler and conducted business through chain stores, grocery, hardware and general stores.

Late in 1971, A. E. McKenzie Co. Ltd. purchased its largest competition in packaged seeds -

acquisition the company changed its name to A. E. McKenzie Co. - Steele Briggs Seeds, in order to benefit from the favorable reputation held by Steele Briggs Seeds across Canada. In the early 1970s, the acquisition of Brett-Young Seeds Ltd., a Winnipeg company that dealt exclusively in the production and sale of field seed, brought the A. E. McKenzie Co. back into the field seed market.

In 1994 the Manitoba Government sold the A.E. McKenzie Seed Co. Ltd. to Regal Greetings and Gifts, Canada's largest non-retail mail-order catalogue company, which is owned by MDC Corporation of Toronto.

In 2001, McKenzie Seeds is Canada's leading supplier of packaged seeds and related gardening products. It is divided into a Retail Consumer Products division which features well known seed brands including McKenzie Seeds, Pike Seeds and Thompson & Morgan Seeds from England. As well, this division also carries a complete range of lawn seeds and perishables. It also continues to ship the seed racks invented by A.E. McKenzie to numerous retail stores. The second division, Direct Mail, consists of the McFayden and McConnell catalogues which reach over 500,000 Canadian homes each year.

#### Custodial History:

Following the sale of the A.E. McKenzie Seed Co. Ltd. to Regal Greetings and Gifts, the records of McKenzie Seeds and its subsidiaries were retained in the McKenzie Plant on 9th Street. In April of 1997, the records were transferred to the McKee Archives at Brandon University. Because the company was a crown corporation, the records of McKenzie Seeds belonged to the Province of Manitoba and might have been placed in the Provincial Archives. However, Provincial Archivist Gordon Dodds permitted the retention of the records in Brandon at the S. J. McKee Archives. The minutes of the Board of Directors, previously transferred to the Provincial Archives, remain in Winnipeg. Until 1960 these minutes, by-laws of the Company, and the letters patent of incorporation (April 7, 1906) were in the possession of the Company's lawyers, Johnson, Garson, Forrester, Davidson, & Steen.

#### Scope and Content:

The fonds consists of textual records, photographs and artifacts from A.E. McKenzie Seed Co. Ltd. The textual records include minutes, documents, financial records, administrative records, by-laws, legal records, catalogues, sales literature, seed packets, newspaper clippings, appraisals, publications, scrapbooks and miscellaneous sections.

In addition, some of the records within the fonds relate to the operations of McKenzie subsidiaries -- Brett-Young Seeds, Steele-Briggs Seeds, Pike & Co. and McFayden Seeds -- and various properties owned by McKenzie Seeds.

Fonds contains approximately 500 photographs. These depict the operations and employees of McKenzie Seeds and the seed industry in general. Artifacts contained in the fonds include blueprints, newspaper clippings, copper printing plates, seed bags and plaques.

Fonds also includes an artificially created series of records dealing with Brandon College Inc., the A.E. McKenzie Foundation, the Brandon Allied Arts Council and the Brandon Board of Trade. These records stand outside the provenance of the McKenzie Seed Co.

Of particular interest within the textual records are the transcripts of various features of the company's history as dictated, researched and recalled by its second President/General Manager, J. Lasby Lowes. The fonds also contains a collection of company catalogue which is almost complete. Outside of the seed industry, the records dealing with both Brandon College Inc. and the McKenzie Foundation are significant records relating to the history of Brandon College/University and the City of Brandon.

Notes: Description written by Christy Henry (2001).

Name Access: A.E. McKenzie

J. Lasby Lowes Irene Cullen Joseph Airey Alan R. Mundie

Sandy Black

Brett-Young Seeds/Sabetha

McFayden Seeds

Steele-Briggs Seed Co

Pike & Co

Davidson & Gowen
Davidson Studio
Frank Gowen

Dean Photo Service

Jerrett's Photo-Art Studio/Jerrett's Photo Service

Crawford Drug Store Leech Printing Ltd

Eastman Photographic Materials Ltd

Subject Access: Seed Industry

Seed Catalogues
Brandon Business
Seed Photographs

Brandon Photographs

Seed Packets

Agriculture

Women Workers Labour Relations A.E. McKenzie

J. Lasby Lowes A.R. Swanson

William Moore

Anthony J. Maruca

Pat Kelleher

Keith Guelpa Raymond West

**Brett-Young Seeds** 

Sabetha

Steele Briggs Seed Co

Pike & Co

McFayden Seeds

Seed Marketing Co

Brandon Board of Trade

Brandon Allied Arts Council

McKenzie Foundation

Regal Greetings and Gifts

Repro Restriction: Because the A.E. McKenzie Seed Co. Ltd. was a crown corporation, the

records in the fonds are subject to the Freedom of Information and

Protection of Privacy Act (FIPPA).

Storage Location: RG 3 A.E. McKenzie Company fonds

Related Material: Additional records regarding A.E. McKenzie Seed Co. Ltd. are housed

at the Provincial Archives of Manitoba. In order to gain access to these

records it is necessary to contact the Archives of Manitoba.

#### Arrangement:

#### RG 3 A.E. McKenzie Seed Co. Ltd. Fonds

#### McS 1 Board of Directors

- 1.1 Documents
- 1.2 Minutes/Meetings
- 1.3 Management Consultant Reports
- 1.4 Miscellaneous
- 1.5 Financial Records

#### McS 2 Office of the President/General Manager

- 2.1 A.E. McKenzie
- 2.2 J. Lasby Lowes
- 2.3 Comptroller
- 2.4 Properties
- 2.5 Marketing
- 2.6 Reference Library
- 2.7 Miscellaneous Publications/Correspondence

#### McS 3 Acquisitions

- 3.1 Brett-Young Seeds/Sabetha
- 3.2 Steele-Briggs Seed Co.
- 3.3 Pike & Co.
- 3.4 McFayden Seeds

#### McS 4 Seed Marketing Co.

#### McS 5 Photographs

- 5.1 McKenzie Seed Co. Ltd. Executives
- 5.2 Construction at McKenzie Seed Co. Brandon (two files)
- 5.3 Exterior Photographs of the A. E. McKenzie Co. Building
- 5.4 McKenzie Seed Co. Plant Operations and Workers (2 files)
- 5.5 McKenzie Seed Co. Equipment and Plant Head Office 1983
- 5.6 McKenzie Seed Co. Field Operations and Workers
- 5.7 McKenzie Seed Co. Strike 1944
- 5.8 Fires at McKenzie Seed Co. 1910, 1945, 1972
- 5.9 McKenzie Seed Co. Centennial Exhibition 1996
- 5.10 Miscellaneous McKenzie Seed Co. Photographs
- 5.11 People Connected to McKenzie Seed Co.
- 5.12 Princess Anne's Visit to McKenzie Seed Co. 1982
- 5.13 Onion Set Production Book
- 5.14 Irene Cullen Photographs McKenzie Seeds Employee Photos
- 5.15 Josiph Airey Photographs McKenzie Product Photos
- 5.16 Alan R. Mundie Seed Production Photographs
- 5.17 Steele Robertson/Steele Briggs Seeds Photographs
- 5.18 Seed Packet Display Units Photographs
- 5.19 Product Photographs
- 5.20 Parade Photographs
- 5.21 Oversized Photographs

5.21.1 Drawer #1: Executive Photographs

5.21.2 Drawer #2: Office and Equipment/Plant Photographs

5.21.3 Drawer #3: Miscellaneous Oversized Photographs

5.21.4 Drawer #4: Artifacts

McS 6 Miscellaneous

6.1 Centennial Exhibition

6.2 Miscellaneous Publications

6.3 Scrapbooks

MG 1 A.E. McKenzie Fonds

1.1 Brandon College Inc.

1.2 McKenzie Foundation

1.3 Brandon Allied Arts Council

1.4 Brandon Board of Trade

1.5 Miscellaneous



# Aerial view: Brandon College

http://archives.brandonu.ca/en/permalink/descriptions594

Part Of: Brandon University Photograph collection

Description Level: Item
Series Number: 2.1

Item Number:BUPC 2.1.2GMD:graphicDate Range:[fall 1964?]Physical Description:5" x 4" (b/w)

Scope and Content:

Brandon College looking south from 19th Street. Photograph was taken after Flora Cowan Hall was built but before construction of the Education Building.

Subject Access: aerial photographs

campus photographs campus buildings Brandon streets

#### **Images**





# Aerial view: Brandon College from 23rd Street

http://archives.brandonu.ca/en/permalink/descriptions602

Part Of: Brandon University Photograph collection

Description Level: Item
Series Number: 2.1

Item Number: BUPC 2.1.9

GMD: graphic

Date Pance: [1963-1966]

Date Range: [1963-1966]
Physical Description: 5" x 4" (b/w)


Scope and Content:

Image is looking east northeast from approximately the 300 block of 23rd Street between Lorne and Louise Avenues. Photograph shows the Brandon College campus after the opening of the original Music Building in 1963, but before the construction of the Education Building in 1966. A number of house on the 300 blocks of 22nd and 21st Streets are visible in the foreground, with the A.E. McKenzie Seed Co., the Prince Edward Hotel and various grain elevators on the horizon.

Subject Access: aerial photographs

campus photographs campus buildings Brandon streets Grain elevators

### **Images**





# Aerial view - Brandon College looking southwest

http://archives.brandonu.ca/en/permalink/descriptions601

Part Of: Brandon University Photograph collection

Description Level: Item
Series Number: 2.1

Item Number: BUPC 2.1.8
GMD: graphic
Pate Pages: [1063 1066]

Date Range: [1963-1966]
Physical Description: 5" x 4" (b/w)

Scope and Content:

Image shows the Brandon College campus from 17th Street looking southwest. The photo was taken after the completion of the original Music Building in 1963, but construction of the Education Building. Also visible are a number of properties on the 200 block of 18th Street and the 200 block of 20th Street.

Subject Access: aerial photographs

campus photographs campus buildings Brandon streets

#### **Images**





http://archives.brandonu.ca/en/permalink/descriptions7989

Part Of: Brandon University Photograph collection

Creator: Photograph commissioned by Brandon University and taken by Yourview

Aerial Scenics Ltd.

Description Level: Item
Series Number: 2.1

Item Number: BUPC 2.1.55

GMD: graphic

Date Range: c. 2000

Physical Description: 6" x 4" (colour)

Scope and Content:

View is southwest from approximately 16th Street between Princess and Rosser Avenues. Photograph shows the Brandon University campus, as well as surrounding residential blocks, including Flemming, J.R. Reid and Vincent Massey schools.

Subject Access: aerial photographs

campus photographs
campus buildings
Brandon streets

#### **Images**





http://archives.brandonu.ca/en/permalink/descriptions7990

Part Of: Brandon University Photograph collection

Creator: Photograph commissioned by Brandon University and taken by Yourview

Aerial Scenics Ltd.

Description Level: Item
Series Number: 2.1

Item Number: BUPC 2.1.56

GMD: graphic Date Range: c. 2000

Physical Description: 6" x 4" (colour)

Scope and Content:

View is west southwest from approximatley 16th Street between Princess and Lorne Avenues. Photograph shows the Brandon University campus, as well as surrounding residential blocks between 16th and 23rd Streets, Princess and Louise Avenues..

Subject Access: aerial photographs

campus photographs campus buildings Brandon streets

#### **Images**





http://archives.brandonu.ca/en/permalink/descriptions7991

Part Of: Brandon University Photograph collection

Creator: Photograph commissioned by Brandon University and taken by Yourview

Aerial Scenics Ltd.

Description Level: Item
Series Number: 2.1

Item Number: BUPC 2.1.57

GMD: graphic

Date Range: c. 2000

Physical Description: 6" x 4" (colour)

Scope and Content:

View is west from approximatley 17th Street between Lorne and Louise Avenues. Photograph shows a portion of the Brandon University campus (excluding the Education Building and anything north of it), as well as surrounding residential blocks from approximatley 17th Street to 22nd Street.

Subject Access: aerial photographs

campus photographs campus buildings Brandon streets

#### **Images**





http://archives.brandonu.ca/en/permalink/descriptions7992

Part Of: Brandon University Photograph collection

Description Level: Item
Series Number: 2.1

Item Number: BUPC 2.1.58

GMD: graphic Date Range: c. 1990

Physical Description: 5" x 3.5" (colour)

Scope and Content:

View is west northwest from approximatley 16th Street and Louise Avenue. Photograph shows the Brandon University campus, prior to the Library Extension, and a large portion of the city to the west of the campus.

Subject Access: aerial photographs

campus photographs campus buildings Brandon streets

### **Images**





http://archives.brandonu.ca/en/permalink/descriptions7993

Part Of: Brandon University Photograph collection

Description Level: Item
Series Number: 2.1

Item Number: BUPC 2.1.59

GMD: graphic Date Range: c. 1990

Physical Description: 5" x 3.5" (colour)

Scope and Content:

View is northwest from approximatley 16th Street and Louise Avenue. Photograph shows the Brandon University campus, prior to the Library Extension, and a large portion of the city to the west of the campus.

Subject Access: aerial photographs

campus photographs campus buildings Brandon streets



http://archives.brandonu.ca/en/permalink/descriptions2576

Part Of: Brandon University Photograph Collection

Description Level: Item
Series Number: 9

Item Number: BUPC 9.36 GMD: graphic

Date Range: September 21, 1999

Physical Description: 11" x 14" (colour)

History / Biographical:

The photograph was taken for the Centennial of Brandon College/University.

Scope and Content:

Aerial photograph taken looking southwest from approximately the northeast corner of Princess Avenue and 17th Street. The entire campus, as well as a number of residential streets are visible.

Notes: Negative is located with the photograph

Subject Access: campus buildings

aerial photographs aerial photography

aerial views cityscapes

Storage Range: Oversized drawer 4

### **Images**





# Aerial view of 10th Street facing south from Princess Avenue

http://archives.brandonu.ca/en/permalink/descriptions8420

Part Of: Joseph H. Hughes collection
Creator: Photographer: Jerrett Photo

Description Level: Item
Series Number: 3-1997.1
Item Number: 3-1997.1.42

Accession Number: 3-1997
GMD: graphic
Date Range: c.1940

Physical Description: 5.5" x 3.5" (b/w)

Material Details: postcard

Physical Condition: Red ink stain is on the front right corner of postcard

Scope and Content:

Photograph shows 10th Street facing south from Princess Avenue. Visible landmarks and businesses include: Manitoba Power Commission (MPC)'s power sub-station, First Baptist Church, Wheat City Arena, and the grand stand at the Exhibition Grounds.

The partial sign visible at the bottom of the photograph on the east side of 10th Street reads Yates and Neale, which refers to a plumbing and heating company that dissolved in 1943 to be replaced by Neale, Stothard and Chapman.

Businesses on the west side of 10th Street include: Dominion Tire & Radio Co., Bolts Barber Shop, Elviss T.E. Co. Stables.

Notes: Information concerning Yates and Neale courtesy Jack Stothard. Writing

on the front of the postcard reads: Brandon, Looking S.W., Jerrett Photo. This photograph shows a rare view of the 200-block of 10th Street.

Name Access: Manitoba Power Company

10th Street

Dominion Tire & Radio Co.
T.E. Elviss Co. Stables
First Baptist Church

Subject Access: downtowns

street scenes

Brandon business buildings & facilities before 1940

aerial views building exteriors residences

churches

Storage Location: RG 5 photograph storage drawer

#### **Images**





# Aerial view of Brandon postcard

http://archives.brandonu.ca/en/permalink/descriptions13867

Part Of: Fred McGuinness collection

Creator: Photographer: R.J. "Bob" Snazel

Description Level: Item

Series Number: McG 9

Item Number:20-2009.177Accession Number:20-2009GMD:graphicDate Range:1970

Physical Description: 3.5" x 6" (colour)

Material Details: postcard

Scope and Content:

Postcard shows an aerial view of the city of Brandon

Notes: Writing on the back of the postcard reads: No. 10. Brandon, Manitoba,

Canada / Aerial View of Brandon / Distributed by Clements Drug Store / Brandon, Manitoba, Canada / Photos by: R.J. "Bob" Snazel. / Printed by: D.W. Friesen & Sons Ltd. Altona, Manitoba, Canada. The postcard is addressed to Mr. F.A. Rosser and is postmarked Brandon 30 May 1970. A 6-cent Queen Elizabeth red postage stamp portraying various modes of the transportation. The stamp has been cancelled with a postmark that

reads "Help Retarded Children."

Name Access: City of Brandon
Subject Access: aerial photographs

aerial views

Repro Restriction: Canadian Copyright restrictions apply. Consult the Archivist.

Storage Location: RG 5 photograph storage drawer 2 (hanging photos)

Arrangement:

From 20-2009 #1 File 13 Sunbeams

### **Images**





# Al Johnson, Doc Hannah and John Graham

http://archives.brandonu.ca/en/permalink/descriptions1248

Part Of: Brandon University Photograph Collection

Description Level: Item
Series Number: 4

Item Number:4.228GMD:graphicDate Range:c. 1969

Physical Description: 3.5" x 4.25" (b/w)

Scope and Content:

Photograph of Al Johnson and Doc Hannah, hockey team trainer, working on Bobcat John Graham with Hannah's legendary bear grease.

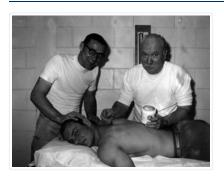
Name Access: Al Johnson

Doc Hannah John Graham

Subject Access: Hockey

physical therapy

### **Images**





### Andy Graham interview

### http://archives.brandonu.ca/en/permalink/descriptions14520

Part Of: Westman Oral History collection

Description Level: Item

Item Number: OH082.Gra
Accession Number: 35-1998

GMD: sound recordings

Date Range: April 22, 1983

Physical Description: 1 audio cassette [00:60:00]

History / Biographical:

William Andrew "Andy" Graham was born on July 29, 1916 in the RM of North Cypress on section 14-10-15. He married Irene Ruth Caughill (1918-1979) on April 17, 1937, and together they had three children: Gwen, Betty and Joan. Andy and Ruth lived first in Carberry and then on NE 23-10-15W; Andy farmed, first in partnership with his father, and then later on his own when his father's health failed. After Ruth died, Andy married Florence (Reynolds) Elmhirst (1911-2000) in 1981. Andy Graham died in 1993.

#### Custodial History:

As part of the Westman Oral History Collection, this collection was accessioned by the McKee Archives in 1998. The original tapes from the Westman Oral History project were deposited in the Brandon Public Library. Copies of these originals were made by Margaret Pollex of the Brandon University Language Lab at the request of Eileen McFadden, University Archivist in the early 1990s. These copies compose the collection held in the McKee Archives.

#### Scope and Content:

Item is an audiocassette tape containing an interview with Andy Graham about farm facts in the Linwood district. Interviewer is Charles Turner.

Notes: History/bio information from the records and the Carberry-North Cypress

local history "People of the big plains." Description by Christy Henry.

Language Note: English

Audio Tracks