

S. J. McKee Archives



Lawrence Stuckey photograph collection

http://archives.brandonu.ca/en/permalink/descriptions4796

Part Of: RG 11 Lawrence Stuckey fonds

Description Level: Series
Series Number: 3

Accession Number: 1-2002
GMD: graphic

Date Range: ca. 1885 to 1991; predominantly 1960-1991

Physical Description: c. 2700 photograph negatives;

c. 100 b/w prints

History / Biographical:

For history/bio information see the fonds level description of the Lawrence Stuckey collection.

Custodial History:

The entire collection was housed in Mr. Stuckey's residence at 658 11th St. Brandon, Manitoba, prior to its transfer to the McKee Archives. The balance of the materials, including the photograph negative collection, was deposited in the Archives following Mr. Stuckey's death. Some of the negatives came into Mr. Stuckey's possession when he acquired the Clark J. Smith Studio, Brandon, Man.

Scope and Content:

Created by Lawrence A. Stuckey, the collection includes some of his own photography. Stuckey took many of the photos during his travels in Southwestern Manitoba and further afield. As well, he acquired copies of negatives that fit his interest from friends, contemporaries, and other professional photographers. The majority of these copies are of photographs that predate Stuckey's era.

The collection includes various subjects from Brandon's history (including people, buildings, transportation, railways, and institutions) 1879 to 1992; surrounding communities, railway lines and trains 1925 to 1989; agriculture ca. 1890 to 1983; railway photographs including the Prairie Dog Central, grain cars and various railways, including Canadian Pacific, Canadian National, Great Northern, and Brandon, Saskatchewan & Hudson's Bay, ca. 1900 to 1992; vehicles, planes, and ships ca. 1940 to 1981; personal photographs including friends, travel and other personal interests.

The series has been divided into nine sub-series, including: (1) Brandon history; (2) Westbran project parks; (3) Rural archives; (4) History - miscellaneous (including Walker collection); (5) Grain cars; (6) The prairie dog; (7) Personal interests; (8) Lawrence Stuckey; and (9) Unsorted.

Notes: Funding for series three level descriptions and digitizing of the Lawrence

Stuckey fonds has been provided courtesy of a generous grant from the Heritage Grants Advisory Council of the Manitoba Government 2009.

Repro Restriction: The McKee Archives is the copyright holder for the Stuckey materials.

Finding Aid: A copy of the photograph inventory is in the blue binder on the reference

shelf in the reading room.

Storage Location: Lawrence Stuckey collection

Arrangement:

Subseries 1 - Brandon History

- A. People
- B. Bridges
- C. Streets
- D. Buildings
- E. Business
- F. Fire Dept.
- G. Hospitals
- H. Industries
- I. Streetcars
- J. Utilities
- K. Construction
- L. Transportation (other than rail)
- M. Exhibition
- N. Misc. History
- O. Environs
- P. Railroads

Subseries 2 - Westbran Project Parks

Subseries 3 - Rural Archives

- 1. CPR
- -North branches
- -Broadview Sub. (Brandon-Broadview)
- -CPR lines south of mainline
- -Carberry Sub. (Winnipeg-Brandon)
- -Minnedosa & Bredenbury Sub's (Ex. Man. & N.W. Ry.) (Portage la Prairie-Minnedosa-Bredenbury)
- 2. CNR
- -Mainline, Rivers Sub. (Winnipeg-Melville)
- -Gladstone Sub. (Portage-Neepawa)
- -Wawanesa Sub. (Brandon [M&B Jct]-Belmont)
- -Rapid City Sub. (Hallboro-Beulah)
- -Rossburn Sub. (Neepawa-Russell)
- 3. Surrounding Communities
- -Brandon NW
- -Brandon NE
- -Brandon SW
- -Brandon SE
- 4. Agriculture (Steam)
- 5. Agriculture (Horse & Misc)
- 6. Agriculture (Miscellaneous)

Subseries 4 - History - Miscellaneous (inc. Walker Collection)

Subseries 5 - Grain Cars

Subseries 6 - The Prairie Dog

Subseries 7 - Personal Interests

Subseries 8 - Lawrence Stuckey

- -Friends & Personal 1975-
- -Travel
- -Cars & Planes
- -Ships
- -Ships & Boats
- -Great Lakes Seaway
- -Ships & Canal, Duluth, Minn. Sept. 1980
- -Windsor & Toronto 1980, 1981
- -Welland Canal 1981



Old school south of Ninette.

http://archives.brandonu.ca/en/permalink/descriptions10821

Part Of: RG 11 Lawrence Stuckey fonds

Creator: L.A. Stuckey

Description Level: Item
Series Number: 3.3

Item Number: 1-2002.3.3.BSW[337a]

Accession Number: 1-2002
GMD: graphic
Date Range: 1967

Physical Description: 2.5" x 2.5" (b/w)

Material Details: Negative

History / Biographical:

Mr. Stuckey's notes: Includes outhouse.

Custodial History:

For custodial history see the collection level description of the Lawrence Stuckey collection.

Scope and Content:

Image of Alma School, south of Ninette, Manitoba.

Notes: [Brandon SW includes communities south of Trans-Canada #1 highway

and west of PTH #10.]

Name Access: Ninette, Manitoba

Subject Access: schools

outhouses

Repro Restriction: The McKee Archives is the copyright holder of the Stuckey materials.

Storage Location: Lawrence Stuckey collection

Arrangement:

[Mr. Stuckey put three negatives in the same envelope. We have separated them and numbered them (337a) to (337c)].

Images





Old school south of Ninette

http://archives.brandonu.ca/en/permalink/descriptions10829

Part Of: RG 11 Lawrence Stuckey fonds

Creator: L.A. Stuckey

Description Level: Item
Series Number: 3.3

Item Number: 1-2002.3.3.BSW[337b]

Accession Number: 1-2002
GMD: graphic
Date Range: 1967

Physical Description: 2.5" x 2.5" (b/w)

Material Details: Negative

History / Biographical:

Mr. Stuckey's notes: Includes outhouse.

Custodial History:

For custodial history see the collection level description of the Lawrence Stuckey collection.

Scope and Content:

Image of Alma School, south of Ninette, Manitoba.

Notes: [Brandon SW includes communities south of Trans-Canada #1 highway

and west of PTH #10.]

Name Access: Ninette, Manitoba

Subject Access: schools

Repro Restriction: The McKee Archives is the copyright holder of the Stuckey materials.

Storage Location: Lawrence Stuckey collection

Arrangement:

[Mr. Stuckey put three negatives in the same envelope. We have separated them and numbered them (337a) to (337c)].

Images





Old school south of Ninette

http://archives.brandonu.ca/en/permalink/descriptions10830

Part Of: RG 11 Lawrence Stuckey fonds

Creator: L.A. Stuckey

Description Level: Item
Series Number: 3.3

Item Number: 1-2002.3.3.BSW[337c]

Accession Number: 1-2002
GMD: graphic
Date Range: 1967

Physical Description: 2.5" x 2.5" (b/w)

Material Details: Negative

History / Biographical:

Mr. Stuckey's notes: Includes outhouse.

Custodial History:

For custodial history see the collection level description of the Lawrence Stuckey collection.

Scope and Content:

Image of an old school south of Ninette, Manitoba.

Notes: [Brandon SW includes communities south of Trans-Canada #1 highway

and west of PTH #10.] [Image on this negative is of the school's

outhouse].

Name Access: Ninette, Manitoba

Subject Access: schools

outhouses

Repro Restriction: The McKee Archives is the copyright holder of the Stuckey materials.

Storage Location: Lawrence Stuckey collection

Arrangement:

[Mr. Stuckey put three negatives in the same envelope. We have separated them and numbered them (337a) to (337c)].

Images





Goshen School (stone), southwest of Carnduff, Saskatchewan

http://archives.brandonu.ca/en/permalink/descriptions10831

Part Of: RG 11 Lawrence Stuckey fonds

Creator: L.A. Stuckey

Description Level: Item
Series Number: 3.3

Item Number: 1-2002.3.3.BSW[338b]

Accession Number: 1-2002 GMD: graphic

Date Range: Aug 26, 1979

Physical Description: 2.5" x 2.25" (b/w)

Material Details: Negative

History / Biographical:

Mr. Stuckey's notes: Built 1909 by Mr. Dunn. Plaque has data: Township 17, Range 14, Section 34, which local people say is all wrong.

Custodial History:

For custodial history see the collection level description of the Lawrence Stuckey collection.

Scope and Content:

Image of Goshen School (stone), southwest of Carnduff, Saskatchewan.

Notes: [Brandon SW includes communities south of Trans-Canada #1 highway

and west of PTH #10.]

Name Access: Goshen School

Carnduff, Saskatchewan

Subject Access: schools

Repro Restriction: The McKee Archives is the copyright holder of the Stuckey materials.

Storage Location: Lawrence Stuckey collection

Arrangement:

[Mr. Stuckey put two negatives in the same envelope. We have separated them and numbered them (338a) to (33b)].

Images





Florence School (stone), southwest of Carnduff, Saskatchewan

http://archives.brandonu.ca/en/permalink/descriptions10832

Part Of: RG 11 Lawrence Stuckey fonds

Creator: L.A. Stuckey

Description Level: Item
Series Number: 3.3

Item Number: 1-2002.3.3.BSW[339a]

Accession Number: 1-2002
GMD: graphic

Date Range: Aug 26, 1979
Physical Description: 2.5" x 2.5" (b/w)

Material Details: Negative

History / Biographical:

Mr. Stuckey's notes: Stone mason Mr. Dunn. Built 1900.

Custodial History:

For custodial history see the collection level description of the Lawrence Stuckey collection.

Scope and Content:

Image of Florence School (stone), southwest of Carnduff, Saskatchewan

Notes: [Brandon SW includes communities south of Trans-Canada #1 highway

and west of PTH #10.]

Name Access: Florence School

Carnduff, Saskatchewan

Subject Access: schools

Repro Restriction: The McKee Archives is the copyright holder of the Stuckey materials.

Storage Location: Lawrence Stuckey collection

Arrangement:

[Mr. Stuckey put two negatives in the same envelope. We have separated them and numbered them (339a) to (339b)].

Images





Florence School (stone), southwest of Carnduff, Saskatchewan

http://archives.brandonu.ca/en/permalink/descriptions10833

Part Of: RG 11 Lawrence Stuckey fonds

Creator: L.A. Stuckey

Description Level: Item
Series Number: 3.3

Item Number: 1-2002.3.3.BSW[339b]

Accession Number: 1-2002 GMD: graphic

Date Range: Aug 26, 1979
Physical Description: 2.5" x 2.5" (b/w)

Material Details: Negative

History / Biographical:

Mr. Stuckey's notes: Stone mason Mr. Dunn. Built 1900.

Custodial History:

For custodial history see the collection level description of the Lawrence Stuckey collection.

Scope and Content:

Image of Florence School (stone), southwest of Carnduff, Saskatchewan

Notes: [Brandon SW includes communities south of Trans-Canada #1 highway

and west of PTH #10.]

Name Access: Florence School

Carnduff, Saskatchewan

Subject Access: schools

Repro Restriction: The McKee Archives is the copyright holder of the Stuckey materials.

Storage Location: Lawrence Stuckey collection

Arrangement:

[Mr. Stuckey put two negatives in the same envelope. We have separated them and numbered them (339a) to (339b)].

Images





Old school, Moore Park, District

http://archives.brandonu.ca/en/permalink/descriptions10916

Part Of: RG 11 Lawrence Stuckey fonds

Creator: L.A. Stuckey

Description Level: Item
Series Number: 3.3

Item Number: 1-2002.3.3.BNE[324a]

Accession Number: 1-2002
GMD: graphic

Date Range: January 23, 1977

Physical Description: 2.25" x 2.25" (b/w)

Material Details: Negative

Custodial History:

For custodial history see the collection level description of the Lawrence Stuckey collection.

Scope and Content:

Image of Gourlay Schoolhouse, Moore Park, District

Notes: [Brandon NE includes communities north of Trans-Canada #1 highway

and east of PTH #10.]

Name Access: Moore Park District, Manitoba

Subject Access: schools

Repro Restriction: The McKee Archives is the copyright holder of the Stuckey materials.

Storage Location: Lawrence Stuckey collection

Images





Old school, Moore Park, District

http://archives.brandonu.ca/en/permalink/descriptions10918

Part Of: RG 11 Lawrence Stuckey fonds

Creator: L.A. Stuckey

Description Level: Item
Series Number: 3.3

Item Number: 1-2002.3.3.BNE[324b]

Accession Number: 1-2002 GMD: graphic

Date Range: January 23, 1977
Physical Description: 2.25" x 2.25" (b/w)

Material Details: Negative

Custodial History:

For custodial history see the collection level description of the Lawrence Stuckey collection.

Scope and Content:

Image of Gourlay Schoolhouse, Moore Park, District

Notes: [Brandon NE includes communities north of Trans-Canada #1 highway

and east of PTH #10.]

Name Access: Moore Park District, Manitoba

Subject Access: schools

Repro Restriction: The McKee Archives is the copyright holder of the Stuckey materials.

Storage Location: Lawrence Stuckey collection

Images





Northfield School and pony barn, 6 miles east of Wawanesa, Manitoba

http://archives.brandonu.ca/en/permalink/descriptions11105

Part Of: RG 11 Lawrence Stuckey fonds

Creator: L.A. Stuckey

Description Level: Item

Series Number: 3.3

Item Number: 1-2002.3.3.BSE[363a]

GMD: graphic

Date Range: Oct. 28, 1979

Physical Description: 2.5" x 3"

Material Details: Negative

History / Biographical:

 $\label{eq:main_model} \textit{Mr. Stuckey's notes:} : \textit{Purchased by the Mooney family for use as a community center, after the property of the pr$

closure as a school.

Custodial History:

For custodial history see the collection level description of the Lawrence Stuckey collection.

Scope and Content:

Image of Northfield School and pony barn, 6 miles east of Wawanesa, Manitoba.

Notes: [Brandon SE includes communities south of Trans-Canada #1 highway

and east of PTH #10.]

Name Access: Northfield School

Wawanesa, Manitoba

Subject Access: schools

barns


community centres

Storage Location: Lawrence Stuckey collection

Arrangement:

[Mr. Stuckey put two negatives in the same envelope. We have separated them and numbered the negatives (363a) and (363b].

Images





Northfield School and pony barn, 6 miles east of Wawanesa, Manitoba

http://archives.brandonu.ca/en/permalink/descriptions11113

Part Of: RG 11 Lawrence Stuckey fonds

Creator: L.A. Stuckey

Description Level: Item
Series Number: 3.3

Item Number: 1-2002.3.3.BSE[363b]

GMD: graphic

Date Range: Oct. 28, 1979

Physical Description: 2.5" x 3.5"

Material Details: Negative

History / Biographical:

Mr. Stuckey's notes: : Purchased by the Mooney family for use as a community center, after closure as a school.

Custodial History:

For custodial history see the collection level description of the Lawrence Stuckey collection.

Scope and Content:

Image of Northfield School and pony barn, 6 miles east of Wawanesa, Manitoba.

Notes: [Brandon SE includes communities south of Trans-Canada #1 highway

and east of PTH #10.]

Name Access: Northfield School

Wawanesa, Manitoba

Subject Access: schools

community centres

Storage Location: Lawrence Stuckey collection

Arrangement:

[Mr. Stuckey put two negatives in the same envelope. We have separated them and numbered the negatives (363a) and (363b].

Images





Glencove School, Cypress River, Manitoba

http://archives.brandonu.ca/en/permalink/descriptions11137

Part Of: RG 11 Lawrence Stuckey fonds

Creator: L.A. Stuckey

Description Level: Item
Series Number: 3.3

Item Number: 1-2002.3.3.BSE[368a]

GMD: graphic

Date Range: Mar. 6, 1977

Physical Description: 2.5" x 2.5"

Material Details: Negative

Custodial History:

For custodial history see the collection level description of the Lawrence Stuckey collection.

Scope and Content:

Image of Glencove School, Cypress River, Manitoba.

Notes: [Brandon SE includes communities south of Trans-Canada #1 highway

and east of PTH #10.]

Name Access: Cypress River

Glencove School

Subject Access: schools

Storage Location: Lawrence Stuckey collection

Arrangement:

Mr. Stuckey put three negatives in the same envelope. We have separated them and numbered them (368a) to (368c)].



Glencove School, Cypress River, Manitoba

http://archives.brandonu.ca/en/permalink/descriptions11139

Part Of: RG 11 Lawrence Stuckey fonds

Creator: L.A. Stuckey

Description Level: Item
Series Number: 3.3

Item Number: 1-2002.3.3.BSE[368c]

GMD: graphic

Date Range: Mar. 6, 1977

Physical Description: 2.5" x 2.5"

Material Details: Negative

Custodial History:

For custodial history see the collection level description of the Lawrence Stuckey collection.

Scope and Content:

Image of Glencove School, Cypress River, Manitoba.

Notes: [Brandon SE includes communities south of Trans-Canada #1 highway

and east of PTH #10.]

Name Access: Cypress River

Glencove School


Subject Access: schools

Storage Location: Lawrence Stuckey collection

Arrangement:

Mr. Stuckey put three negatives in the same envelope. We have separated them and numbered them (368a) to (368c)].

Images





Cameron school

http://archives.brandonu.ca/en/permalink/descriptions10772

Part Of: RG 11 Lawrence Stuckey fonds

Creator: L.A. Stuckey

Description Level: Item
Series Number: 3.3

Item Number: 1-2002.3.3.BNW[279]

Accession Number: 1-2002
GMD: graphic

Date Range: October 20, 1963

Physical Description: 2.25" x 2.25" (b/w)

Material Details: Negative

Custodial History:

For custodial history see the collection level description of the Lawrence Stuckey collection.

Scope and Content:

Image of Cameron school.

Notes: [Brandon NW includes communities north of Trans-Canada #1 highway


and west of PTH #10.]

Name Access: Minnedosa, Manitoba
Subject Access: school buildings

Repro Restriction: The McKee Archives is the copyright holder of the Stuckey materials.

Storage Location: Lawrence Stuckey collection

Images





Tremaine school (SD 502) and yard, near Rapid City Junction, PTH 10.

http://archives.brandonu.ca/en/permalink/descriptions10790

Part Of: RG 11 Lawrence Stuckey fonds

Creator: L.A. Stuckey

Description Level: Item
Series Number: 3.3

Item Number: 1-2002.3.3.BNW[287a]

Accession Number: 1-2002 GMD: graphic

Date Range: January 29, 1979

Physical Description: 2.25" x 2.25" (b/w)

Material Details: Negative

Custodial History:

For custodial history see the collection level description of the Lawrence Stuckey collection.

Scope and Content:

Image of Tremaine school (SD 502) and yard, near Rapid City Junction, PTH 10.

Notes: [Brandon NW includes communities north of Trans-Canada #1 highway

and west of PTH #10.]

Name Access: Rapid City, Manitoba

Subject Access: school buildings

Repro Restriction: The McKee Archives is the copyright holder of the Stuckey materials.

Storage Location: Lawrence Stuckey collection

Arrangement:

[Mr. Stuckey put two negatives in same envelope. We have separated them and numbered them (287a) and (287b)].

Images





Tremaine school (SD 502) and yard, near Rapid City Junction, PTH 10.

http://archives.brandonu.ca/en/permalink/descriptions10791

Part Of: RG 11 Lawrence Stuckey fonds

Creator: L.A. Stuckey

Description Level: Item
Series Number: 3.3

Item Number: 1-2002.3.3.BNW[287b]

Accession Number: 1-2002 GMD: graphic

Date Range: January 29, 1979
Physical Description: 2.25" x 2.25" (b/w)

Material Details: Negative

Custodial History:

For custodial history see the collection level description of the Lawrence Stuckey collection.

Scope and Content:

Image of Tremaine school (SD 502) and yard, near Rapid City Junction, PTH 10.

Notes: [Brandon NW includes communities north of Trans-Canada #1 highway

and west of PTH #10.]

Name Access: Rapid City, Manitoba

Subject Access: school buildings

Repro Restriction: The McKee Archives is the copyright holder of the Stuckey materials.

Storage Location: Lawrence Stuckey collection

Arrangement:

[Mr. Stuckey put two negatives in same envelope. We have separated them and numbered them (287a) and (287b)].

Images





Lawrence Stuckey photograph collection - unsorted materials

http://archives.brandonu.ca/en/permalink/descriptions8622

Part Of: RG 11 Lawrence Stuckey fonds

Creator: Clark J. Smith

Lawrence Stuckey

Description Level: Sub-series

Series Number: 3.9

Accession Number: 1-2002

GMD: graphic

History / Biographical:

Stuckey left a variety of materials in his collection in an unsorted state. Rather than allocate those materials to one of the existing sub-series, the McKee Archives chose to artificially create this sub-series, which has been designated "unsorted materials."

For history/bio information for Lawrence Stuckey see the collection level description of the Lawrence Stuckey collection.

Custodial History:

For custodial history see the collection level description of the Lawrence Stuckey collection.

Scope and Content:

Sub-series consists of photographic prints, photograph albums, postcards and negatives covering a variety of subjects including Brandon, ships, boats, threshermens' reunions, and rural Manitoba. Some of the prints correspond with negatives held in other sub-series in the Stuckey collection. If possible, the connection between the print and negative has been made at the item level. Some of the items are original and quite rare.

The dates given for many of the prints in this sub-series refer to the date the photograph was taken and not the date the print was made from the original negative.

Notes: Unidentifiable photographs not taken by Lawrence Stuckey and

redundant prints were culled.

Repro Restriction: The McKee Archives is the copyright holder for the Stuckey materials.

Storage Location: Lawrence Stuckey collection



CPR special, centennial visit, HRH Princess Anne

http://archives.brandonu.ca/en/permalink/descriptions8797

Part Of: RG 11 Lawrence Stuckey fonds
Creator: Photographer: Lawrence Stuckey

Description Level: Item
Series Number: 3.9

Item Number: 1-2002.3.9.171

Accession Number: 1-2002
GMD: graphic
Date Range: July 15, 1982
Physical Description: 6.5" x 4.5" (b/w)

History / Biographical:

Stuckey's notes: shows good details of buildings in backgrounds. Train consist: CPR 8528-8517 GM model GP-9 units; CPR business coach Strathcona; CPR business coach Killarney; VIA 103 dining coach; Two Govt. of Canada coaches.

Scope and Content:

Photograph is looking southeast from overhead bridge and shows the train and a number of buildings on Pacific Avenue between 7th and 8th Streets.

Notes: Corresponds with negative 1-2002.3.9.P25.

Repro Restriction: The McKee Archives is the copyright holder for the Stuckey materials.

Location Original: 1-2002.3.1P25

Storage Location: RG 5 photograph storage drawer

Images





CPR special, centennial visit, HRH Princess Anne at station

http://archives.brandonu.ca/en/permalink/descriptions8798

Part Of: RG 11 Lawrence Stuckey fonds
Creator: Photographer: Lawrence Stuckey

Description Level: Item
Series Number: 3.9

Item Number: 1-2002.3.9.172

Accession Number: 1-2002
GMD: graphic
Date Range: July 15, 1982
Physical Description: 6.5" x 4.5" (b/w)

History / Biographical:

Stuckey's notes: shows good details of buildings in backgrounds. Train consist: CPR 8528-8517 GM model GP-9 units; CPR business coach Strathcona; CPR business coach Killarney; VIA 103 dining coach; Two Govt. of Canada coaches.

Scope and Content:

Photograph is looking southwest from overhead bridge and shows the train at the station and a number of buildings on Pacific Avenue west of 8th Street.

Notes: Corresponds with negative 1-2002.3.9.P25a.

Repro Restriction: The McKee Archives is the copyright holder for the Stuckey materials.

Location Original: 1-2002.3.1P25a

Storage Location: RG 5 photograph storage drawer

Images





Lawrence Stuckey photograph collection - Brandon history http://archives.brandonu.ca/en/permalink/descriptions9030

Part Of: RG 11 Lawrence Stuckey fonds

Creator: Many of the images presented were captured by Mr. Stuckey himself.

However being a well known and accomplished photographer and amateur historian, he also bought, sold and traded negatives with other collectors. Therefore the viewer is reminded that many images, although part of his collection, were created and/or provided for Mr. Stuckey by other collectors. In addition, it is believed that some images contained within his collection were created by photographing a pre-existing negative or print. We have attempted to note the authorship of all images

Description Level: Sub-series

when possible.

Series Number: 3.1

Accession Number: 1-2002

GMD: graphic

History / Biographical:

For history/bio information see the collection level description of the Lawrence Stuckey collection.

Custodial History:

For custodial history see the collection level description of the Lawrence Stuckey collection.

Scope and Content:

This sub-series consists of photographic negatives related to the history of Brandon, Manitoba.

All of the images contained within this sub-series were part of Mr. Stuckey's lifelong personal collection of photographic negatives and prints. Images include those related to people, street scapes, buildings, various city departments and so forth.

Notes: All of the images from Mr. Stuckey's collection of negatives and prints

were reproduced and digitized using an Epson scanner and software suite. All attempts have been made to reproduce the images in such a

manner that balances our desire to portray the negatives and

photographs as they originally appear, with the need to create an optimal digital image for viewing. Therefore it is noted that minor alterations to

image size and contrast have occurred.

With few exceptions, all digitizing and database entry of images and descriptions was conducted during the summer of 2009 at Brandon

University by Patrick Elves.

Repro Restriction: The McKee Archives is the copyright holder for the Stuckey materials.

Storage Location: Lawrence Stuckey collection

Arrangement:

Unless otherwise noted, the arrangement of these images was drawn from the original classification scheme used by Mr. Stuckey.

The information specific to each image, for the most part, was gained from Mr. Stuckey's personal notes regarding that particular photograph or similar photograph. Observations or notes contained within square brackets are explanatory or missing materials that have been added by someone other than Mr. Stuckey.

We have attempted to present the information that accompanies each image in the same format as was used by Mr. Stuckey himself.

Subseries 1 - Brandon History

- A. People
- B. Bridges
- C. Streets
- D. Buildings
- E. Business
- F. Fire Dept.
- G. Hospitals
- H. Industries
- I. Streetcars
- J. Utilities
- K. Construction
- L. Transportation (other than rail)
- M. Exhibition
- N. Misc. History
- O. Environs
- P. Railroads