

# S. J. McKee Archives



### Brandon Sno-Goers Snowmobile Club fonds

#### http://archives.brandonu.ca/en/permalink/descriptions7972

Part Of: RG 5 Western Manitoba Manuscript Collection

Description Level: Collection
Accession Number: 35-2007

GMD: multiple media
Date Range: 1970-1999

Physical Description: 30 cm textual records; artifacts

Physical Condition: Good.

History / Biographical:

The Brandon Sno-Goers Snowmobile Club was created in approximately 1970 and was disbanded in approximately 2002. During its lifetime, the Sno-Goers were an organization dedicated to the promotion of recreational snowmobiling. They were also a community service group, which raised funds for local charities, held many winter events and worked with E.M.O. services in the southwestern area of Manitoba. They were members of the provincial organization Sno-Man Inc (Snowmobilers of Manitoba Inc.).

#### Custodial History:

Records were donated to the McKee Archives on September 9, 2005 by Lloyd Shortridge, former president and Sno-Goers member from 1986-2002. The records were in Shortridge's residence prior to their donation.

#### Scope and Content:

Fonds consists of minutes (annual meetings, general meetings, director's meetings, club meetings etc.), newsletters, financial records, member lists, correspondence, records related to various club activities, events, and charity fundraising. It also includes the Manitoba snowmobile operator's training manual, exam and answer key, information on snow trails and trail grooming and records for the 1989 Sno-Man convention and sled show hosted by the Brandon Sno-Goers. Fonds contains a number of artifacts, including: 3 pins, 2 badges and the Sno-Goers' flag.

Fundraising included: Heart & Stroke Foundation (Heart Fund Ride), Multiple Sclerosis Society of Canada (Poker Derby), Canadian Liver Foundation, Ability Fund March of Dimes, City of Brandon, Canadian Cancer Society, Dreams for Kids.

Notes: Description by Christy Henry. All records related to Snopasses (except a

few annual reports) were culled, as were recipets and duplicates, Sno-

Man newsletters and Sno-Man meeting minutes.

Storage Location: 2007 accessions
Storage Range: 2007 accessions

Arrangement:

There are some financial records mixed in with the minutes in 1983-1985. There are some minutes for 1980 in the correspondence file.



http://archives.brandonu.ca/en/permalink/descriptions7989

Part Of: Brandon University Photograph collection

Creator: Photograph commissioned by Brandon University and taken by Yourview

Aerial Scenics Ltd.

Description Level: Item
Series Number: 2.1

Item Number: BUPC 2.1.55

GMD: graphic Date Range: c. 2000

Physical Description: 6" x 4" (colour)

Scope and Content:

View is southwest from approximately 16th Street between Princess and Rosser Avenues. Photograph shows the Brandon University campus, as well as surrounding residential blocks, including Flemming, J.R. Reid and Vincent Massey schools.

Subject Access: aerial photographs

campus photographs campus buildings Brandon streets

#### **Images**





http://archives.brandonu.ca/en/permalink/descriptions7990

Part Of: Brandon University Photograph collection

Creator: Photograph commissioned by Brandon University and taken by Yourview

Aerial Scenics Ltd.

Description Level: Item
Series Number: 2.1

Item Number: BUPC 2.1.56

GMD: graphic Date Range: c. 2000

Physical Description: 6" x 4" (colour)


Scope and Content:

View is west southwest from approximatley 16th Street between Princess and Lorne Avenues. Photograph shows the Brandon University campus, as well as surrounding residential blocks between 16th and 23rd Streets, Princess and Louise Avenues..

Subject Access: aerial photographs

campus photographs campus buildings Brandon streets

#### **Images**





http://archives.brandonu.ca/en/permalink/descriptions7991

Part Of: Brandon University Photograph collection

Creator: Photograph commissioned by Brandon University and taken by Yourview

Aerial Scenics Ltd.

Description Level: Item
Series Number: 2.1

Item Number: BUPC 2.1.57

GMD: graphic Date Range: c. 2000

Physical Description: 6" x 4" (colour)

Scope and Content:

View is west from approximatley 17th Street between Lorne and Louise Avenues. Photograph shows a portion of the Brandon University campus (excluding the Education Building and anything north of it), as well as surrounding residential blocks from approximatley 17th Street to 22nd Street.

Subject Access: aerial photographs

campus photographs campus buildings Brandon streets

#### **Images**





http://archives.brandonu.ca/en/permalink/descriptions7992

Part Of: Brandon University Photograph collection

Description Level: Item
Series Number: 2.1

Item Number: BUPC 2.1.58

GMD: graphic Date Range: c. 1990

Physical Description: 5" x 3.5" (colour)

Scope and Content:

View is west northwest from approximatley 16th Street and Louise Avenue. Photograph shows the Brandon University campus, prior to the Library Extension, and a large portion of the city to the west of the campus.

Subject Access: aerial photographs

campus photographs campus buildings Brandon streets

#### **Images**





http://archives.brandonu.ca/en/permalink/descriptions7993

Part Of: Brandon University Photograph collection

Description Level: Item
Series Number: 2.1

Item Number: BUPC 2.1.59

GMD: graphic Date Range: c. 1990

Physical Description: 5" x 3.5" (colour)

Scope and Content:

View is northwest from approximatley 16th Street and Louise Avenue. Photograph shows the Brandon University campus, prior to the Library Extension, and a large portion of the city to the west of the campus.

Subject Access: aerial photographs

campus photographs campus buildings Brandon streets



### House removal

### http://archives.brandonu.ca/en/permalink/descriptions7994

Part Of: Brandon University Photograph collection

Description Level: Item
Series Number: 2.1

Item Number: BUPC 2.1.60

GMD: graphic Date Range: c. 1985

Physical Description: 5" x 3.5" (colour)

Scope and Content:

Photograph shows the removal of one of the houses formerly located on 20th Street between Louise and Princess Avenues. The houses on those blocks were removed to create parking lots for the University. A Fed Zavislak Ltd. Well Drilling & Trucking pickup truck is visible at the curb.

Subject Access: campus photographs

Brandon streets

#### **Images**





### House removal

### http://archives.brandonu.ca/en/permalink/descriptions7995

Part Of: Brandon University Photograph collection

Description Level: Item
Series Number: 2.1

Item Number: BUPC 2.1.61

GMD: graphic Date Range: c. 1985

Physical Description: 5" x 3.5" (colour)

Scope and Content:

Photograph shows the removal of one of the houses formerly located on 20th Street between Louise and Princess Avenues. The houses on those blocks were removed to create parking lots for the University.

Subject Access: campus photographs

Brandon streets

#### **Images**





### Sewer hole

### http://archives.brandonu.ca/en/permalink/descriptions7996

Part Of: Brandon University Photograph collection

Description Level: Item
Series Number: 2.1

Item Number: BUPC 2.1.62

GMD: graphic

Date Range: May 12, 1992

Physical Description: 5.75" x 3.75" (colour)

Scope and Content:

Photograph shows a backhoe digging a sewer hole near the sidewalk between the Brandon College Building and the Citizens' Science Building. The Knowles-Douglas Students' Union Centre, John R. Brodie Science Centre and a portion of the driveway are visible in the background.

Subject Access: campus photographs

campus buildings campus construction

#### **Images**





### Brandon University campus

http://archives.brandonu.ca/en/permalink/descriptions7997

Part Of: Brandon University Photograph collection

Creator: Photographer: Sandy Black

Description Level: Item
Series Number: 2.1

Item Number: BUPC 2.1.63

GMD: graphic Date Range: c. 1996

Physical Description: 6" x 4" (colour)


Scope and Content:

View is northwest from the roof of the John R. Brodie Science Centre. Photograph shows the roof of the Knowles Douglas Students' Union Centre, the Citizens' Science Building, and the Brandon College Building and Clark Hall during renovation.

Subject Access: campus photographs

campus buildings campus construction

#### **Images**





# Brandon University campus

http://archives.brandonu.ca/en/permalink/descriptions7998

Part Of: Brandon University Photograph collection

Description Level: Item
Series Number: 2.1

Item Number: BUPC 2.1.64

GMD: graphic Date Range: c. 1993

Physical Description: 6" x 4" (colour)

Scope and Content:

Photograph was taken from the roof of the Library and shows the walkway and flower bed on the southeast corner of the George T. Richardson Centre. The Physical Plant H-Hut is visible in the top right hand corner.

Subject Access: campus photographs

#### **Images**





### Brandon University campus

http://archives.brandonu.ca/en/permalink/descriptions 7999

Part Of: Brandon University Photograph collection

Description Level: Item
Series Number: 2.1

Item Number: BUPC 2.1.65
GMD: graphic

GMD: graphic Date Range: c. 1993

Physical Description: 4" x 6" (colour)

Scope and Content:

View is southwest from the roof of the George T. Richardson Centre. Photograph shows the curved glass wall of the John E. Robbins Library, the walkway between the Library and the Dining Hall, the Dining Hall and Darrach Hall.

Subject Access: campus photographs

campus buildings

### **Images**





http://archives.brandonu.ca/en/permalink/descriptions8000

Part Of: Brandon University Photograph collection

Creator: Photographer: Sandy Black

Description Level: Item
Series Number: 2.1

Item Number: BUPC 2.1.66

GMD: graphic Date Range: c. 1996

Physical Description: 6" x 4" (colour)

Scope and Content:

View is southeast from the roof of the A.E. McKenzie Building. Photograph shows the construction of the extension of Clark Hall and the skywalk.

Subject Access: campus photographs

campus buildings campus construction

#### **Images**





http://archives.brandonu.ca/en/permalink/descriptions8001

Part Of: Brandon University Photograph collection

Creator: Photographer: Sandy Black

Description Level: Item
Series Number: 2.1

Item Number: BUPC 2.1.67

GMD: graphic Date Range: c. 1996

Physical Description: 6" x 4" (colour)

Scope and Content:

View is north probably from the roof of McMaster Hall. Photograph shows the construction of the extension of Clark Hall and the skywalk.

Subject Access: campus photographs

campus buildings campus construction

#### **Images**





http://archives.brandonu.ca/en/permalink/descriptions8002

Part Of: Brandon University Photograph collection

Creator: Photographer: Sandy Black

Description Level: Item
Series Number: 2.1

Item Number: BUPC 2.1.68

GMD: graphic Date Range: c. 1996

Physical Description: 6" x 4" (colour)

Scope and Content:

View is north probably from the roof of McMaster Hall. Photograph shows the construction of the new roof on Clark Hall and the Brandon College Building.

Subject Access: campus photographs

campus buildings campus construction

### **Images**





http://archives.brandonu.ca/en/permalink/descriptions8003

Part Of: Brandon University Photograph collection

Description Level: Item
Series Number: 2.1
Item Number: 2.1.69
GMD: graphic
Date Range: c. 1996

Physical Description: 6" x 4" (colour)

Scope and Content:

View is southwest from Clark Hall. Photograph shows the construction of the extension of Clark

Hall.

Subject Access: campus photographs

campus buildings campus construction

#### **Images**





http://archives.brandonu.ca/en/permalink/descriptions8004

Part Of: Brandon University Photograph collection

Creator: Photographer: Sandy Black

Description Level: Item
Series Number: 2.1

Item Number: BUPC 2.1.70
GMD: graphic

Date Range: c. 1996

Physical Description: 6" x 4" (colour)

Scope and Content:

View is north probably from the roof of McMaster Hall. Photograph shows the construction of the extension to Clark Hall and the skywalk. Also visible are the A.E. McKenzie Building, the Brandon College Building, the Education Building, the original Music Building and the Western Manitoba Centennial Auditorium, as well as the walkway that runs north between the buildings and the courtyard.

Subject Access: campus photographs

campus buildings campus construction



http://archives.brandonu.ca/en/permalink/descriptions8005

Part Of: Brandon University Photograph collection

Creator: Photographer: Sandy Black

Description Level: Item
Series Number: 2.1

Item Number:BUPC 2.1.71GMD:graphicDate Range:c. 1996

Physical Description: 4" x 6" (colour)


Scope and Content:

View is northeast probably from the roof of McMaster Hall. Photograph shows the construction of the new roof on Clark Hall and the Brandon College Building. A portion of the east side of the 000 and 100 blocks of 18th Street, as well as the corner of 18th Street and Rosser Avenue are visible in the upper left hand corner. This includes the "Downtown Brandon" sign.

Subject Access: campus photographs

campus buildings
campus construction
Brandon streets

#### **Images**





http://archives.brandonu.ca/en/permalink/descriptions8006

Part Of: Brandon University Photograph collection

Creator: Photographer: Sandy Black

Description Level: Item
Series Number: 2.1

Item Number: BUPC 2.1.72

GMD: graphic Date Range: c. 1996

Physical Description: 6" x 4" (colour)

Scope and Content:

View is north northeast probably from the roof of McMaster Hall. Photograph shows the construction of the new roof on Clark Hall and the Brandon College Building, as well as the construction of the extension to Clark Hall and the skywalk. Portions of the city as far north as the Assiniboine River are also visible.

Subject Access: campus photographs

campus buildings
campus construction
Brandon streets

#### **Images**





http://archives.brandonu.ca/en/permalink/descriptions8007

Part Of: Brandon University Photograph collection

Description Level: Item
Series Number: 2.1

Item Number: BUPC 2.1.73

GMD: graphic Date Range: c. 1996

Physical Description: 6" x 4" (colour)

Scope and Content:

View is southeast from the roof of Clark Hall. Photograph shows some of the scaffolding and materials, as well as the construction trailer (Bird Construction) located on the driveway during the restoration of Clark Hall and the Brandon College Building.

Subject Access: campus photographs

campus construction

#### **Images**

