

# S. J. McKee Archives



### Dunston United Church, built 1895, near Miami, Manitoba

http://archives.brandonu.ca/en/permalink/descriptions11129

Part Of: RG 11 Lawrence Stuckey fonds

Creator: L.A. Stuckey

Description Level: Item
Series Number: 3.3

Item Number: 1-2002.3.3.BSE[365a]

GMD: graphic

Date Range: May 1, 1977

Physical Description: 2.5" x 2.25"

Material Details: Negative

Custodial History:

For custodial history see the collection level description of the Lawrence Stuckey collection.

Scope and Content:

Image of Dunston United Church, built 1895, near Miami, Manitoba.

Notes: [Brandon SE includes communities south of Trans-Canada #1 highway

and east of PTH #10.]

Name Access: Dunston United Church

Miami, Manitoba


Subject Access: churches

Storage Location: Lawrence Stuckey collection

Arrangement:

[Mr. Stuckey put two negatives in the same envelope. We have separated them and numbered the negatives (365a) and (365b)].

#### **Images**





# Log cabin, Holland, Manitoba

http://archives.brandonu.ca/en/permalink/descriptions11136

Part Of: RG 11 Lawrence Stuckey fonds

Creator: L.A. Stuckey

Description Level: Item
Series Number: 3.3

Item Number: 1-2002.3.3.BSE[367]

GMD: graphic

Date Range: Mar. 6, 1977

Physical Description: 2.5" x 3"

Material Details: Negative

Custodial History:

For custodial history see the collection level description of the Lawrence Stuckey collection.

Scope and Content:

Image of log cabin, Holland, Manitoba.

Notes: [Brandon SE includes communities south of Trans-Canada #1 highway

and east of PTH #10.]

Name Access: Holland, Manitoba

Subject Access: log buildings

log cabins

Storage Location: Lawrence Stuckey collection

#### **Images**





### Old homestead, Bruxelles, Manitoba

http://archives.brandonu.ca/en/permalink/descriptions11155

Part Of: RG 11 Lawrence Stuckey fonds

Creator: L.A. Stuckey

Description Level: Item
Series Number: 3.3

Item Number: 1-2002.3.3.BSE[369m]

GMD: graphic

Date Range: Mar. 6, 1977

Physical Description: 2.5" x 3.75"

Material Details: Negative

History / Biographical:

Mr. Stuckey's notes: And Bruxelles Church.

Custodial History:

For custodial history see the collection level description of the Lawrence Stuckey collection.

Scope and Content:

Image of old homestead, Bruxelles, Manitoba.

Notes: [Brandon SE includes communities south of Trans-Canada #1 highway

and east of PTH #10.]

Name Access: Bruxelles, Manitoba

Subject Access: churches

Storage Location: Lawrence Stuckey collection

Arrangement:

Mr. Stuckey put thirteen negatives in the same envelope. We have separated them and numbered them (369a) to (369m)].



### Church, Smart, Manitoba (2 miles north, 1 mile east of)

http://archives.brandonu.ca/en/permalink/descriptions11412

Part Of: RG 11 Lawrence Stuckey fonds

Creator: L.A. Stuckey

Description Level: Item
Series Number: 3.3

Item Number: 1-2002.3.3.CNR[149b]

Accession Number: 1-2002
GMD: graphic

Date Range: December 19, 1978; August 4, 1979

Physical Description: 2.25" x 2.25" (b/w)

Material Details: Negative

History / Biographical:

Stuckey's notes: St. George's, Elton district, built 1901.

Custodial History:

For custodial history see the collection level description of the Lawrence Stuckey collection.

Scope and Content:

Image of a church at Smart, Manitoba (2 miles north, 1 mile east), taken along the CNR mainline, Rivers substation.

Name Access: CNR

Smart, Manitoba

Subject Access: railways

Church buildings/Churches

Repro Restriction: The McKee Archives is the copyright holder of the Stuckey materials.

Storage Location: Lawrence Stuckey collection

Arrangement:

[Mr. Stuckey put three negatives in same envelope. We have separated them and numbered them (149a) to (149c)].

#### **Images**





# Old store building, Harte, Manitoba

http://archives.brandonu.ca/en/permalink/descriptions11413

Part Of: RG 11 Lawrence Stuckey fonds

Creator: L.A. Stuckey

Description Level: Item
Series Number: 3.3

Item Number: 1-2002.3.3.CNR[163b]

Accession Number: 1-2002 GMD: graphic

Date Range: December 12, 1978

Physical Description: 2.25" x 2.25" (b/w)

Material Details: Negative

Custodial History:

For custodial history see the collection level description of the Lawrence Stuckey collection.

Scope and Content:

Image of an old store building at Harte, Manitoba, taken along the CNR mainline, Rivers substation.

Name Access: CNR

Harte, Manitoba

Subject Access: railways

stores

Buildings

Repro Restriction: The McKee Archives is the copyright holder of the Stuckey materials.

Storage Location: Lawrence Stuckey collection

Arrangement:

[Mr. Stuckey put two negatives in same envelope. We have separated them and numbered them (163a) and (163b)].

#### **Images**



Lutheran church bell, Erickson, Manitoba



### http://archives.brandonu.ca/en/permalink/descriptions11613

Part Of: RG 11 Lawrence Stuckey fonds

Creator: L.A. Stuckey

Description Level: Item
Series Number: 3.3

Item Number: 1-2002.3.3.CNR[240c]

Accession Number: 1-2002 GMD: graphic

Date Range: January 29, 1979
Physical Description: 2.25" x 2.25" (b/w)

Material Details: Negative

History / Biographical:

Stuckey's notes: This bell came from Ukrainia church. Cost \$10,000.00.

Custodial History:

For custodial history see the collection level description of the Lawrence Stuckey collection.

Scope and Content:

Image of the Lutheran church bell, at Erickson, Manitoba, taken along the CNR line, Rossburn subdivision.

Notes: [The words substation and subdivision have both been used for Stuckey's

abbreviation sub. in Stuckey's rural archives collection].

Name Access: CNR

Erickson, Manitoba

Subject Access: railways

Church buildings/Churches

Repro Restriction: The McKee Archives is the copyright holder of the Stuckey materials.

Storage Location: Lawrence Stuckey collection

Arrangement:

[Mr. Stuckey put three negatives in same envelope. We have separated them and numbered them (240a) to (240c)].

#### **Images**





### The armoury

### http://archives.brandonu.ca/en/permalink/descriptions8623

Part Of: RG 11 Lawrence Stuckey fonds

Creator: Novelty Manufacturing & Art Printing Co., Montreal

Description Level: Item
Series Number: 3.9

Item Number: 1-2002.3.9.1

Accession Number: 1-2002
GMD: graphic
Date Range: c. 1916

Physical Description: 5.5" x 3.5" (colour)

Material Details: Postcard

History / Biographical:

The Armoury is located on the northeast corner of Victoria Avenue and 11th Street, with the main entrance facing north onto Victoria Avenue.

Scope and Content:

 $\label{tem:second} \mbox{tem is a postcard. The image is looking southwest and shows The Armoury - Brandon,}$ 

Manitoba.

Notes: The postcard was sent to Sam Gilmour, Riverview Hotel, Winnipeg,

Manitoba from his "girl" Jessie.

Name Access: Brandon Armoury

Subject Access: armouries

public buildings

Repro Restriction: The McKee Archives is the copyright holder for the Stuckey materials.

Storage Location: RG 5 photograph storage drawer

#### **Images**





# St. paul's presbyterian church

http://archives.brandonu.ca/en/permalink/descriptions8626

Part Of: RG 11 Lawrence Stuckey fonds
Creator: S.J. Farmer, Brandon, Manitoba

Description Level: Item
Series Number: 3.9

Item Number: 1-2002.3.9.4

Accession Number: 1-2002
GMD: graphic
Date Range: [n.d.]

Physical Description: 5.5" x 3.5" (colour)

Material Details: Postcard


Scope and Content:

Item is a postcard. Image is of St. Paul's Presbyterian Church - Brandon, Manitoba.

Repro Restriction: The McKee Archives is the copyright holder for the Stuckey materials.

Storage Location: RG 5 photograph storage drawer

### **Images**





# Presbyterian church

### http://archives.brandonu.ca/en/permalink/descriptions8628

Part Of: RG 11 Lawrence Stuckey fonds

Description Level: Item
Series Number: 3.9

Item Number:1-2002.3.9.6Accession Number:1-2002GMD:graphicDate Range:1909

Physical Description: 5.5" x 3.5" (b/w)

Material Details: Postcard

Scope and Content:

Item is a postcard. Image is of the Presbyterian Church - Oak Lake, MB.

Notes: Postcard is addressed to William Y. Roddick, Brandon Hills, MB from F.

Langton.

Repro Restriction: The McKee Archives is the copyright holder for the Stuckey materials.

Storage Location: RG 5 photograph storage drawer

#### **Images**





### First church united

### http://archives.brandonu.ca/en/permalink/descriptions8643

Part Of: RG 11 Lawrence Stuckey fonds

Creator: Lawrence Stuckey

Description Level: Item
Series Number: 3.9

Item Number: 1-2002.3.9.21

Accession Number: 1-2002
GMD: graphic
Date Range: c. 1966

Physical Description: 4.5" x 3.25" (b/w)

History / Biographical:

First Church United began as the First Methodist Church. It was renamed in c. 1925 and was located on the corner of 8th Street and Lorne Avenue, just south of the YMCA. From 1913-1919, A.E. Smith was the Methodist minister. The church was demolished c. 1975.

Scope and Content:

Photograph is looking northeast and shows First Church United.

Repro Restriction: The McKee Archives is the copyright holder for the Stuckey materials.

Location Original: 1-2002.3.1DB6(1)

Storage Location: RG 5 photograph storage drawer

### **Images**





### Forrest church

### http://archives.brandonu.ca/en/permalink/descriptions8656

Part Of: RG 11 Lawrence Stuckey fonds

Creator: Lawrence Stuckey

Description Level: Item
Series Number: 3.9

Item Number: 1-2002.3.9.34

Accession Number: 1-2002
GMD: graphic
Date Range: c. 1966

Physical Description: 4.5" x 3.25" (b/w)

Scope and Content:

Photograph shows Forrest Church in its original condition and location, about 5 miles

northwest of town.

Repro Restriction: The McKee Archives is the copyright holder for the Stuckey materials.

Storage Location: RG 5 photograph storage drawer

### **Images**





### Roman Catholic church - Rivers, Manitoba

http://archives.brandonu.ca/en/permalink/descriptions8686

Part Of: RG 11 Lawrence Stuckey fonds

Creator: Lawrence Stuckey

Description Level: Item
Series Number: 3.9

Item Number: 1-2002.3.9.66

Accession Number: 1-2002
GMD: graphic

Date Range: December 19, 1978

Physical Description: 8" x 10" (b/w)

Scope and Content:

Photograph shows the entrance to the Roman Catholic Church in Rivers, MB.

Notes: Corresponds with negative RA - CNR Mainline, Rivers Sub [143b].

Repro Restriction: The McKee Archives is the copyright holder for the Stuckey materials.

Storage Location: RG 5 photograph storage drawer

Related Material: RA - CNR Mainline, Rivers Sub [143a] to [143f].

#### **Images**





# Rivers Anglican church - Rivers, Manitoba

http://archives.brandonu.ca/en/permalink/descriptions8687

Part Of: RG 11 Lawrence Stuckey fonds

Creator: Lawrence Stuckey

Description Level: Item
Series Number: 3.9

Item Number: 1-2002.3.9.67

Accession Number: 1-2002 GMD: graphic

Date Range: December 19, 1978

Physical Description: 8" x 10" (b/w)

Scope and Content:

Photograph shows the back and a side of the Rivers Anglican Church in Rivers, MB.


Notes: Corresponds with negative RA - CNR Mainline, Rivers Sub [143c].

Repro Restriction: The McKee Archives is the copyright holder for the Stuckey materials.

Storage Location: RG 5 photograph storage drawer

Related Material: RA - CNR Mainline, Rivers Sub [143a] to [143f].

#### **Images**





# St. Mary's Anglican church and manse - Virden, Manitoba

http://archives.brandonu.ca/en/permalink/descriptions8689

Part Of: RG 11 Lawrence Stuckey fonds

Creator: Lawrence Stuckey

Description Level: Item
Series Number: 3.9

Item Number: 1-2002.3.9.69

Accession Number: 1-2002 GMD: graphic

Date Range: January 8, 1979

Physical Description: 8" x 10" (b/w)

History / Biographical:

The Anglican Church first became active in Virden in 1882. At that time services were held in the home of one of the parishioners. In August of 1885, the Canadian North West Land Company gave the Anglican community a parcel of land at the corner of Ninth Avenue and Queen Street. In December of 1885, a wood frame Church was constructed on the property. The parish of St. Mary the Virgin was officially created on April 20, 1886

The original church remained on the site until 1891, at which time it was sold and removed. The present church was then constructed on the site using field stones from the Assiniboine River valley. The stones were hauled to the site, split and put in position.. Construction began in 1892, with the corner stone being laid by Mrs. Nina Gertrude Watts, wife of the rector. A tin box containing newspapers, building plans and other items was also placed in the foundation at that time.

It is believed that the building's architect, Walter Chesterson of Winnipeg, designed St. Mary's from a small church located on the Isle of Wight.. The resulting structure is a basilica styled Church with a large stone tower at the south east corner, numerous stained glass windows and beautiful woodwork throughout.

It took some years to completely pay off the debt incurred in building, but the congregation persisted and as a result, the church was consecrated in 1905 by the Archbishop of Rupert's Land, the Right Reverend Samuel Prichard Matheson.

Since then, there have been additions built onto the original building, but during each expansion, great care was taken to preserve the look and feel of the original building. Included in these expansions were a fieldstone fence, the addition of a clostier and a entension of the roof to protect the sidewalk. The last major work done was upgrading the foundation under the tower. This was finished in the late 1970's.

The church is located at 633 9th Avenue South.

Scope and Content:

Photograph shows the church and manse.

Notes: Corresponds with negative RA - CPR Broadview Sub [41a]. There is a

common misconception that this house was the Anglican manse. Although it was built around the same time, it was never owned by the church and was always a private residence. (Source: Natalie Griffith, Virden resident). History/Bio information taken from the St. Mary's Anglican Church history page on the Community of Virden website,

available at:

http://virden.cimnet.ca/cim/187C2 3T178T4T628T5T1176.dhtm (August

7, 2008).

Repro Restriction: The McKee Archives is the copyright holder for the Stuckey materials.

Storage Location: RG 5 photograph storage drawer

Related Material: RA - CPR Broadview Sub [41a] to [41b].

**Images** 





# United church - Griswold, Manitoba

http://archives.brandonu.ca/en/permalink/descriptions8690

Part Of: RG 11 Lawrence Stuckey fonds

Creator: Lawrence Stuckey

Description Level: Item
Series Number: 3.9

Item Number: 1-2002.3.9.70

Accession Number: 1-2002
GMD: graphic

Date Range: January 22, 1979

Physical Description: 8" x 10" (b/w)

Scope and Content:

Photograph shows the back and one side of the United Church in Griswold, MB.

Notes: Corresponds with negative RA - CPR Broadview Sub [29b].

Repro Restriction: The McKee Archives is the copyright holder for the Stuckey materials.

Storage Location: RG 5 photograph storage drawer

Related Material: RA - CPR Broadview Sub [29a] to [29b].

### **Images**





### Church - Smart, Manitoba

http://archives.brandonu.ca/en/permalink/descriptions8700

Part Of: RG 11 Lawrence Stuckey fonds

Creator: Lawrence Stuckey

Description Level: Item
Series Number: 3.9

Item Number: 1-2002.3.9.82

Accession Number: 1-2002
GMD: graphic

Date Range: December 19, 1978

Physical Description: 8" x 10" (b/w)

History / Biographical:

Stuckey's notes: St. George's, Elton Dist. Built 1901.

Scope and Content:

Photograph shows the brick church and part of the cemetery behind it. The church was located 2 miles north and 1 mile east of Smart, MB.

Notes: Corresponds with negative RA - CNR Mainline, Rivers Sub. [149b]

Repro Restriction: The McKee Archives is the copyright holder for the Stuckey materials.

Storage Location: RG 5 photograph storage drawer

Related Material: RA - CNR Mainline, Rivers Sub. [149a] to [149c].

### **Images**





# All Saints Anglican church - Clanwilliam, Manitoba

http://archives.brandonu.ca/en/permalink/descriptions8702

Part Of: RG 11 Lawrence Stuckey fonds

Creator: Lawrence Stuckey

Description Level: Item
Series Number: 3.9

Item Number: 1-2002.3.9.84

Accession Number: 1-2002

GMD: graphic

Date Range: July 20, 1979
Physical Description: 8" x 10" (b/w)

History / Biographical:

Stuckey's notes: Built 1884.

Scope and Content:

Photograph shows the interior of All Saints Anglican Church in Clanwilliam, MB.

Notes: Corresponds with negative RA - CNR Rossburn Sub. [224e].

Repro Restriction: The McKee Archives is the copyright holder for the Stuckey materials.

Storage Location: RG 5 photograph storage drawer

Related Material: RA - CNR Rossburn Sub. [224a] to [224e].

### **Images**





# St. John's Anglican church - Rounthwaite, Manitoba

http://archives.brandonu.ca/en/permalink/descriptions8703

Part Of: RG 11 Lawrence Stuckey fonds

Creator: Lawrence Stuckey

Description Level: Item
Series Number: 3.9

Item Number: 1-2002.3.9.85

Accession Number: 1-2002
GMD: graphic

Date Range: October 22, 1978

Physical Description: 8" x 10" (b/w)

Scope and Content:

Photograph shows the interior of St. John's Anglican Church in Rounthwaite, MB.

Notes: Corresponds with negative RA - CNR Wawanesa Sub. [191c].

Repro Restriction: The McKee Archives is the copyright holder for the Stuckey materials.

Storage Location: RG 5 photograph storage drawer

Related Material: RA - CNR Wawanesa Sub. [191a] to [191c].

#### **Images**





### St. Mary's Roman Catholic church from CPR station

http://archives.brandonu.ca/en/permalink/descriptions8711

Part Of: RG 11 Lawrence Stuckey fonds

Creator: Lawrence Stuckey

Description Level: Item
Series Number: 3.9

Item Number: 1-2002.3.9.91

Accession Number: 1-2002
GMD: graphic

Date Range: March 5, 1989
Physical Description: 5" x 7" (b/w)

Scope and Content:

Photograph is looking north and shows the church and its front entrance.

Notes: Corresponds with negative 1-2002.3.9.DB4.

Repro Restriction: The McKee Archives is the copyright holder for the Stuckey materials.

Location Original: 1-2002.3.1DB4

Storage Location: RG 5 photograph storage drawer

#### **Images**





### Brandon Hills church choir

### http://archives.brandonu.ca/en/permalink/descriptions8724

Part Of: RG 11 Lawrence Stuckey fonds

Description Level: Item
Series Number: 3.9

Item Number: 1-2002.3.9.104

Accession Number: 1-2002
GMD: graphic
Date Range: 1905

Physical Description: 8" x 10" (b/w)

History / Biographical:

Stuckey's notes: Back row (L to R): Mrs. Alden Blight, Wes. Stewart, Bessie Waugh (nee Roddick, later Chapman), Mary Baker, Alden Blight. Front row (L to R): Rachael Baker, Aletha Blight, Mr. Waugh. Courtesy of J.V. Baker.

Scope and Content:

Portrait of the members of the Brandon Hills Church Choir.

Notes: Corresponds with negative 1-2002.3.9.OA2.

Repro Restriction: The McKee Archives is the copyright holder for the Stuckey materials.

Location Original: 1-2002.3.1OA2

Storage Location: RG 5 photograph storage drawer

### **Images**

