

S. J. McKee Archives



Promotion

http://archives.brandonu.ca/en/permalink/descriptions13586

Part Of: CKX fonds

Creator: CKX

Description Level: Item

Series Number: F

Item Number: 11-2010.P36e

Accession Number: 11-2010

GMD: graphic

Date Range: after 1954

Physical Description: 5" x 4" (b/w)

Material Details: Negative

Custodial History:

See fonds level of the CKX records for custodial history.

Scope and Content:

Image of a man walking down a street.

Name Access: CKX

Bass Storkland

Bottomley's

Subject Access: winter

persons

building exteriors

store exteriors

Trucks

clothing stores

financial services

Storage Location: CKX fonds - 2010 accessions

Images





Phipp's Jewelers

http://archives.brandonu.ca/en/permalink/descriptions13606

Part Of: CKX fonds

Creator: CKX

Description Level: Item

Series Number: P

Item Number: 11-2010.P29

Accession Number: 11-2010

GMD: graphic

Date Range: after 1954

Physical Description: 5" x 4" (b/w)

Material Details: Negative

Custodial History:

See fonds level of the CKX records for custodial history.

Scope and Content:

Image of a store display.

Name Access: CKX

Phipp's Jewelers

Subject Access: store exteriors

store displays jewelry stores businesses

Storage Location: CKX fonds - 2010 accessions

Images





Panorama Paint

http://archives.brandonu.ca/en/permalink/descriptions13607

Part Of: CKX fonds

Creator: CKX
Description Level: Item

Series Number: F

Item Number: 11-2010.P28

Accession Number: 11-2010

GMD: graphic

Date Range: after 1954

Physical Description: 2.5" x 2.5" (b/w)

Material Details: Negative

Custodial History:

See fonds level of the CKX records for custodial history.

Scope and Content:

Image of the Panorama Paint building.

Name Access: CKX

Panorama Paint

Electrolux

Subject Access: store exteriors

building exteriors


businesses

hardware stores

signs and signboards

Storage Location: CKX fonds - 2010 accessions

Images





S. Paler Jeweller (Minnedosa)

http://archives.brandonu.ca/en/permalink/descriptions13609

Part Of: CKX fonds

Creator: CKX

Description Level: Item

Series Number: P

Item Number: 11-2010.P27a

Accession Number: 11-2010

GMD: graphic

Date Range: after 1954

Physical Description: 5" x 4" (b/w)

Material Details: Negative

Custodial History:

See fonds level of the CKX records for custodial history.

Scope and Content:

Image of the S. Paler Jeweller building.

Name Access: CKX

S. Paler Jeweller

Subject Access: store exteriors


jewelry stores businesses

signs and signboards

building exteriors

Storage Location: CKX fonds - 2010 accessions

Images





Brandon Hardware Company Ltd.

http://archives.brandonu.ca/en/permalink/descriptions13695

Part Of: Fred McGuinness collection

Description Level: Item

Series Number: McG 9

Item Number: 20-2009.5

Accession Number: 20-2009

GMD: graphic

Date Range: [191-]

Physical Description: 8.5" x 6.5" (b/w)

Material Details: Reproduction

Scope and Content:

Photograph shows the Brandon Hardware Company Ltd. storefront at 641 Rosser Avenue on the corner of 7th Street. A billboard advertisement for Stephen's Pure Paints is on the 7th Street side of the building. A company delivery truck is parked on the street. Two men appear to be window shopping on the avenue side of the store.

Name Access: Brandon Hardware Company

Rosser Avenue

7th Street

Subject Access: storefront

store exteriors

hardware Trucks

Storage Location: RG 5 photograph storage drawer 2 (hanging photos)

Images





8th Street and Rosser Avenue intersection

http://archives.brandonu.ca/en/permalink/descriptions13701

Part Of: Fred McGuinness collection

Description Level: Item
Series Number: McG 9
Item Number: 20-2009.11

Accession Number: 20-2009
GMD: graphic
Date Range: [1906]

Physical Description: 6.5" x 4.25" (b/w)

Material Details: on matting

Physical Condition: Photograph is scratched and has been glued to a backing board that has

warped over time

Scope and Content:

Photograph shows street view of intersection of the 000 block of 8th Street and Rosser Avenue. Horse and buggies are travelling on both roads. Businesses on the east side of 8th Street from Pacific to Rosser Avenues are clearly visible and include: a Lunch Room (likely Aagaard's Lunch Counter), the Hotel Imperial Annex, Liverpool House (a boarding house), R.S. Thompson and Company Real Estate Office (Land Office), a barber shop (likely J. Coulter's), Frank Gowen photography studio, and Fleming's Drug Store. A possible street fair is in progress on Rosser Avenue. One man is surrounded by a crowd adjacent to the Fleming Block, another man stands on a soap box in the middle of the intersection, while a third man is standing behind a booth. Building construction appears to be happening on the west corner of 7th Street and Rosser Avenue.

Notes: Writing on the front of the photograph matting reads: 296. One

photograph (20-2009.12) is glued above and two others are glued on the

reverse side. Page appears to be from a photo album.

Name Access: Fleming Block

Fleming's Drug Store

Frank Gowen Photographer

Liverpool House

Hotel Imperial Annex

8th Street

Rosser Avenue

Aagaard's

R.S. Thompson

8th Street Bridge

Subject Access: Street scene

Transportation

downtown

storefronts

store exteriors

hotels

boarding houses

barber shops

restaurants

druggists

photographers

bridge

horses

dogs

land agents

Storage Location: RG 5 photograph storage drawer 2 (hanging photos)





Street scene 8th Street in winter

http://archives.brandonu.ca/en/permalink/descriptions13703

Part Of: Fred McGuinness collection

Description Level: ltem

Series Number: McG 9

Item Number: 20-2009.13

Accession Number: 20-2009

graphic

1906 Date Range:

Physical Description: 4.25" x 3.25" (b/w)

Material Details: on matting

Physical Condition: Photograph has been glued to a backing board that has warped over

time

History /

GMD:

Biographical:

On 16 November 1906, Manitoba was hit by a severe winter storm that began that Thursday evening and extended through the weekend. The Brandon Daily Sun ("Storm Extends Over a Large Territory," 17 Nov. 1906, 1) reported that rail and telegraph services had been disrupted, country roads were impassable, and business in town was at a stand still. Following the weekend, the daily reported the blizzard was one of the greatest in recent memory. CPR trains had been caught in drifts by Carberry and an express car had caught fire and was destroyed ("Worst Storm in Many Years," Brandon Daily Sun, 19 Nov. 1906, 1).

Scope and Content:

Photograph shows street view of intersection of the 000 block of 8th Street and Rosser Avenue in the winter. Businesses on the east side of 8th Street from Pacific to Rosser Avenues are clearly visible and include: a Lunch Room (likely Aagaard's Lunch Counter), the Hotel Imperial Annex, Liverpool House (a boarding house), R.S. Thompson and Company Real Estate Office (Land Office), a barber shop (likely J. Coulter's), Frank Gowen photography studio. Fleming's Drug Store on the corner of 8th Street and Rosser Avenue has been replaced by the Bank of Hamilton. The Imperial Hotel is visible on the west side of 8th Street. The 8th Street Bridge is visible in the background.

Notes: Writing on the front of the photograph matting reads: 338, November

> 1906. Page appears to be from a photo album. The photograph appears to be taken from the interior of a builing on the southwest corner of 8th

Street and Rosser Avenue.

Name Access: Fleming Block

Frank Gowen Photographer

Liverpool House Hotel Imperial Annex

8th Street

Rosser Avenue

Aagaard's

 $R.S.\ Thompson$

8th Street Bridge

Bank of Hamilton

Imperial Hotel

Subject Access: Street scene

downtown

storefronts

store exteriors

hotels

boarding houses

barber shops

restaurants

druggists

photographers

bridge

banks

winter

land agents

Storage Location: RG 5 photograph storage drawer 2 (hanging photos)

Images





Street scene 8th Street in winter

http://archives.brandonu.ca/en/permalink/descriptions13704

Part Of: Fred McGuinness collection

Description Level: Item

Series Number: McG 9

Item Number: 20-2009.14

Accession Number: 20-2009

GMD: graphic

Date Range: 1906

Physical Description: 4.25" x 3.25" (b/w)

Material Details: on matting

Physical Condition: Photograph has been glued to a backing board that has warped over

time

History / Biographical:

On 16 November 1906, Manitoba was hit by a severe winter storm that began that Thursday evening and extended through the weekend. The Brandon Daily Sun ("Storm Extends Over a Large Territory," 17 Nov. 1906, 1) reported that rail and telegraph services had been disrupted, country roads were impassable, and business in town was at a stand still. Following the weekend, the daily reported the blizzard was one of the greatest in recent memory. CPR trains had been caught in drifts by Carberry and an express car had caught fire and was destroyed ("Worst Storm in Many Years," Brandon Daily Sun, 19 Nov. 1906, 1).

Scope and Content:

Photograph shows street view of intersection of the 000 block of 8th Street and Rosser Avenue in the winter. Businesses on the east side of 8th Street from Pacific to Rosser Avenues are clearly visible and include: a Lunch Room (likely Aagaard's Lunch Counter), the Hotel Imperial Annex, Liverpool House (a boarding house), R.S. Thompson and Company Real Estate Office (Land Office), a barber shop (likely J. Coulter's), Frank Gowen photography studio. Fleming's Drug Store on the corner of 8th Street and Rosser Avenue has been replaced by the Bank of Hamilton. The Imperial Hotel is visible on the west side of 8th Street. The 8th Street Bridge is visible in the background. Men in winter coats and hats are crossing the street at the intersection. A horse-drawn sleigh is parked on 8th Street.

Notes: Writing on the front of the photograph matting reads: 340, after the storm

November 1906. Page appears to be from a photo album. The photograph appears to be taken from the interior of a builing on the

southwest corner of 8th Street and Rosser Avenue.

Name Access: Fleming Block

Frank Gowen Photographer

Liverpool House
Hotel Imperial Annex

8th Street

Rosser Avenue

Aagaard's

R.S. Thompson 8th Street Bridge

Bank of Hamilton

Imperial Hotel

Subject Access: Street scene

downtown storefronts

store exteriors

hotels

boarding houses barber shops restaurants

druggists

photographers

bridges banks winter

Transportation

sleighs storms land agents

Storage Location: RG 5 photograph storage drawer 2 (hanging photos)

Images





Coombs & Stewart general store c. 1881

http://archives.brandonu.ca/en/permalink/descriptions 13756

Part Of: Fred McGuinness collection

Description Level: Item
Series Number: McG 9
Item Number: 20-2009.67
Accession Number: 20-2009
GMD: graphic
Date Range: c.1881

Physical Description: 6.5" x 5" (b/w)

Material Details: on matting

Physical Condition: Photograph is stained and water damaged. A newspaper clipping about

William (Billy) Muir is glued to the top left hand corner of the mat. The image is exfoliated in the right hand corner. The negative has been

reverse printed.

History / Biographical:

Coombs & Stewart opened the first general store in Brandon in 1881, which was located on 6th Street and Pacific Avenue. According to G.F. Barker (Brandon: A City, 1977, 291), William (Billy) Muir worked at the store until he opened his own grocery store in 1888.

Custodial History:

Donated to Fred McGuinness by Allena Strath (nee Coombs).

Scope and Content:

Photograph shows the Coombs & Stewart general store located on the corner of Pacific Avenue and 6th Street. A group of men pose in front of the wood-framed store.

Notes: Back of photograph reads: One of first stores in Brandon, Coombs...[?]

Name Access: Coombs & Stewart

Pacific Avenue

6th Street

Wm. Muir General Grocer

Subject Access: Pioneers

general stores building exteriors store exteriors

horses

grocery stores

Brandon business buildings & facilities before 1940

Storage Location: RG 5 photograph storage drawer 2 (hanging photos)

Related Material: Lawrence Stuckey collection 1-2002.3.1E13

Images



William Muir General Grocer building

http://archives.brandonu.ca/en/permalink/descriptions13757

Part Of: Fred McGuinness collection

Description Level: Item
Series Number: McG 9



Item Number:20-2009.68Accession Number:20-2009GMD:graphicDate Range:post-1888Physical Description:4.5" x 7.5" (b/w)

Physical Condition: Matting is bent and has a thumbtack hole.

on matting

History / Biographical:

Material Details:

According to G.F. Barker (Brandon: A City, 1977, 291), William (Billy) Muir worked at Coombs & Stewart's on Pacific Avenue until he opened his own grocery store in 1888. The shop was located at 143-6th Street, Brandon, and was demolished for a parking lot in 1952.

Custodial History:

Donated to Fred McGuinness by Allena Strath (nee Coombs).

Scope and Content:

Photograph shows the "Wm. Muir General Grocer" building on 6th Street. Two men pose in the doorway of the store. The man on the left is likely William Muir. Barrels are lined on the boardwalk in front of the store. Apples and mason jars can be seen in the shop's windows.

Notes: Front of photograph reads: Sixth Street between Rosser - Princess. Back

of photograph reads: Billy Muir's Store, 143 6th Street Brandon - 57 years in business in this location. An address label affixed to the back of

the mat reads: Mrs. James Strath, Box 421, Souris, Man.

Name Access: Coombs & Stewart

Pacific Avenue

6th Street

Wm. Muir General Grocer

Subject Access: Pioneers

general stores building exteriors store exteriors grocery stores

Brandon business buildings & facilities before 1940

Storage Location: RG 5 photograph storage drawer 2 (hanging photos)

Related Material: Lawrence Stuckey collection 1-2002.3.1E18

Images





8th Street and Rosser Avenue intersection

http://archives.brandonu.ca/en/permalink/descriptions13768

Part Of: Fred McGuinness collection

Description Level: Item

Series Number: McG 9

Item Number: 20-2009.79

Accession Number: 20-2009

GMD: graphic

Date Range: [1906]

Physical Description: 4.25" x 3.25" (b/w)

Material Details: on matting

Physical Condition: Photograph is scratched and has been glued to a backing board that has

warped over time

Scope and Content:

Photograph shows street view of the northeast intersection of the 000 block of 8th Street and Rosser Avenue. Horse and buggies are parked along the east side of 8th Street. Businesses on the east side of 8th Street from Pacific to Rosser Avenues are clearly visible and include: a Lunch Room (likely Aagaard's Lunch Counter), the Hotel Imperial Annex, Liverpool House (a boarding house), R.S. Thompson and Company Real Estate Office (Land Office), a barber shop (likely J. Coulter's), Frank Gowen photography studio, and Fleming's Drug Store. A possible street fair is in progress on Rosser Avenue. One man is standing on a soap box and is surrounded by a crowd in the middle of 8th Street. Another man can be seen standing behind a booth on the northwest street corner. Building construction appears to be happening on the west corner of 8th Street and Rosser Avenue.

Notes: Writing on the front of the photograph matting reads: 297. One

photograph (20-2009.80) is glued below the photograph. Another photograph is glued on the reverse side. Page appears to be from a

photo album.

Name Access: Fleming Block

Fleming's Drug Store

Frank Gowen Photographer

Liverpool House

Hotel Imperial Annex

8th Street

Rosser Avenue

Aagaard's

R.S. Thompson

8th Street Bridge

Subject Access: Street scene

Transportation

downtown storefronts

store exteriors

hotels

boarding houses

barber shops

restaurants

druggists

photographers

bridge

horses

dogs

buggies

Storage Location: RG 5 photograph storage drawer 2 (hanging photos)

Images





Queen's Hotel on the corner of 10th Street and Rosser Avenue http://archives.brandonu.ca/en/permalink/descriptions13778

Part Of: Fred McGuinness collection

Description Level: Item
Series Number: McG 9

Item Number:20-2009.89Accession Number:20-2009GMD:graphicDate Range:1883

Physical Description: 7.25" x 4.25" (b/w)

Material Details: on matting

Physical Condition: Left hand corner of mat is bent. Mock-up instructions are written in pencil

at the bottom right hand corner. Portions of the photograph itself are

marked with pen.

History / Biographical:

The Queen's Hotel was located on the corner of Rosser Avenue and Tenth Street (Steen & Boyce, 1882. Brandon, Manitoba, Canada and Her Industries. Steen & Boyce Publishers Printers & Binders, 81.). Therefore this photo appears to display Rosser Avenue looking east. P.E. 11/06/09

Scope and Content:

Photograph shows early Rosser Avenue under construction between 9th Street and 10th Street in the 1880s. Buildings that line the avenue are wood framed and there are wooden boardwalks in front of a few structures. On the north side of Rosser Avenue signs for Fortier & Bucke Commission Agents and Transit House (Hotel) can be seen. On the south side of Rosser Avenue, the Queen's Hotel and Robinson Brothers and Company groceries and dry goods store are open for business. A family appears to be standing on the stoop at the dry goods store. A boy is lounging in the entryway of the Queen's Hotel. A man is standing on a wooden plank that extends across the dirt road of Rosser Avenue between the dry goods store and the commission agents' shop.

Notes: The back of the photograph reads: FRED McGUINNESS

Name Access: Queen's Hotel

Rosser Avenue

Fortier & Bucke Commision Agents

Transit House

Robinson Brothers and Company

Subject Access: downtown

construction

Brandon Street Scenes Before 1940

hotels

hardware stores street scenes store exteriors building exteriors grocery stores general stores

dry goods

Storage Location: RG 5 photograph storage drawer 2 (hanging photos)

Related Material: Lawrence Stuckey collection 1-2002.3.1C17

Images





Tenth Street looking towards CPR Station, Brandon, Man.

http://archives.brandonu.ca/en/permalink/descriptions13780

Part Of: Fred McGuinness collection

Description Level: Item

Series Number: McG 9

Item Number: 20-2009.91

Accession Number: 20-2009

GMD: graphic

Date Range: [1917-1919]

Physical Description: 5.5" x 3.5" (colour)

Material Details: postcard

History / Biographical:

According to Russ Gourluck (Silver Screens on the Prairie, Winnipeg: Great Plains Publications, 2012, 26), the Orpheum Theatre was in operation from 1917 to 1920 when it then became the Willis Theatre.

Scope and Content:

Postcard shows the 100 block of 10th Street facing north. The CPR train station can be seen at the end of 10th Street. The sign for the Rex Cafe is visible on the west side of 10th Street. On the east side of 10th Street, billboards for Campbell & Campbell furniture are visible as well as signs for Pianos and the Orpheum Theatre. Motorists and cyclists share the road. Street car tracks run the length of 10th Street.

Notes: Postcard was manufactured by T.B. [Tichnor Brothers, Inc., 1908-1987]

Cambridge, Massachusetts.

Name Access: 10th Street

CPR Station

Orpheum Theatre

Rex Cafe

Campbell & Campbell

Brandon Municipal Railway


Subject Access: street scenes

building exteriors store exteriors automobiles Transportation street cars

bicycles

Storage Location: RG 5 photograph storage drawer 2 (hanging photos)

Images





Brandon Wheat Market at Pacific Avenue and 10th Street

http://archives.brandonu.ca/en/permalink/descriptions13795

Part Of: Fred McGuinness collection

Description Level: Item
Series Number: McG 9

Item Number: 20-2009.104

Accession Number: 20-2009

GMD: graphic

Date Range: 1885

Physical Description: 9.25" x 7.25" (b/w)

Material Details: On matting

Physical Condition: Photograph is creased and scratched

Scope and Content:

Photograph shows the Brandon Wheat Market along Pacific Avenue on November 30, 1885. Farmers can be seen driving wagon teams loaded with bags of grain in line on Pacific Avenue from 10 Street to at least 7th Street. On the north side of Pacific Avenue the CPR Land Office and grain elevators are pictured. On the south side of Pacific Avenue, the general merchant/hardware store Bower, Blackburn, Mundell & Porter is situated on the corner of Pacific Avenue and 10th Street. A 10th Street sign is affixed to the merchants' store. On the east side of the general store, Edie House, the Grand View Hotel, and a Farmers' boarding and lodging house can be seen. Most of the buildings appear to be woodframed except for the Grand View, which is constructed of brick. Sidewalks appear to be in place on the south side of Pacific and snow dusts the streets. A baby swathed in winter clothing sits in a pram/baby carriage in front of the general store.

Notes: Writing on the front of the photograph reads: November 30th, 1885,

Brandon Wheat Market

Name Access: Bower, Blackburn, Mundell, & Porter

Edie House

Grand View Hotel
Pacific Avenue
10th Street

CPR Land Office

Brandon Wheat Market

Subject Access: horses

wagons

Transportation street scenes

hotels markets

Grain elevators downtown

Brandon business buildings & facilities before 1940

store exteriors

winter

general stores hardware stores

children

Storage Location: McGuinness oversize storage drawer (1-2015)
Related Material: Lawrence Stuckey collection 1-2002.3.1C3

Images





E.E. Lehigh Ltd.

http://archives.brandonu.ca/en/permalink/descriptions13796

Part Of: Fred McGuinness collection
Creator: Photograph: C.J. Smith

Description Level: Item
Series Number: McG 9

Item Number: 20-2009.105

Accession Number: 20-2009

GMD: graphic

Date Range: [1929-1931]

Physical Description: 9.5" x 7.5" (b/w)

Material Details: On matting

History / Biographical:

The 1901 Canadian Census places the Lehigh family near Brockville, Ontario, where Everett E. Lehigh (b. 19 May 1881) was farming with his widowed father Solon (b. 20 Aug 1849) and younger sister, Edna (b. 08 Feb 1884). The findagrave.com genealogical website identifies a Mary Wickware as marrying Everett E. Lehigh in Algonquin, Ontario, on 04 April 1905.

E.E. Lehigh appears in the Henderson's Brandon City Directories in 1919. By 1923, he was Vice-President of Motors Ltd., which had its shop on 151-7th Street. By 1925, Lehigh had taken over the garage, renaming it Lehigh Motors, which became the sole agent for McLaughlin Motor Cars. By 1927, Lehigh Motors had opened a second branch on 12th Street and Princess Avenue, which was formerly the Brandon Auto Garage. Lehigh had become the exclusive dealer for McLaughlin-Buick, Pontiac, and Oldsmobile motor cars.

It appears Lehigh moved his business, E.E. Lehigh Ltd., to 799 Pacific Avenue by 1929. By then, Lehigh had a head office in Winnipeg at 640 Portage Avenue where he served as president and was the provincial distributor for Rugby trucks and Durant cars. Although E.E. Lehigh had a residence in Brandon (325 - 14th Street), Mr. S.G. Cunningham was listed as the Brandon representative for Lehigh Motors Ltd. in the Henderson Directories. By 1931, E.E. Lehigh Ltd. had moved once again, this time to 151-153 - 9th Street.

E.E. Lehigh disappears from the Henderson's Brandon City Directory by 1933 and a Mrs. E.E. Lehigh (possibly Mary (Wickware) Lehigh, d.21 July 1943) is listed under the 14th Street residence. The 9th Street garage address is divided between Munns Taxi (151-9th Street) and Wheat City Auto Wreckers (153-9th Street.)

Custodial History:

Photograph was in possession of Mrs. Ruby Miles, who passed the image on to Fred McGuinness. McGuinness makes reference to Mrs. Miles and this photograph in his Sunbeams column (Source: F.A. Rosser, "Another interesting chat with a daughter of the plains," Brandon Sun 18 Aug 1981).

Scope and Content:

Photograph shows a group portrait of 33 individuals standing and seated in front of the business E.E. Lehigh Ltd., Brandon. The storefront window has a sign that reads: Durant Motor Cars, E.E. Lehigh Ltd., Brandon. The door to the business has Lehigh Motors stencilled on the window. The men are wearing jackets and ties, and there are three women, possibly clerical staff, wearing 1920s era dresses. The elderly man seated in the centre of the photograph, wearing a long-sleeved white dress shirt might be Everett E. Lehigh.

Notes: Writing on the front of the photograph is embossed: C.J. Smith

Name Access: E.E. Lehigh
Subject Access: garages
Transportation

Brandon business buildings & facilities before 1940

store exteriors

Storage Location: McGuinness oversize storage drawer (1-2015)

Related Material: Ruby Miles collection 14-2003

Images





Rosser Avenue, north side 900 block

http://archives.brandonu.ca/en/permalink/descriptions13799

Part Of: Fred McGuinness collection

graphic

Description Level: Item

Series Number: McG 9

Item Number: 20-2009.108

Accession Number: 20-2009

D 1 D 1000

Date Range: 1882

Physical Description: 7.25" x 4.25" (b/w)

Material Details: On matting

Physical Condition: Photograph has pen markings and publishing mark-up notes on front and

back of matting

Scope and Content:

GMD:

Photograph shows the north side of the 900-block of Rosser Avenue, facing west from 9th Street. All the shops appear to be woodframed buildings; the sidewalk has yet to be installed and wooden planks have been laid down in front of the shops. Visible storefronts include: (left to right): Leask & Rose, general merchants (at the 11th Street intersect); Fortier & Bucke - Manufacturers' Agents and CPR Express Co.; The New Era - real estate office; Imperial Bank of Canada; Durand & Macdonald Law Office, T.D. McLean - jeweller; Deacon & Hooper - grocers; and J. Barker Vosburgh - Surgeon & Dentist. The building in the foreground has Rosser Avenue and 9th Street street signs affixed above the entrance to the building. A chuckwagon is parked in front of Fortier & Bucke.

Notes: Writing on the front of the photograph reads: Brandon.

Name Access: Rosser Avenue

Leask & Rose

Fortier & Bucke Commision Agents

The New Era

Imperial Bank of Canada

T.D. McLean

W.A. McDonald soliciter

J. Barker Vosburgh

Deacon & Hooper

9th Street

Subject Access: Brandon business buildings & facilities before 1940

store exteriors street scenes

jewelry stores

jewellers

jewelry stores

signs and signboards

grocery stores general stores

banks

surgeons

dentists lawyers

grocery trade hardware stores

wagons

Storage Location: McGuinness oversize storage drawer (1-2015)
Related Material: Lawrence Stuckey collection 1-2002.3.1C18

Images





10th Street viewbook postcard

http://archives.brandonu.ca/en/permalink/descriptions13876

Part Of: Fred McGuinness collection

Creator: Printed by Photogelatine Engraving Co. Ltd., Ottawa

Description Level: Item
Series Number: McG 9

Item Number:20-2009.186Accession Number:20-2009GMD:graphicDate Range:1927-1929

Physical Description: 3.5" x 5.5" (colour)

Material Details: postcard

Scope and Content:

Photograph shows a street view of 10th Street facing north. There are many automobiles parked along the street and several pedestrians in summer dress are on the sidewalks and street. Visible business signs include: Hentzman & Co. Pianos (possibly belonging to J.J.H. McLean Co. Ltd.), the Strand Theatre, T & D Clothes, Campbell & Campbell, the CPR Station, and Bowling Alley and Billiards.

Notes: Part of "Souvenir of Brandon, Manitoba, Canada [viewbook], Printed by

Photogelatine Engraving Co. Limited, Ottawa." Dates obtained from the Burchill's Music Store Henderson's Brandon City Directory listings (1927-1929). Writing on the front of the photograph reads: 10th St., looking north

(C.P.R. Station at end of Street) Brandon, Man.

Name Access: 10th Street

Heintzman & Co. Pianos

CPR Station
Strand Theatre

Campbell & Campbell

T & D Clothes

Subject Access: downtown

street scenes
Transportation
automobiles

Brandon business buildings & facilities before 1940

store exteriors

theatres

Storage Location: RG 5 photograph storage drawer 2 (hanging photos)

Arrangement:

From 20-2009 photos

Images





Rosser Avenue viewbook postcard

http://archives.brandonu.ca/en/permalink/descriptions13877

Part Of: Fred McGuinness collection

Creator: Printed by Photogelatine Engraving Co. Ltd., Ottawa

Description Level: Item

Series Number: McG 9

Item Number: 20-2009.187

Accession Number: 20-2009
GMD: graphic
Date Range: 1927-1929

Physical Description: 3.5" x 5.5" (colour)

Material Details: postcard

Scope and Content:

Photograph shows the 700-block of Rosser Avenue facing west. Visible businesses on the north side of Rosser Avenue include: Burchill's Music Store, E.W. Woolworth Co. Ltd. 5-10 and 15 Cent Store in the E.E. Evans Block, Empire Hotel, and W.A. Paterson Drugs. Automobiles are parked on both sides of the avenue and at the time the photograph was taken, Rosser Avenue was a two-way street.

Notes: Part of "Souvenir of Brandon, Manitoba, Canada [viewbook], Printed by

Photogelatine Engraving Co. Limited, Ottawa." Dates obtained from the Burchill's Music Store Henderson's Brandon City Directory listings (1927-1929). Writing on the front of the photograph reads: Rosser St. [sic.] -

Brandon, Man.

Name Access: Rosser Avenue

Burchill's Music Store

Evans Block Empire Hotel

Subject Access: downtown

street scenes
Transportation
automobiles

Brandon business buildings & facilities before 1940

store exteriors

Storage Location: RG 5 photograph storage drawer 2 (hanging photos)

Arrangement:

From 20-2009 photos

Images





CPR Station viewbook postcard

http://archives.brandonu.ca/en/permalink/descriptions13878

Part Of: Fred McGuinness collection

Creator: Printed by Photogelatine Engraving Co. Ltd., Ottawa

Description Level: Item
Series Number: McG 9

Item Number: 20-2009.188
Accession Number: 20-2009

GMD: graphic

Date Range: 1927-1929

Physical Description: 3.5" x 5.5" (b/w)

Material Details: postcard

Scope and Content:

Photograph shows the CPR Train Station on Pacific Avenue and 10th Street.

Notes: Part of "Souvenir of Brandon, Manitoba, Canada [viewbook], Printed by

Photogelatine Engraving Co. Limited, Ottawa." Dates obtained from the Burchill's Music Store Henderson's Brandon City Directory listings (1927-

1929). Writing on the front of the photograph reads: CPR Station,

Brandon, Man.

Name Access: CPR Station
Subject Access: downtown

street scenes
Transportation
train stations

Brandon business buildings & facilities before 1940

store exteriors

Storage Location: RG 5 photograph storage drawer 2 (hanging photos)

Arrangement:

From 20-2009 photos

Images





Panorama of Brandon viewbook postcard

http://archives.brandonu.ca/en/permalink/descriptions13879

Part Of: Fred McGuinness collection

Creator: Printed by Photogelatine Engraving Co. Ltd., Ottawa

Description Level: Item
Series Number: McG 9

 Item Number:
 20-2009.189

 Accession Number:
 20-2009

 GMD:
 graphic

 Date Range:
 1927-1929

 Physical Description:
 3.5" x 5.5" (b/w)

Material Details: postcard

Scope and Content:

Photograph shows a panorama, bird's-eye-view of downtown Brandon, between Pacific and Rosser Avenues and 7th Street facing east. Photoraph likely taken from the McKenzie Seeds Building. Visible businesses include: Western Canada Flour Mills, Hanbury Hardware Co. Ltd., Cockshutt Plow Co., New Pacific Hotel, Gordon McKay Building, and Arlington Hotel.

Notes: Part of "Souvenir of Brandon, Manitoba, Canada [viewbook], Printed by

Photogelatine Engraving Co. Limited, Ottawa." Dates obtained from the Burchill's Music Store Henderson's Brandon City Directory listings (1927-

1929). Writing on the front of the photograph reads: Panorama of

Brandon, Man.

Name Access: Hanbury Hardware Co. Ltd.

New Pacific Hotel
Cockshutt Plow Co.
Gordon McKay Building

Arlington Hotel

Western Canada Flour Mills

Pacific Avenue Rosser Avenue

Subject Access: downtown

street scenes
Transportation
train stations

Brandon business buildings & facilities before 1940

store exteriors

hotels

hardware stores

Elevators

Storage Location: RG 5 photograph storage drawer 2 (hanging photos)

Arrangement:

From 20-2009 photos

Images

