

S. J. McKee Archives



Bowling alley sketch for 10th Street and Princess Avenue

http://archives.brandonu.ca/en/permalink/descriptions14237

Part Of: Joseph H. Hughes collection

Description Level: Item
Series Number: 3-1997.1
Item Number: 3-1997.1.46
Accession Number: 3-1997
Other Numbers: Hughes #47
GMD: graphic

Date Range: c.1950
Physical Description: 10" x 8" (b/w)

Physical Condition: good

Scope and Content:

Photograph shows a sketch of the intersection at 10th Street and Princess Avenue, Brandon, Manitoba facing northeast. A proposed two-storey bowling alley is situated on the northeast corner of 10th Street and Princess Avenue.

Name Access: 10th Street

Princess Avenue

Subject Access: bowling alleys

architecture architects

Storage Location: RG 5 photograph storage drawer

Images





Hughes residential properties - 12th Street and Louise Avenue

http://archives.brandonu.ca/en/permalink/descriptions14246

Part Of: Joseph H. Hughes collection

Creator: Photographer: C.J. Smith, Brandon

Description Level: Item

 Series Number:
 3-1997.1

 Item Number:
 3-1997.1.55

Accession Number: 3-1997

Other Numbers: Hughes #65
GMD: graphic

Date Range: [1911-1925]
Physical Description: 9.5" x 7.5" (b/w)

Material Details: on matting

Physical Condition: water marks on emulsive side of photograph

Scope and Content:

Photograph shows several residential units, identified as the 12th Street Terrace.

Notes: Photograph is stamped on the back: Huhges & Co. Ltd., 1009 Princess


Ave., Brandon, Man. Writing on back of photograph reads: 12th & Louise.

Name Access: Hughes & Co.
Subject Access: residences

residential streets

Storage Location: Hughes oversize drawer

Images





Hughes & Co., residential property

http://archives.brandonu.ca/en/permalink/descriptions14251

Part Of: Joseph H. Hughes collection
Creator: Photographer: C.J. Smith

Description Level: Item

 Series Number:
 3-1997.1

 Item Number:
 3-1997.1.60

Accession Number: 3-1997

Other Numbers: Hughes #61

GMD: graphic

Date Range: [1911-1925]

Physical Description: 7.5" x 9.5" (b/w)

Material Details: on matting

Physical Condition: Mat is water stained, emulsive surface is stained

Scope and Content:

Photograph shows a two-storey wood framed house surrounded by a wooden picket fence.

Notes: Photograph date based on years C.J. Smith worked in Brandon

Subject Access: residences

residential streets

Storage Location: Hughes oversize drawer

Images





Hughes & Co., residential property

http://archives.brandonu.ca/en/permalink/descriptions14252

Part Of: Joseph H. Hughes collection

Description Level: Item
Series Number: 3-1997.1
Item Number: 3-1997.1.61
Accession Number: 3-1997
Other Numbers: Hughes #62

GMD: graphic Date Range: [1900s]

Physical Description: 7.5" x 9.5" (b/w)

Material Details: on matting

Physical Condition: Mat is water stained, emulsive surface is stained, photograph is missing

bottom left corner

Scope and Content:

Photograph shows a two-storey brick duplex with wooden ornamental trim. The property has been identified as the 7th Street Terrace.

Notes: Back of photograph is stamped: Hughes & Co. Ltd., 1009 Princess Ave.,

Brandon, Man.

Subject Access: residences

residential streets

Storage Location: Hughes oversize drawer

Images





Parade on 10th Street

http://archives.brandonu.ca/en/permalink/descriptions14253

Part Of: Joseph H. Hughes collection
Creator: Photographer: C.J. Smith

Description Level: Item
Series Number: 3-1997.1
Item Number: 3-1997.1.62

Accession Number: 3-1997

Other Numbers: Hughes #63
GMD: graphic

Date Range: 1924

Physical Description: 7.5" x 9.5" (b/w)

Material Details: on matting

Physical Condition: Mat is scuffed

History / Biographical:

The Brandon Daily Sun (26 May 1924, 16) reported the annual church parade of Brandon Lodge 173 Sons of England was held on Sunday, May 25, 1924. The Brandon City Band lead the parade with H.J. Barter, P.P., serving as parade marshal. Over 100 members paraded to St. Mary's Church. Representatives from a variety of lodges participated, including Alexander, Neepawa, Souris, Wawanesa, and Lodge Carpenter Juveniles.

Scope and Content:

Photograph shows a parade travelling southwards on 10th Street between Rosser and Princess Avenues. A mounted rider wearing white appears to be leading the parade. A car draped with American and British flags follows. A band follows the vehicle. Individuals wearing white hats walk up the street.

Business visible on the west side (100-block) of 10th Street include: Doig, Rankin, & Robertson, Limited; Bowling Alley, Billiards; Olympia Cafe Candies. The second storey on the Hughes Building has not been erected. The Alexandra Block, Strathcona Block, Olympia Block are visible. A large Union Jack flys from the Canadian Pacific Station. Vehicles are diagonally parked on both sides of 10th Street.

Notes: Back of photograph is stamped: Hughes & Co. Ltd., 1009 Princess Ave.,

Brandon, Man. Date for photograph obtained from licence plates.

Name Access: Doig, Rankin & Robertson

Olympia Cafe Hughes Building Alexandra Block Strathcona Block 10th Street

Subject Access: parades

Brandon business buildings & facilities before 1940

cafes

street scenes

Storage Location: Hughes oversize drawer

Images





Hughes & Co. Lumber, founding members

http://archives.brandonu.ca/en/permalink/descriptions14254

Part Of: Joseph H. Hughes collection

Description Level: Item

 Series Number:
 3-1997.1

 Item Number:
 3-1997.1.63

 Accession Number:
 3-1997

Other Numbers: Hughes #56
GMD: graphic

GMD: graphic Date Range: [1900s]

Physical Description: 9.5" x 7.5" (b/w)

Material Details: on matting

Physical Condition: Mat is water stained.

Scope and Content:

Photograph shows a group of 10 men wearing heavy coats posing in front of Hughes & Co. Lumber located at 152 10th Street.

Notes: Back of photograph is stamped: Hughes & Co. Ltd., 1009 Princess Ave.,

Brandon, Man. Writing on the back of the photograph reads: Founders of

Hughes

Name Access: Hughes & Co. Lumber

Subject Access: Brandon business buildings & facilities before 1940

street scenes

portraits

Storage Location: Hughes oversize drawer

Images





Strathcona Block, H.Lamontagne & Co.

http://archives.brandonu.ca/en/permalink/descriptions14255

Part Of: Joseph H. Hughes collection

Creator: Photographer: Frank Gowen, Brandon

Description Level: Item

 Series Number:
 3-1997.1

 Item Number:
 3-1997.1.64

Accession Number: 3-1997

Other Numbers: Hughes #64
GMD: graphic
Date Range: 1905

Physical Description: 7.5" x 9.5" (b/w)

Material Details: on matting

Physical Condition: Mat is water stained, emulsive side is stained

Scope and Content:

Photograph shows the recently constructed Strathcona Block. H. Lamontagne & Co. Ltd., Wholesale, occupies the ground floor. Scaffolding is suspended from the north side of the building. Buildings have yet to be erected to the north and south sides of the Strathcona Block.

Notes: Back of photograph is stamped: Hughes & Co. Ltd., 1009 Princess Ave.,

Brandon, Man.

Name Access: Strathcona Block

H. Lamontange & Co.

Subject Access: Brandon business buildings & facilities before 1940

street scenes

portraits

Storage Location: Hughes oversize drawer

Images





Hughes residential property - Lorne Terrace

http://archives.brandonu.ca/en/permalink/descriptions14270

Part Of: Joseph H. Hughes collection
Creator: Photographer: C.J. Smith

Description Level: Item

 Series Number:
 3-1997.1

 Item Number:
 3-1997.1.72

Accession Number: 3-1997

Other Numbers: Hughes #74
GMD: graphic
Date Range: [1911-1925]

Physical Description: 9.75" x 7.75" (b/w)

Material Details: on matting

Physical Condition: Photograph is scratched, matting is watermarked

Scope and Content:

Photograph shows a three-storey multi-family brick house that appears to have at least four units. The structure also has a basement. A group of five men are posing on a stoop on the west side of the building. Sapplings have been planted on the boulevard in front the building.

Notes: Writing on the back of the photograph reads: Lorne Terrace, 12th and

Lorne, always in the Hughes Family.

Name Access: 12th Street

Lorne Avenue

Subject Access: residences

building exteriors residential streets street scenes

Storage Location: Hughes oversize drawer

Images





Hughes residential property - 7th Street Terrace

http://archives.brandonu.ca/en/permalink/descriptions14272

Part Of: Joseph H. Hughes collection
Creator: Photographer: C.J. Smith

Description Level: Item

 Series Number:
 3-1997.1

 Item Number:
 3-1997.1.74

 Accession Number:
 3-1997

Other Numbers: Hughes #73

GMD: graphic

Date Range: [1911-1925]

Physical Description: 9.5" x 7.5" (b/w)

Material Details: on matting

Physical Condition: Photograph is stained

Scope and Content:

Photograph shows a two-storey wood-framed duplex. The building appears to be situated on a corner. The front verandas have wooden ornamentation and a lattice fence separates the front yards. Flowers and viriginia creeper appear in flower beds along the side of one house.

Notes: The location has been identified as the 7th Street Terrace between Lorne


and Louise Avenues.

Subject Access: residences

building exteriors residential streets

Storage Location: Hughes oversize drawer

Images





Brandon train station

http://archives.brandonu.ca/en/permalink/descriptions14273

Part Of: Joseph H. Hughes collection
Creator: Photographer: Frank Gowen

Description Level: Item

 Series Number:
 3-1997.1

 Item Number:
 3-1997.1.75

Accession Number: 3-1997

Other Numbers: Hughes #71

GMD: graphic

Date Range: [1905-1911]

Physical Description: 9.5" x 7.5" (b/w)

Material Details: on matting

Physical Condition: Photograph is stained

Scope and Content:

Photograph shows a CPR passenger trains at the old Brandon train station. Carts/trolleys appear to be loaded with wooden crates and metal milk containers. Photograph was likely taken from the 8th Street Bridge. The ramp to the 8th Street Bridge can be seen on the ride of the photograph, where residences line Assiniboine Avenue.

Name Access: Assiniboine Avenue - Early Scene

8th Street Bridge

Subject Access: residences

building exteriors residential streets railway stations

railroads

Storage Location: Hughes oversize drawer

Images





Hughes residential property - Lorne Terrace

http://archives.brandonu.ca/en/permalink/descriptions14274

Part Of: Joseph H. Hughes collection
Creator: Photographer: C.J. Smith

Description Level: Item

 Series Number:
 3-1997.1

 Item Number:
 3-1997.1.76

Accession Number: 3-1997

Other Numbers: Hughes #75
GMD: graphic
Date Range: [1925]

Physical Description: 9.5" x 7.5" (b/w)

Material Details: on matting

Physical Condition: Photograph is scratche and scuffed. Top right corner is creased.

Scope and Content:

Photograph shows the three storey brick terraced property at 12th Street and Lorne Avenue. The entrance/stoop on the west side of the property appears to have been removed and the Lorne Street entrances have been modified (see 3-1997.72 for a comparison). Ivy is growing up the side of the house and the tree on the boulevard have grown and tower above the roof-line. A motor car is parked on Lorne Avenue in front the property.

Name Access: 12th Street

Lorne Avenue

Subject Access: residences

building exteriors

residential streets

Storage Location: Hughes oversize drawer

Images





Hughes residential property, 16th Street and Lorne Ave.

http://archives.brandonu.ca/en/permalink/descriptions14276

Part Of: Joseph H. Hughes collection
Creator: Photographer: Clark J. Smith

Description Level: Item

 Series Number:
 3-1997.1

 Item Number:
 3-1997.1.78

 Accession Number:
 3-1997

Other Numbers: Hughes #76
GMD: graphic
Date Range: [1911-1925]

Physical Description: 9.5" x 7.5" (b/w)

Material Details: on matting

Physical Condition: Photograph and matting are stained

Scope and Content:

Photograph shows a three-storey wood-framed home on the southwest corner of 16th Street and Louise Avenue.

Name Access: 16th Street


Louise Avenue

Subject Access: residences

residential streets

Storage Location: Hughes oversize drawer

Images





Hughes residential property

http://archives.brandonu.ca/en/permalink/descriptions14278

Part Of: Joseph H. Hughes collection

Description Level: Item
Series Number: 3-1997.1
Item Number: 3-1997.1.80
Accession Number: 3-1997

GMD: graphic

Physical Description: 7.25" x 9.5" (b/w)

Material Details: on matting

Physical Condition: Photograph and matting are stained

Hughes #77

[1920s]

Scope and Content:

Other Numbers:

Date Range:

Photograph shows a three-storey wood framed house with a front porch, second storey balcony, and third-storey gable and dormer winder. Saplings have been planted on the boulevard.

Subject Access: residences

building exteriors residential streets

Storage Location: Hughes oversize drawer

Images





Hughes residential properties

http://archives.brandonu.ca/en/permalink/descriptions14279

Part Of: Joseph H. Hughes collection

Description Level: Item
Series Number: 3-1997.1
Item Number: 3-1997.1.81

Accession Number: 3-1997

Other Numbers: Hughes #79

GMD: graphic Date Range: [1920s]

Physical Description: 9.5" x 7.25" (b/w)

Material Details: on matting

Physical Condition: Photograph and matting are stained

Scope and Content:

Photograph shows a two identical wood-framed homes. Both homes are three-stories, with wrap-around porches with a glassed-in sunroom and two gables with wooden sunburst ornamentation. The property on the right has curtains hanging in the porch, the other property has a striped blanket to block the sun. The properties are surrounded by a low chain-link/chicken wire-like fence with wooden posts. Saplings and grass have been planted on the boulevard in front of the properties. The road in front of the houses appears to be unpaved, while the curbs and sidewalks and appear to be concrete.

Subject Access: residences

building exteriors residential streets

Storage Location: Hughes oversize drawer

Images





Hughes residential property, 10th Street

http://archives.brandonu.ca/en/permalink/descriptions14280

Part Of: Joseph H. Hughes collection
Creator: Photographer: C.J. Smith

Description Level: Item

 Series Number:
 3-1997.1

 Item Number:
 3-1997.1.82

Accession Number: 3-1997

Other Numbers: Hughes #80
GMD: graphic
Date Range: [1911-1925]

Physical Description: 9.5" x 7.25" (b/w)

Material Details: on matting

Physical Condition: Photograph and matting are stained

Scope and Content:

Photograph shows a two-storey wood-framed house with front porch and sunroom. Above a rocking chair and chez lounge, a Union Jack and pennant hang on the exterior wall on the porch. A five-globed black iron street lamp is on the sidewalk in front of the property. The Wheat City Arena can be seen behind the residence.

Notes: Based on the presence of the arena, the location has been identified as

10th Street near Victoria Avenue.

Name Access: Wheat City Arena

Victoria Avenue

10th Street

Subject Access: residences

building exteriors

residential streets

Storage Location: Hughes oversize drawer

Images





Residential property, Brandon, Manitoba

http://archives.brandonu.ca/en/permalink/descriptions8345

Part Of: Joseph H. Hughes collection

Description Level: Item
Series Number: 3-1997.1
Item Number: 3-1997.1.1
Accession Number: 3-1997
GMD: graphic

Physical Description: 8" x 10" (b/w)

Physical Condition: good

Scope and Content:

Photograph of an Edwardian era family residence, south central Brandon.

Notes: Back of photograph is stamped: Hughes & Co. Ltd.

Subject Access: residential streets

residences

Storage Location: RG 5 photograph storage drawer

Images





Victorian row housing block, Brandon, Manitoba

http://archives.brandonu.ca/en/permalink/descriptions8371

Part Of: Joseph H. Hughes collection

Description Level: Item
Series Number: 3-1997.1
Item Number: 3-1997.1.2
Accession Number: 3-1997
GMD: graphic

Date Range: [1900s]

Physical Description: 7 3/4" x 10" (b/w)

Physical Condition: good

Scope and Content:

 $Photograph\ of\ an\ Victorian\ row\ housing\ block\ -\ possibly\ 7th\ Street\ 300-block,\ Brandon,$

Manitoba.

Notes: Writing on back of photograph reads: City 1295, Hughes Est.

Subject Access: residences

residential streets

Storage Location: RG 5 photograph storage drawer

Images





Northeast corner 10th Street and Princess Avenue, Brandon, Manitoba (1)

http://archives.brandonu.ca/en/permalink/descriptions8372

Part Of: Joseph H. Hughes collection

Description Level: Item
Series Number: 3-1997.1
Item Number: 3-1997.1.3
Accession Number: 3-1997
GMD: graphic
Date Range: 1962

Physical Description: 8" x 10" (b/w)

Physical Condition: good

Scope and Content:

Photograph of an northeast corner 10th Street and Princess Avenue and the rear of buildings facing 200 block on 9th Street. The business in foreground is Thunderbird Bowl. The rear of the Brandon Inn is in the background.

Notes: Photograph dated from "Tara's Bulba," the movie playing at the Strand

Theatre and similiar vehicles captured in the photograph.

Name Access: Thunderbird Bowl

10th Street

Subject Access: Brandon business buildings & facilities after 1940

bowling

Storage Location: RG 5 photograph storage drawer

Images





Northeast corner 10th Street and Princess Avenue, Brandon, Manitoba (2)

http://archives.brandonu.ca/en/permalink/descriptions8374

Part Of: Joseph H. Hughes collection

Description Level: Item
Series Number: 3-1997.1
Item Number: 3-1997.1.4
Accession Number: 3-1997
GMD: graphic
Date Range: 1962

Physical Description: 8" x 10" (b/w)

Physical Condition: good

Scope and Content:

Photograph shows a view of downtown Brandon from the northeast corner of 10th Street and Princess Avenue. Thunderbird Bowl is in the foreground. Painted advertisements on the sides of buildings include: The Mitrou's Cafe and Tea Room and Brandon Musical Supply Ltd. Vehicles parked on 10th Street are facing north.

Notes: Photograph dated from "Tara's Bulba," the movie playing at the Strand

Theatre and similiar vehicles captured in the photograph.

Name Access: Thunderbird Bowl

Mitrou Building

Brandon Musical Supply Ltd.

10th Street

Subject Access: downtowns

Brandon business buildings & facilities after 1940

Storage Location: RG 5 photograph storage drawer

Images





Northeast corner 10th Street and Princess Avenue, Brandon, Manitoba (3)

http://archives.brandonu.ca/en/permalink/descriptions8375

Part Of: Joseph H. Hughes collection

Description Level: Item
Series Number: 3-1997.1
Item Number: 3-1997.1.5
Accession Number: 3-1997
GMD: graphic
Date Range: 1962

Physical Description: 8" x 10" (b/w)

Physical Condition: good

Scope and Content:

Photograph shows the northeast corner of 10th Street and Princess Avenue facing east. In the background the following Brandon businesses can be seen: back of the Brandon Inn, B/A gas station, The Princess Cafe, and the Central Fire Hall.

Notes: Photograph dated from "Tara's Bulba," the movie playing at the Strand

Theatre and similiar vehicles captured in the photograph.

Name Access: Princess Cafe

Central Fire Station B/A Service Station Princess Avenue

Subject Access: street scenes

Brandon business buildings & facilities after 1940

Storage Location: RG 5 photograph storage drawer

Images

