

S. J. McKee Archives



Canadian Occidental Chemicals

http://archives.brandonu.ca/en/permalink/descriptions9705

Part Of: RG 11 Lawrence Stuckey fonds

Creator: L.A. Stuckey

Description Level: Item
Series Number: 3.1

Item Number: 1-2002.3.1HA15(1)

Accession Number: 1-2002 GMD: graphic

Date Range: August 26, 1992

Physical Description: 2 1/2" x 2 1/2"

Material Details: Negative

History / Biographical:

[Since its construction, this industrial chemical plant has been known as Hooker Chemicals, Canadian Occidental Chemicals, and Nexen Chemicals Canada. It is currently operated by Canexus Chemicals Canada. P.E. 03/07/09]

Custodial History:

For custodial history see the collection level description of the Lawrence Stuckey collection.

Scope and Content:

Canadian Occidental Chemicals

Notes: [Mr. Stuckey put two negatives in the same envelope. We have separated

them and numbered them HA15(1) and HA15(2).]

Name Access: Hooker Chemicals

Canadian Occidental Chemicals

Subject Access: chemicals

industrial chemicals
Brandon Industries

Repro Restriction: The McKee Archives is the copyright holder for the Stuckey materials.

Storage Location: Lawrence Stuckey collection

Images





Hooker Chemicals

http://archives.brandonu.ca/en/permalink/descriptions9707

Part Of: RG 11 Lawrence Stuckey fonds

Creator: D.L. Bottley

Description Level: Item
Series Number: 3.1

Item Number: 1-2002.3.1HA16

Accession Number: 1-2002
GMD: graphic
Date Range: [19-]

Physical Description: 2 1/2" x 2 1/2"

Material Details: Negative

History / Biographical:

[Since its construction, this industrial chemical plant has been known as Hooker Chemicals, Canadian Occidental Chemicals, and Nexen Chemicals Canada. It is currently operated by Canexus Chemicals Canada. P.E. 03/07/09]

Custodial History:

For custodial history see the collection level description of the Lawrence Stuckey collection.

Scope and Content:

Hooker Chemicals

Name Access: Hooker Chemicals

Canadian Occidental Chemicals


Subject Access: chemicals

industrial chemicals
Brandon Industries

Repro Restriction: The McKee Archives is the copyright holder for the Stuckey materials.

Storage Location: Lawrence Stuckey collection

Images





Western Co-op Fertilizers

http://archives.brandonu.ca/en/permalink/descriptions9704

Part Of: RG 11 Lawrence Stuckey fonds

3.1

Creator: L.A. Stuckey

Description Level: Item

Item Number: 1-2002.3.1HA14

Accession Number: 1-2002
GMD: graphic

Date Range: August 26, 1992

Physical Description: 2 1/2" x 2 1/2"

Material Details: Negative

Custodial History:

Series Number:

For custodial history see the collection level description of the Lawrence Stuckey collection.

Scope and Content:

Western Co-op [fertilizer distribution centre].


Name Access: Western Co-op Subject Access: chemicals

agricultural chemicals
Brandon Industries

Repro Restriction: The McKee Archives is the copyright holder for the Stuckey materials.

Storage Location: Lawrence Stuckey collection

Images





J.R. Simplot Co.

http://archives.brandonu.ca/en/permalink/descriptions9691

Part Of: RG 11 Lawrence Stuckey fonds

Creator: L.A. Stuckey

Description Level: Item
Series Number: 3.1

Item Number: 1-2002.3.1HA1(1)

Accession Number: 1-2002
GMD: graphic

Date Range: December 27, 1970

Physical Description: 2 1/2" x 2 1/2"

Material Details: Negative

Custodial History:

For custodial history see the collection level description of the Lawrence Stuckey collection.

Scope and Content:

J.R. Simplot Co. chemical plant

Notes: [Mr. Stuckey taped a print to the outside of the envelope. We have

numbered the negative HA1(1) and the print HA1(1a) and separated

them.]

Name Access: J.R. Simplot Co.

Subject Access: manufactured products

chemicals

agricultural chemicals
Brandon Industries

Repro Restriction: The McKee Archives is the copyright holder for the Stuckey materials.

Location Copy: 1-2002.3.9.49

Storage Location: Lawrence Stuckey collection

Images





J.R. Simplot Co.

http://archives.brandonu.ca/en/permalink/descriptions9692

Part Of: RG 11 Lawrence Stuckey fonds

Creator: L.A. Stuckey

Description Level: Item
Series Number: 3.1

Item Number: 1-2002.3.1HA1(1a)

Accession Number: 1-2002 GMD: graphic

Date Range: December 27, 1970

Physical Description: 2 1/2" x 2 1/2"

Material Details: Photograph

Custodial History:

For custodial history see the collection level description of the Lawrence Stuckey collection.

Scope and Content:

J.R. Simplot Co. chemical plant

Notes: [Mr. Stuckey taped a print to the outside of the envelope. We have

numbered the negative HA1(1) and the print HA1(1a) and separated

them.]

Name Access: J.R. Simplot Co.

Subject Access: manufactured products

chemicals

agricultural chemicals
Brandon Industries

Repro Restriction: The McKee Archives is the copyright holder for the Stuckey materials.

Storage Location: Lawrence Stuckey collection

Images



Brandon Sand & Brick Co.

http://archives.brandonu.ca/en/permalink/descriptions9656

Part Of: RG 11 Lawrence Stuckey fonds



Description Level: Item
Series Number: 3.1

Item Number: 1-2002.3.1H3

Accession Number: 1-2002
GMD: graphic

Date Range: [between 1904 and 1920]

Physical Description: 3 1/2" x 5"

Material Details: Negative

History / Biographical:

Brandon Sand & Brick Co. was better known as "Samson's Brick" for owner-proprietor Samson.

Plant located at 29th Street & Princess Avenue; Offices located in Smith Block.

Used Huennekes (German) system, whereby dried sand was mixed and ground with lime in a tube mill as water was added to slake the lime. The mixture was formed into bricks in a press, then steamed in a cylinder 6 ft. in diameter and 62 ft. long for 10 hours, under pressure of 120 psi, to form a compound like cement. Bricks were ready for use when taken from cylinder. (Ritchie, T. Canada Builds. pp. 219)

In addition to the Belvedere Apartments, many houses are faced with this brick. The rear of the 9th St. MTS building and others downtown buildings were also formed of it. Also used in interior walls of Prince Edward Hotel, Alexander School and many other buildings that were faced with more expensive brick. The product was so good, the plant's demise was likely caused by the post-WWI depression.(LAS)

Custodial History:

For custodial history see the collection level description of the Lawrence Stuckey collection.

Scope and Content:

Brandon Sand & Brick Co. (Samson's Brick)

Notes: Great Northern Railway enginehouse visible in background [Fred

McGuinness collection (20-2009)].

Name Access: Brandon Sand & Brick Co.

Samson's Brick

Subject Access: industrial minerals

lime sand bricks

Brandon Industries

Repro Restriction: The McKee Archives is the copyright holder for the Stuckey materials.

Storage Location: Lawrence Stuckey collection

Images





Manco Dairy Plant

http://archives.brandonu.ca/en/permalink/descriptions9702

Part Of: RG 11 Lawrence Stuckey fonds

Creator: L.A. Stuckey

Description Level: Item
Series Number: 3.1

Item Number: 1-2002.3.1HA11

Accession Number: 1-2002
GMD: graphic

Date Range: January 15, 1989

Physical Description: 2 1/2" x 2 1/2"

Material Details: Negative

History / Biographical:

Opened in 1988

Custodial History:

For custodial history see the collection level description of the Lawrence Stuckey collection.

Scope and Content:

New Manco dairy plant

Name Access: Manco Dairy Plant Subject Access: industrial buildings

dairies

dairy products

milk

Brandon Industries

Repro Restriction: The McKee Archives is the copyright holder for the Stuckey materials.

Storage Location: Lawrence Stuckey collection

Images



Cutting Ice from the Assiniboine River

http://archives.brandonu.ca/en/permalink/descriptions9668



Part Of: RG 11 Lawrence Stuckey fonds

Creator: L.A. Stuckey

Description Level: Item
Series Number: 3.1

Item Number: 1-2002.3.1H12(1)

Accession Number: 1-2002
GMD: graphic

Date Range: January 21, 1942

Physical Description: 2 1/2" x 2 1/2"

Material Details: Negative

History / Biographical:

These blocks of ice were used to fill the ice houses of the Wheat City Ice Co. (located north of Rosser Avenue on the west side of 15th Street, and south of Princess Avenue on the east side of 17th Street), the CPR icehouses (at the station and 3rd St. & Assiniboine Ave), and the CNR icehouse (at Forth Street and McTavish Avenue). In addition, large quantities of ice were shipped to smaller towns in railcars (usually old refrigerator cars).

Custodial History:

For custodial history see the collection level description of the Lawrence Stuckey collection.

Scope and Content:

Cutting ice from the Assiniboine River

Notes: This is one of five images that show the method in which ice is cut into

blocks and loaded onto sleighs or trucks. Note the large draft horses still

in use at this date.

[Mr. Stuckey put five negatives into the same envelope. We have

separated them and numbered them H12(1) to H12(5).]

Additional information provided by the Fred McGuinness collection (20-

2009).

Name Access: Cutting Ice from the Assiniboine River

Subject Access: ice


icehouses

Brandon Industries

Repro Restriction: The McKee Archives is the copyright holder for the Stuckey materials.

Storage Location: Lawrence Stuckey collection

Images





Cutting Ice from the Assiniboine River

http://archives.brandonu.ca/en/permalink/descriptions9669

Part Of: RG 11 Lawrence Stuckey fonds

Creator: L.A. Stuckey

Description Level: Item
Series Number: 3.1

Item Number: 1-2002.3.1H12(2)

Accession Number: 1-2002
GMD: graphic

Date Range: January 21, 1942

Physical Description: 2 1/2" x 2 1/2"

Material Details: Negative

History / Biographical:

These blocks of ice were used to fill the ice houses of the Wheat City Ice Co. (located north of Rosser Avenue on the west side of 15th Street, and south of Princess Avenue on the east side of 17th Street), the CPR icehouses (at the station and 3rd St. & Assiniboine Ave), and the CNR icehouse (at Forth Street and McTavish Avenue). In addition, large quantities of ice were shipped to smaller towns in railcars (usually old refrigerator cars).

Custodial History:

For custodial history see the collection level description of the Lawrence Stuckey collection.

Scope and Content:

Cutting ice from the Assiniboine River

Notes: This is one of five images that show the method in which ice is cut into

blocks and loaded onto sleighs or trucks. Note the large draft horses still

in use at this date.

[Mr. Stuckey put five negatives into the same envelope. We have

separated them and numbered them H12(1) to H12(5).]

Additional information provided by the Fred McGuinness collection (20-

2009).

Name Access: Cutting Ice from the Assiniboine River

Subject Access: ice

icehouses

Brandon Industries

Repro Restriction: The McKee Archives is the copyright holder for the Stuckey materials.

Storage Location: Lawrence Stuckey collection

Images





Cutting Ice from the Assiniboine River

http://archives.brandonu.ca/en/permalink/descriptions9670

Part Of: RG 11 Lawrence Stuckey fonds

Creator: L.A. Stuckey

Description Level: Item
Series Number: 3.1

Item Number: 1-2002.3.1H12(3)

Accession Number: 1-2002
GMD: graphic

Date Range: January 21, 1942

Physical Description: 2 1/2" x 2 1/2"

Material Details: Negative

History / Biographical:

These blocks of ice were used to fill the ice houses of the Wheat City Ice Co. (located north of Rosser Avenue on the west side of 15th Street, and south of Princess Avenue on the east side of 17th Street), the CPR icehouses (at the station and 3rd St. & Assiniboine Ave), and the CNR icehouse (at Forth Street and McTavish Avenue). In addition, large quantities of ice were shipped to smaller towns in railcars (usually old refrigerator cars).

Custodial History:

For custodial history see the collection level description of the Lawrence Stuckey collection.

Scope and Content:

Cutting ice from the Assiniboine River

Notes: This is one of five images that show the method in which ice is cut into

blocks and loaded onto sleighs or trucks. Note the large draft horses still

in use at this date.

[Mr. Stuckey put five negatives into the same envelope. We have

separated them and numbered them H12(1) to H12(5).]

Additional information provided by the Fred McGuinness collection (20-

2009).

Name Access: Cutting Ice from the Assiniboine River

Subject Access: ice


icehouses

Brandon Industries

Repro Restriction: The McKee Archives is the copyright holder for the Stuckey materials.

Storage Location: Lawrence Stuckey collection

Images





Cutting Ice from the Assiniboine River

http://archives.brandonu.ca/en/permalink/descriptions9671

Part Of: RG 11 Lawrence Stuckey fonds

Creator: L.A. Stuckey

Description Level: Item
Series Number: 3.1

Item Number: 1-2002.3.1H12(4)

Accession Number: 1-2002 GMD: graphic

Date Range: January 21, 1942

Physical Description: 2 1/2" x 2 1/2"

Material Details: Negative

History / Biographical:

These blocks of ice were used to fill the ice houses of the Wheat City Ice Co. (located north of Rosser Avenue on the west side of 15th Street, and south of Princess Avenue on the east side of 17th Street), the CPR icehouses (at the station and 3rd St. & Assiniboine Ave), and the CNR icehouse (at Forth Street and McTavish Avenue). In addition, large quantities of ice were shipped to smaller towns in railcars (usually old refrigerator cars).

Custodial History:

For custodial history see the collection level description of the Lawrence Stuckey collection.

Scope and Content:

Cutting ice from the Assiniboine River

Notes: This is one of five images that show the method in which ice is cut into

blocks and loaded onto sleighs or trucks. Note the large draft horses still

in use at this date.

[Mr. Stuckey put five negatives into the same envelope. We have

separated them and numbered them H12(1) to H12(5).]

Additional information provided by the Fred McGuinness collection (20-

2009).

Name Access: Cutting Ice from the Assiniboine River

Subject Access: ice

icehouses

Brandon Industries

Repro Restriction: The McKee Archives is the copyright holder for the Stuckey materials.

Storage Location: Lawrence Stuckey collection

Images





Cutting Ice from the Assiniboine River

http://archives.brandonu.ca/en/permalink/descriptions9672

Part Of: RG 11 Lawrence Stuckey fonds

Creator: L.A. Stuckey

Description Level: Item
Series Number: 3.1

Item Number: 1-2002.3.1H12(5)

Accession Number: 1-2002 GMD: graphic

Date Range: January 21, 1942

Physical Description: 2 1/2" x 2 1/2"

Material Details: Negative

History / Biographical:

These blocks of ice were used to fill the ice houses of the Wheat City Ice Co. (located north of Rosser Avenue on the west side of 15th Street, and south of Princess Avenue on the east side of 17th Street), the CPR icehouses (at the station and 3rd St. & Assiniboine Ave), and the CNR icehouse (at Forth Street and McTavish Avenue). In addition, large quantities of ice were shipped to smaller towns in railcars (usually old refrigerator cars).

Custodial History:

For custodial history see the collection level description of the Lawrence Stuckey collection.

Scope and Content:

Cutting ice from the Assiniboine River

Notes: This is one of five images that show the method in which ice is cut into

blocks and loaded onto sleighs or trucks. Note the large draft horses still

in use at this date.

[Mr. Stuckey put five negatives into the same envelope. We have

separated them and numbered them H12(1) to H12(5).]

Additional information provided by the Fred McGuinness collection (20-

2009).

Name Access: Cutting Ice from the Assiniboine River

Subject Access: ice

icehouses

Brandon Industries

Repro Restriction: The McKee Archives is the copyright holder for the Stuckey materials.

Storage Location: Lawrence Stuckey collection

Images





Spring Park Brick Pile

http://archives.brandonu.ca/en/permalink/descriptions9673

Part Of: RG 11 Lawrence Stuckey fonds

Creator: L.A. Stuckey

Description Level: Item
Series Number: 3.1

Item Number: 1-2002.3.1H13(1)

Accession Number: 1-2002 GMD: graphic

Date Range: September 22, 1974

Physical Description: 2 1/2" x 2 1/2"

Material Details: Negative

History / Biographical:

As a boy my father pointed out this pile of bricks, and pit beside it, and told me a small brick plant had been established here in the early days. The product was of poor quality and the business never became established. LAS.

Custodial History:

For custodial history see the collection level description of the Lawrence Stuckey collection.

Scope and Content:

Spring Park brick pile near the CPR grade

Notes: Located just south of the CPR mainline at Mile 3 [three miles west of

Brandon. P.E.]

[Mr. Stuckey put three negatives in same envelope. We have separated

them and numbered them H13(1), H13(2) and H13(3).]

Name Access: Spring Park Brick Pile

Subject Access: sand

bricks

Brandon Industries

Repro Restriction: The McKee Archives is the copyright holder for the Stuckey materials.

Storage Location: Lawrence Stuckey collection

Images





Spring Park Brick Pile

http://archives.brandonu.ca/en/permalink/descriptions9674

Part Of: RG 11 Lawrence Stuckey fonds

Creator: L.A. Stuckey

Description Level: Item

Series Number: 3.1

Item Number: 1-2002.3.1H13(2)

Accession Number: 1-2002 GMD: graphic

Date Range: September 22, 1974

Physical Description: 2 1/2" x 2 1/2"

Material Details: Negative

History / Biographical:

As a boy my father pointed out an old pile of bricks, and pit beside it, and told me a small brick plant had been established here in the early days. The product was of poor quality and the business never became established. LAS.

Custodial History:

For custodial history see the collection level description of the Lawrence Stuckey collection.

Scope and Content:

Area nearby the Spring Park brick pile

Notes: Located just south of the CPR mainline at Mile 3 [three miles west of

Brandon. P.E.]

[Mr. Stuckey put three negatives in same envelope. We have separated

them and numbered them H13(1), H13(2) and H13(3).]

Name Access: Spring Park Brick Pile

Subject Access: sand

bricks

Brandon Industries

Repro Restriction: The McKee Archives is the copyright holder for the Stuckey materials.

Storage Location: Lawrence Stuckey collection

Images





Spring Park Brick Pile

http://archives.brandonu.ca/en/permalink/descriptions9675

Part Of: RG 11 Lawrence Stuckey fonds

Creator: L.A. Stuckey

Description Level: Item
Series Number: 3.1

Item Number: 1-2002.3.1H13(3)

Accession Number: 1-2002 GMD: graphic

Date Range: September 22, 1974

Physical Description: 2 1/2" x 2 1/2"

Material Details: Negative

History /
Biographical:

As a boy my father pointed out an old pile of bricks, and pit beside it, and told me a small brick plant had been established here in the early days. The product was of poor quality and the business never became established. LAS.

Custodial History:

For custodial history see the collection level description of the Lawrence Stuckey collection.

Scope and Content:

Area nearby the Spring Park brick pile

Notes: Located just south of the CPR mainline at Mile 3 [three miles west of

Brandon. P.E.]

[Mr. Stuckey put three negatives in same envelope. We have separated

them and numbered them H13(1), H13(2) and H13(3).]

Name Access: Spring Park Brick Pile

Subject Access: sand

bricks

Brandon Industries

Repro Restriction: The McKee Archives is the copyright holder for the Stuckey materials.

Storage Location: Lawrence Stuckey collection

Images





McVicar Brick Plant

http://archives.brandonu.ca/en/permalink/descriptions9682

Part Of: RG 11 Lawrence Stuckey fonds

Description Level: Item
Series Number: 3.1

Item Number: 1-2002.3.1H18

Accession Number: 1-2002
GMD: graphic
Date Range: [189-]
Physical Description: 3 1/2" x 5"
Material Details: Negative

Custodial History:

For custodial history see the collection level description of the Lawrence Stuckey collection.

Scope and Content:

Dougald McVicar's Brick Plant

Notes: Located three miles south of Brandon

Photo courtesy of the Assiniboine Historical Society.

Name Access: McVicar Brick Plant

Subject Access: sand

bricks

Brandon Industries

Repro Restriction: The McKee Archives is the copyright holder for the Stuckey materials.

Storage Location: Lawrence Stuckey collection

Images





Imperial Oil Warehouse

http://archives.brandonu.ca/en/permalink/descriptions9695

Part Of: RG 11 Lawrence Stuckey fonds

3.1

Creator: L.A. Stuckey

Description Level: Item

Series Number:

Item Number: 1-2002.3.1HA5

Accession Number: 1-2002

GMD: graphic

Date Range: April 11, 1981

Physical Description: 2 1/2" x 2 1/2"

Material Details: Negative

History /
Biographical:
Built 1921

Custodial History:

For custodial history see the collection level description of the Lawrence Stuckey collection.

Scope and Content:

Imperial Oil Warehouse

Notes: Located on the east side of First Street, between Rosser and Pacific

Avenues.

Name Access: Imperial Oil
Subject Access: businesses
warehouses

Brandon Industries

Repro Restriction: The McKee Archives is the copyright holder for the Stuckey materials.

Storage Location: Lawrence Stuckey collection

Images





Gas Engine

http://archives.brandonu.ca/en/permalink/descriptions9659

Part Of: RG 11 Lawrence Stuckey fonds

Description Level: Item
Series Number: 3.1

Item Number: 1-2002.3.1H6

Accession Number: 1-2002
GMD: graphic
Date Range: 1913
Physical Description: 3 1/2" x 5"

Material Details: Negative

Custodial History:

For custodial history see the collection level description of the Lawrence Stuckey collection.

Scope and Content:

Gas engine made in Brandon by Manitoba Engines Limited

Notes: [This negative was produced using a previously published image from

"Brandon in the year 1913". P.E.]

Name Access: Gas Engine

Subject Access: manufactured products


engines

Brandon Industries

Repro Restriction: The McKee Archives is the copyright holder for the Stuckey materials.

Storage Location: Lawrence Stuckey collection

Images





Wm. Fleming - Water Dealer

http://archives.brandonu.ca/en/permalink/descriptions9681

Part Of: RG 11 Lawrence Stuckey fonds

Description Level: Item
Series Number: 3.1

Item Number: 1-2002.3.1H17

Accession Number: 1-2002
GMD: graphic
Date Range: [192-]
Physical Description: 3 1/2" x 5"
Material Details: Negative

History / Biographical:

William A. Fleming, Brandon's first water dealer, is said to have begun his business in 1881. He sold drinking water for 5 cents per pail from the 1920s through the mid 1930s. The source of his water was a well located on the east side of the 100 block of 12th Street. Fleming's business was taken over by two men with a water tank on a truck, and continued till 1946 when it was closed due to contamination.

Custodial History:

For custodial history see the collection level description of the Lawrence Stuckey collection.

Scope and Content:

Mr. Wm. Fleming, Water Dealer, with horse and water cart

Notes: Ad on cart: W.H. Mallett Jeweller Issuer of Marriage Licenses.

Photo courtesy of the Assiniboine Historical Society.

Name Access: Wm. Fleming - Water Dealer

Subject Access: water

water dealers

Brandon Industries

Repro Restriction: The McKee Archives is the copyright holder for the Stuckey materials.

Storage Location: Lawrence Stuckey collection

Images





Feed-Rite Mill

http://archives.brandonu.ca/en/permalink/descriptions9683

Part Of: RG 11 Lawrence Stuckey fonds

Creator: L.A. Stuckey

Description Level: Item
Series Number: 3.1

Item Number: 1-2002.3.1H19

Accession Number: 1-2002 GMD: graphic

Date Range: October 28, 1977

Physical Description: 2 1/2" x 2 1/2"

Material Details: Negative

Custodial History:

For custodial history see the collection level description of the Lawrence Stuckey collection.

Scope and Content:

Feed-Rite feed mill

Notes: Located near 17th Street East, on the CNR tracks

Name Access: Feed-Rite Mill

Subject Access: mills

feed mills

Brandon Industries

Repro Restriction: The McKee Archives is the copyright holder for the Stuckey materials.

Storage Location: Lawrence Stuckey collection

Images

