

# S. J. McKee Archives



### Aerial view: Brandon College campus

http://archives.brandonu.ca/en/permalink/descriptions8052

Part Of: Aerial views and campus photographs

Description Level: Item
Series Number: 2.1
Item Number: 2.1.121
GMD: graphic
Date Range: c. 1963
Physical Description: 10" x 8" (b/w)

Scope and Content:

View is southwest from the northeast corner of the Brandon College campus. Flora Cowan Hall is under construction.

### **Images**





http://archives.brandonu.ca/en/permalink/descriptions8055

Part Of: Aerial views and campus photographs

Description Level: Item
Series Number: 2.1
Item Number: 2.1.124
GMD: graphic
Date Range: c. 1963

Physical Description: 8" x 10" (b/w)

Physical Condition: A problem during development has obscured a portion of Kinsmen

Stadium and the southeast corner of the campus.

Scope and Content:

View is north from Victoria Avenue between 18th and 20th Streets to the railway tracks. Photograph shows Kinsmen Stadium, the College campus and a number of residential blocks.

### **Images**





http://archives.brandonu.ca/en/permalink/descriptions8056

Part Of: Aerial views and campus photographs

Description Level: Item
Series Number: 2.1
Item Number: 2.1.125
GMD: graphic
Date Range: c. 1963

Physical Description: 10" x 8" (b/w)

Scope and Content:

View is northeast from approximately the southwest corner of Victoria Avenue and 22nd Street to the Assiniboine River near 1st Street. Photograph shows the College campus, Kinsmen Stadium, residential blocks, downtown and the railway tracks.

### **Images**





http://archives.brandonu.ca/en/permalink/descriptions 8063

Part Of: Aerial views and campus photographs

Description Level: Item
Series Number: 2.1
Item Number: 2.1.132
GMD: graphic
Date Range: c. 1963

Physical Description: 10" x 8" (b/w)

Scope and Content:

View is northwest from the 400 block of 18th Street to the corner of 23rd Street and Rosser Avenue. Photograph shows the Brandon College campus (Flora Cowan Hall under construction) and residential blocks.

### **Images**





http://archives.brandonu.ca/en/permalink/descriptions8272

Part Of: Aerial views and campus photographs

Description Level: Item
Series Number: 2.1
Item Number: 2.1.1
GMD: graphic
Date Range: c. 1964

Physical Description: 4" x 5" (b/w)

Scope and Content:

Photograph is looking northwest from approximately the southeast corner of 18th Street and

Louise Avenue.

Name Access: Flora Cowan Residence
Subject Access: Aerial views Brandon College

### **Images**





http://archives.brandonu.ca/en/permalink/descriptions622

Part Of: Aerial views and campus photographs

Description Level: Item
Series Number: 2.1
Item Number: 2.1.20
GMD: graphic
Date Range: c. 1962

Physical Description: 10" x 8" (b/w)

Scope and Content:

View is northwest from approximately the corner of 18th Street and Louise Avenue.

Photograph shows the Brandon College campus after the completion of Flora Cowan Hall.

Notes: BUPC 2.1.24 is a smaller version of this photograph.

### **Images**





### Brandon College campus from the north

http://archives.brandonu.ca/en/permalink/descriptions957

Part Of: Aerial views and campus photographs

Description Level: Item
Series Number: 2.1
Item Number: 2.1.39
GMD: graphic
Date Range: c. 1950s

Physical Description: 4.5" x 2.75" (b/w)

Scope and Content:

View is southwest. Photograph shows: Clark Hall, the Brandon College Building and the Citizens' Science Building.

#### **Images**





### Aerial view: Brandon College campus looking northwest

http://archives.brandonu.ca/en/permalink/descriptions616

Part Of: Aerial views and campus photographs

Description Level: Item
Series Number: 2.1
Item Number: 2.1.24
GMD: graphic
Date Range: c. 1963
Physical Description: 5" x 4" (b/w)

Scope and Content:

View is northwest from approximately the corner of 18th Street and Louise Avenue.

Photograph shows the Brandon College campus after the completion of Flora Cowan Hall.

Notes: BUPC 2.1.20 is a larger version of this photograph.

#### **Images**





### Aerial view: Brandon College campus and Kinsmen Park

http://archives.brandonu.ca/en/permalink/descriptions621

Part Of: Aerial views and campus photographs

Description Level: Item
Series Number: 2.1
Item Number: 2.1.19
GMD: graphic
Date Range: c. 1962

Physical Description: 10" x 8" (b/w)

Physical Condition: The bottom right hand corner has been torn off. Both portions of the

photograph are stored together.

Scope and Content:

View is northwest from approximately 17th Street and Victoria Avenue. Photograph shows: the Brandon College campus and the Kinsmen Park and baseball diamond. Taken during construction of Flora Cowan Hall but before the Gymnasium was built.

### **Images**





http://archives.brandonu.ca/en/permalink/descriptions8046

Part Of: Aerial views and campus photographs

Description Level: Item
Series Number: 2.1
Item Number: 2.1.115
GMD: graphic
Date Range: late 1970s

Physical Description: 5" x 3.5" (colour)

Scope and Content:

View is southwest from approximately Princess Avenue and 17th Street. Photograph shows the Brandon University campus in fall, as well as the southwest portion of the city.

### **Images**





http://archives.brandonu.ca/en/permalink/descriptions8047

Part Of: Aerial views and campus photographs

Description Level: Item

Series Number: 2.1

Item Number: 2.1.116

GMD: graphic

Date Range: 1967-1969

Physical Description: 5" x 4" (colour)

Scope and Content:

View is south southwest from approximately the east corner of 18th Street and Princess Avenue. Photograph shows the Brandon University campus, Kinsmen Stadium, Earl Oxford school and a number of residential blocks, particularly southwest of 18th Street.

### **Images**





http://archives.brandonu.ca/en/permalink/descriptions8048

Part Of: Aerial views and campus photographs

Description Level: Item

Series Number: 2.1

Item Number: 2.1.117

GMD: graphic

Date Range: 1967-1969

Physical Description: 5" x 4" (colour)

Scope and Content:

View is southeast from approximatley 23rd Street and Rosser Avenue. Photograph shows the Brandon University campus, Kinsmen Stadium, Earl Oxford school, the Fair Grounds (including the Grandstand and Racetrack) and a number of residential blocks, particularly in the southeast part of the city.

### **Images**





http://archives.brandonu.ca/en/permalink/descriptions8049

Part Of: Aerial views and campus photographs

Description Level: Item
Series Number: 2.1
Item Number: 2.1.118
GMD: graphic
Date Range: 1967-1969

Physical Description: 5" x 3.5" (colour)

Scope and Content:

View is west from 17th Street between Louise and Princess Avenues. Photograph shows the Brandon University Campus, Fleming School and Coronation Park, as well as a number of residential blocks.

#### **Images**





### Aerial view: Brandon University campus

http://archives.brandonu.ca/en/permalink/descriptions8050

Part Of: Aerial views and campus photographs

Creator: Photographer: Sandy Black

Description Level: Item
Series Number: 2.1
Item Number: 2.1.119
GMD: graphic
Date Range: c. 2000

Physical Description: 8" x 5" (colour)

Scope and Content:

View is southwest from the 200 block of 17th Street. Photograph shows the Brandon University campus, Kinsmen Stadium, Fleming School and a number of residential blocks.



http://archives.brandonu.ca/en/permalink/descriptions8051

Part Of: Aerial views and campus photographs

Description Level: Item
Series Number: 2.1
Item Number: 2.1.120
GMD: graphic
Date Range: c. 1978

Physical Description: 7" x 5" (colour)

Scope and Content:

View is south southeast from approximatley Rosser Avenue and 21st Street. Photograph shows the Brandon University campus, Kinsmen Stadium, Earl Oxford School, the Fair Grounds (including the Grand Stand and Race Track), and a number of residential blocks.

### **Images**





http://archives.brandonu.ca/en/permalink/descriptions8053

Part Of: Aerial views and campus photographs

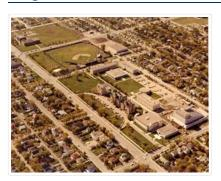
Description Level: Item
Series Number: 2.1
Item Number: 2.1.122
GMD: graphic
Date Range: c. 1967

Physical Description: 10" x 8" (colour)

Scope and Content:

View is south southwest from approximately the southwest corner of 18th Street and Princess Avenue. Photograph shows the University campus, Kinsmen Stadium, Earl Oxford School and residential blocks.

### **Images**





http://archives.brandonu.ca/en/permalink/descriptions8054

Part Of: Aerial views and campus photographs

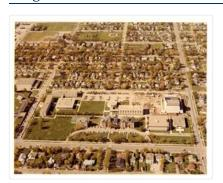
Description Level: Item
Series Number: 2.1
Item Number: 2.1.123
GMD: graphic
Date Range: c. 1967

Physical Description: 10" x 8" (colour)

Scope and Content:

View is west from 17th Street between Louise and Princess Avenues to approximalety 25th Street. Photograph shows the University campus, Fleming School, Coronation Park and residential blocks.

### **Images**





http://archives.brandonu.ca/en/permalink/descriptions8057

Part Of: Aerial views and campus photographs

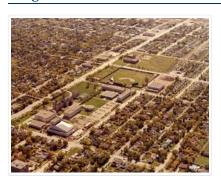
Description Level: Item
Series Number: 2.1
Item Number: 2.1.126
GMD: graphic
Date Range: c. 1967

Physical Description: 10" x 8" (colour)

Scope and Content:

View is southeast from north of the corner of Princess Avenue and 22nd Street to approximatley Brandon Avenue. Photograph shows the University campus, Kinsmen Stadium, Earl Oxford School, and residential blocks. Brandon Collegiate Institute (BCI) is visible in the upper left corner.

### **Images**





http://archives.brandonu.ca/en/permalink/descriptions8058

Part Of: Aerial views and campus photographs

Description Level: Item
Series Number: 2.1
Item Number: 2.1.127
GMD: graphic
Date Range: c. 1967

Physical Description: 10" x 8" (b/w)

Scope and Content:

View is west southwest from approximatley the northside of Princess Avenue just east of 18th Street. Photograph shows the University campus, part of Kinsmen Stadium and residential blocks.

### **Images**





http://archives.brandonu.ca/en/permalink/descriptions8059

Part Of: Aerial views and campus photographs

Description Level: Item
Series Number: 2.1
Item Number: 2.1.128
GMD: graphic
Date Range: c. 1967

Physical Description: 10" x 8" (b/w)

Scope and Content:

 $\label{thm:continuous} View is northwest from approximatley the southeast corner of 18th Street and Louise Avenue.$ 

Photograph shows the University campus and residential blocks.

### **Images**

