

# S. J. McKee Archives



# **Registration Day**

http://archives.brandonu.ca/en/permalink/descriptions1702

Part Of:	Brandon University Photograph Collection
Description Level:	ltem
Series Number:	6
File Number:	6.7.1
Item Number:	6.7.1
Date Range:	c. 1965
Physical Description:	b/w, 3.5" x 5.75"
Scope and Content:	
gymnasium. regestration day. Dr. Leo Liu	



# **Registration Day**

### http://archives.brandonu.ca/en/permalink/descriptions1703

Part Of:	Brandon University Photograph Collection
Description Level:	ltem
Series Number:	6
File Number:	6.7.2
Item Number:	6.7.2
Date Range:	c. 1965
Physical Description:	b/w, 5.25" x 7.25"
Scope and Content:	

Library reading room. registration day. Rodney Mykle, Prof. Norma Walmsley, registrar



# **Registration Day**

http://archives.brandonu.ca/en/permalink/descriptions1704

Part Of:	Brandon University Photograph Collection
Description Level:	ltem
Series Number:	6
File Number:	6.7.3
Item Number:	6.7.3
Date Range:	c. 1963-66
Physical Description:	b/w, 6.4" x 7.5"
Scope and Content:	

gymnasium. registration day: bill payment



# Registration Day

### http://archives.brandonu.ca/en/permalink/descriptions1705

Part Of:	Brandon University Photograph Collection
Description Level:	ltem
Series Number:	6
File Number:	6.7.4
Item Number:	6.7.4
Date Range:	c. 1963-66
Physical Description:	b/w, 6.25" x 7.5"
Scope and Content:	

co-ed recreation course. gymnasium. registration day. Mr. Nick Harasthy, Prof. D. Steeves, Prof. M. Marshall



### **Registration Day**

### http://archives.brandonu.ca/en/permalink/descriptions1706

Part Of:	Brandon University Photograph Collection
Description Level:	ltem
Series Number:	6
File Number:	6.7.5
Item Number:	6.7.5
Date Range:	c. early 1970s
Physical Description:	b/w, 3.5" x 5"
Scope and Content:	

gymnasium. registration day. Robert Ray: Sessional Lecturer, Agriculture (standing)



# Registration Day

http://archives.brandonu.ca/en/permalink/descriptions1707

Part Of:	Brandon University Photograph Collection
Description Level:	ltem
Series Number:	6
File Number:	6.7.6
Item Number:	6.7.6
Date Range:	c. early 1970s
Physical Description:	b/w, 5" x 8"
Coope and Contants	

Scope and Content:

astronomy/physics. registration day. Dr. Archie Miller, Dr. John Rice



# Registration Day

### http://archives.brandonu.ca/en/permalink/descriptions1709

Part Of:	Brandon University Photograph Collection
Description Level:	ltem
Series Number:	6
Item Number:	6.7.8
GMD:	graphic
Date Range:	post-1963
Physical Description:	5.25" x 7.25" (b/w)
Physical Condition:	Left side of the photograph has been trimmed.
Scope and Content:	

Photograph of three female students registaring as as residents of the Women's Residence at Brandon University. Behind counter: Flora Cowan.

Name Access:	Flora Cowan
Subject Access:	registration
	student activities
	campus life
Storage Location:	Faculty activities photo box





# Career Day

http://archives.brandonu.ca/en/permalink/descriptions3072

Part Of:	Brandon University Photograph Collection
Description Level:	ltem
Series Number:	7
File Number:	7.10.213
Item Number:	7.10.213
Date Range:	Fall 1989
Physical Description:	colour, 3.5" x 5"
Scope and Content:	
Career Day	



# English every day

### http://archives.brandonu.ca/en/permalink/specialcollections728

Part Of:	MG 2 2.15 George E Thorman Collection
Collection:	George E Thorman School Textbook Collection
Creator:	Johnson, Roy Ivan, 1889
	McGregor, Anne Laura, 1883
	Gunn, Mary Agnella, 1899
Description Level:	ltem
Item Number:	Archives 11-999-2-50
Item Number Range:	Archives 11-999-2-50
Responsibility:	by Roy Ivan Johnson, A. Laura McGregor and M. Agnella Gunn
Start Date:	[194?]
Date Range:	[194?]
Publication:	Toronot : Ginn and Compan
Publisher Series:	Daily-life english, junior series
Physical Description:	406 p. : ill. ; 23 cm
Notes:	Includes index
Subject Access:	English language Grammar
	English language Composition and exercises
Storage Location:	Box 2 - English
Storage Range:	Box 2 - English



# Prose of our day

### http://archives.brandonu.ca/en/permalink/specialcollections844

Part Of:	MG 2 2.15 George E Thorman Collection
Collection:	George E Thorman School Textbook Collection
Creator:	Gray, John Miller, 1850-1894
	Upjohn, Frank A
Description Level:	ltem
Item Number:	Archives 11-999-5-132
Item Number Range:	Archives 11-999-5-132
Responsibility:	selected and edited by John M. Gray and Frank A. Upjohn
Start Date:	c1940
Date Range:	c1940
Publication:	Toronto : The Macmillan company of Canada Limited
Publisher Series:	St. Martin's classics
Physical Description:	xiii, 331 p. ; 18 cm
Subject Access:	English prose literature 20th century
Storage Location:	Box 5 - Poetry
Storage Range:	Box 5 - Poetry



### Dominion Day on Rosser Avenue

### http://archives.brandonu.ca/en/permalink/descriptions13697

Part Of:	Fred McGuinness collection
Description Level:	Item
Series Number:	McG 9
Item Number:	20-2009.7
Accession Number:	20-2009
GMD:	graphic
Date Range:	1906
Physical Description:	6" x 4" (b/w)
Material Details:	on matting
Physical Condition:	Photographs have been glued to a backing board that has warped over time

#### Scope and Content:

Photograph shows street view of north side of Rosser Avenue, primarily the 700 block. Horse and buggies are travelling on the avenue and pedestrians fill the sidewalks. Union Jacks and English flags are mounted from the windows on the Fleming and Beaubier blocks. Flag banners are drapped across Rosser Avenue. Businesses visible in the Fleming Block include: Lowes Brothers Clothing and Spring Park Nurseries. Businesses visible in the Beaubier Block include the Empire Hotel. Businesses east of the Empire Hotel are grocer A.M. Percival and the Brandon Hardware Company. An advertisement for the Northern Bank is affixed to a telephone pole on the southside of the street.

Notes:	Writing on the front of the photograph matting reads: July 1 1906, 314. One photograph (20-2009.8) is glued below and another, 20-2009.6, is glued on the reverse side. Page appears to be from a photo album.
Name Access:	Fleming Block
	Lowes Brothers Clothing
	Spring Park Nurseries Limited
	Empire Hotel
	D.W. Beaubier Block
	A.M. Percival
	Brandon Hardware Company
	Rosser Avenue
Subject Access:	Street scene
	Transportation
	downtown
	grocers
	storefronts
	Dominion Day
	horses
Storage Location:	RG 5 photograph storage drawer 2 (hanging photos)

### Images





# Dominion Day on Rosser Avenue

# http://archives.brandonu.ca/en/permalink/descriptions13698

Part Of:	Fred McGuinness collection
Description Level:	Item
Series Number:	McG 9
Item Number:	20-2009.8
Accession Number:	20-2009
GMD:	graphic
Date Range:	1906
Physical Description:	6" x 4" (b/w)
Material Details:	on matting
Physical Condition:	Photographs have been glued to a backing board that has warped over time

#### Scope and Content:

Photograph shows street view of north side of Rosser Avenue, primarily the 700 block. Horse and buggies are travelling on the avenue and pedestrians fill the sidewalks. Union Jacks and English flags are mounted from the windows on the Fleming and Beaubier blocks. Flag banners are drapped across Rosser Avenue. Businesses visible in the Fleming Block include: Lowes Brothers Clothing and Spring Park Nurseries. Businesses visible in the Beaubier Block include the Empire Hotel. Businesses east of the Empire Hotel are grocer A.M. Percival and the Brandon Hardware Company. An advertisement for the Northern Bank is affixed to a telephone pole on the southside of the street. The street is lined with litter and a number of dogs can be seen roaming the area.

Notes:	Writing on the front of the photograph matting reads: 313 July 1906. One photograph (20-2009.8) is glued below and another, 20-2009.6, is glued on the reverse side. Page appears to be from a photo album.
Name Access:	Fleming Block
	Lowes Brothers Clothing
	Spring Park Nurseries Limited
	Empire Hotel
	D.W. Beaubier Block
	A.M. Percival
	Brandon Hardware Company
	Rosser Avenue
Subject Access:	Street scene
	Transportation
	downtown
	grocers
	storefronts
	Dominion Day
	dogs
	horses
Storage Location:	RG 5 photograph storage drawer 2 (hanging photos)





### Brandon University Day Care

http://archives.brandonu.ca/en/permalink/descriptions1685

Part Of:	Brandon University Photograph Collection
Description Level:	ltem
Series Number:	6
File Number:	6.5.30
Item Number:	6.5.30
Date Range:	c. 1980s
Physical Description:	b/w, 5.5" x 8.25"
Scope and Content:	

Brandon University Day Care (Kindergarten Activity). A child paints a picture



### Red banner day (Rosser Avenue)

### http://archives.brandonu.ca/en/permalink/descriptions13362

Part Of:	CKX fonds
Creator:	СКХ
Description Level:	ltem
Series Number:	R
Item Number:	11-2010.R93
Accession Number:	11-2010
GMD:	graphic
Date Range:	1963
Physical Description:	5" x 4" (b/w)
Material Details:	Negative
Custodial History:	

See fonds level of the CKX records for custodial history.

Scope and Content:

Image of a street in Brandon.

Name Access:

- Bank of Montreal
- Tip Top Tailors
- Ricki's Ladies' Ready to Wear Store
- **Binkley Motors**
- Dayton's

СКХ

- Clement Block
- Brandon Musical Supply

Subject Access:	building exteriors
	businesses
	signs and signboards
	retail trade
	winter
	clothing stores
	automobile dealerships
	cars
	persons
Storage Location:	CKX fonds - 2010 accessions

### Images

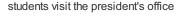




# Day Care Children visit the President

### http://archives.brandonu.ca/en/permalink/descriptions3042

Part Of:	Brandon University Photograph Collection
Description Level:	ltem
Series Number:	6
File Number:	6.10.13
Item Number:	6.10.13
Date Range:	c. mid-1980s
Physical Description:	15 negatives
Scope and Content:	
atudanta viait tha nr	acidant's office





### Medicine Hat Exhibition and Stampede - Parade Day 1

http://archives.brandonu.ca/en/permalink/descriptions14142

Part Of:	Fred McGuinness collection
Creator:	Photographer: Howard Heid, Medicine Hat News
Description Level:	ltem

Series Number:	McG 9
Item Number:	1-2015.211
Accession Number:	1-2015
GMD:	graphic
Date Range:	1962
Physical Description:	10" x 8" (b/w)
History /	

Biographical:

The Medicine Hat Exhibition and Stampede Parade Day was held on Thursday, July 19, 1962, at 9:30 a.m. The local newspaper reported that approximately 24,000 people were in attendance to see parade marshall Rod Ashburner leading 175 entries consisting of 90 floats, 75 horses, and 10 bands. There were 19 parade categories eligible for \$12,000 in prize money and included: junior and senior cowboys and cowgirls; fancy and Shetland ponies; sulky class open; comic, commercial, industrial and organizational floats; decorated cars; special ranch class; 4-H Clubs; and a non-competitive class.

The parade route started at Second St. and Allowance Ave., from Second St. to Ash Ave., north on Ash to First St. SE., from First St. S.E. to Fourth Ave., south to Second St. to South Railway St., south on South Railway St. to Third St., with a finish at McLeod Trail. A route map was published in the Medicine Hat News the day before the parade.

Aerial photographs of the parade were taken by Medicine Hat News photographer Howard Heid (1930-2005) from the private helicopter of John Bourn. Bourn was a pilot from Woodville, Wisconsin, who chartered his four-seater helicopter for sight-seers at exhibitions and stampedes across the county.

(Sources: Pat Currie, "Let 'Er Go!," Medicine Hat News, 19 July 1962,1; Harald Gunderson, "'Eye in the Sky' Best Parade View," Medicine Hat News, 19 July 1962,1; "Parade Starts at 9:30 Sharp," 18 July 1962)

#### Scope and Content:

Photograph shows an aerial view of the Medicine Hat Exhibition and Stampede Parade route, with a focus on Second Street SE. A residential area showing homes with extensive backyard gardens can be seen. The South Saskatchewan River can be see on the right of the photograph.

Notes:	This photograph shows the neighbourhood before rezoning and commercial development.
Name Access:	Medicine Hat
	South Saskatchewan River
Subject Access:	parades
	floats
	aerial photography
	aerial views
	street scenes
	gardens
Repro Restriction:	Subject to Canadian Copyright Law
Storage Location:	RG 5 photograph storage drawer 2 (hanging photos)
Arrangement:	
BR #3 Family photo	DS .





### Medicine Hat Exhibition and Stampede - Parade Day 2 http://archives.brandonu.ca/en/permalink/descriptions14143

Part Of:	Fred McGuinness collection
Creator:	Photographer: Howard Heid, Medicine Hat News
Description Level:	ltem
Series Number:	McG 9
Item Number:	1-2015.212
Accession Number:	1-2015
GMD:	graphic
Date Range:	1962
Physical Description:	10" x 8" (b/w)
History /	

Biographical:

The Medicine Hat Exhibition and Stampede Parade Day was held on Thursday, July 19, 1962, at 9:30 a.m. The local newspaper reported that approximately 24,000 people were in attendance to see parade marshall Rod Ashburner leading 175 entries consisting of 90 floats, 75 horses, and 10 bands. There were 19 parade categories eligible for \$12,000 in prize money and included: junior and senior cowboys and cowgirls; fancy and Shetland ponies; sulky class open; comic, commercial, industrial and organizational floats; decorated cars; special ranch class; 4-H Clubs; and a non-competitive class.

The parade route started at Second St. and Allowance Ave., from Second St. to Ash Ave., north on Ash to First St. SE., from First St. S.E. to Fourth Ave., south to Second St. to South Railway St., south on South Railway St. to Third St., with a finish at McLeod Trail. A route map was published in the Medicine Hat News the day before the parade.

Aerial photographs of the parade were taken by Medicine Hat News photographer Howard Heid (1930-2005) from the private helicopter of John Bourn. Bourn was a pilot from Woodville, Wisconsin, who chartered his four-seater helicopter for sight-seers at exhibitions and stampedes across the county.

(Sources: Pat Currie, "Let 'Er Go!," Medicine Hat News, 19 July 1962,1; Harald Gunderson, "'Eye in the Sky' Best Parade View," Medicine Hat News, 19 July 1962,1; "Parade Starts at 9:30 Sharp," 18 July 1962)


Scope and Content:

Photograph shows an aerial view of the Medicine Hat Exhibition and Stampede Parade route, with a focus on Second Street SE. Visible store signs include: China Wonderland, Grey Cup Cafe, Lane Bros. & Gibson Ltd., Joy's, Marshall's, Monarch, Gardener's Used Cars, Provincial Treasury Branch, Furvey's Furniture and Appliances, J.J. Moore & Son, Club Cafe, Black Hardware Ltd., Regency Billards, and Sair's Shoe Hospital.

Name Access:	Medicine Hat
	South Saskatchewan River
Subject Access:	parades
	floats
	aerial photography
	aerial views
	street scenes
Repro Restriction:	Subject to Canadian Copyright Law
Storage Location:	RG 5 photograph storage drawer 2 (hanging photos)
Arrangement:	

BR #3 Family photos

### Images





# Medicine Hat Exhibition and Stampede - Parade Day 3 http://archives.brandonu.ca/en/permalink/descriptions14144

Part Of:	Fred McGuinness collection
Creator:	Photographer: Howard Heid, Medicine Hat News
Description Level:	ltem
Series Number:	McG 9
Item Number:	1-2015.213
Accession Number:	1-2015
GMD:	graphic
Date Range:	1962
Physical Description:	10" x 8" (b/w)

#### History /

Biographical:

The Medicine Hat Exhibition and Stampede Parade Day was held on Thursday, July 19, 1962, at 9:30 a.m. The local newspaper reported that approximately 24,000 people were in attendance to see parade marshall Rod Ashburner leading 175 entries consisting of 90 floats, 75 horses, and 10 bands. There were 19 parade categories eligible for \$12,000 in prize money and included: junior and senior cowboys and cowgirls; fancy and Shetland ponies; sulky class open; comic, commercial, industrial and organizational floats; decorated cars; special ranch class; 4-H Clubs; and a non-competitive class.

The parade route started at Second St. and Allowance Ave., from Second St. to Ash Ave., north on Ash to First St. SE., from First St. S.E. to Fourth Ave., south to Second St. to South Railway St., south on South Railway St. to Third St., with a finish at McLeod Trail. A route map was published in the Medicine Hat News the day before the parade.

Aerial photographs of the parade were taken by Medicine Hat News photographer Howard Heid (1930-2005) from the private helicopter of John Bourn. Bourn was a pilot from Woodville, Wisconsin, who chartered his four-seater helicopter for sight-seers at exhibitions and stampedes across the county.

(Sources: Pat Currie, "Let 'Er Go!," Medicine Hat News, 19 July 1962,1; Harald Gunderson, "'Eye in the Sky' Best Parade View," Medicine Hat News, 19 July 1962,1; "Parade Starts at 9:30 Sharp," 18 July 1962)

Scope and Content:

Photograph shows an aerial view of the Medicine Hat Exhibition and Stampede Parade route, with a focus on the First Street SE and North Railway Street merge.

Notes:	This photograph appeared on the front page of The Medicine Hat News (19 July 1962).
Name Access:	Medicine Hat
	South Saskatchewan River
Subject Access:	parades
	floats
	aerial photography
	aerial views
	street scenes
Repro Restriction:	Subject to Canadian Copyright Law
Storage Location:	RG 5 photograph storage drawer 2 (hanging photos)
Arrangement:	
BR #3 Family photos	





# Medicine Hat Exhibition and Stampede - Parade Day 4

#### http://archives.brandonu.ca/en/permalink/descriptions14145

Part Of:	Fred McGuinness collection
Creator:	Photographer: Howard Heid, Medicine Hat News
Description Level:	ltem
Series Number:	McG 9
Item Number:	1-2015.214
Accession Number:	1-2015
GMD:	graphic
Date Range:	1962
Physical Description:	10" x 8" (b/w)
History /	

**Biographical:** 

The Medicine Hat Exhibition and Stampede Parade Day was held on Thursday, July 19, 1962, at 9:30 a.m. The local newspaper reported that approximately 24,000 people were in attendance to see parade marshall Rod Ashburner leading 175 entries consisting of 90 floats, 75 horses, and 10 bands. There were 19 parade categories eligible for \$12,000 in prize money and included: junior and senior cowboys and cowgirls; fancy and Shetland ponies; sulky class open; comic, commercial, industrial and organizational floats; decorated cars; special ranch class; 4-H Clubs; and a non-competitive class.

The parade route started at Second St. and Allowance Ave., from Second St. to Ash Ave., north on Ash to First St. SE., from First St. S.E. to Fourth Ave., south to Second St. to South Railway St., south on South Railway St. to Third St., with a finish at McLeod Trail. A route map was published in the Medicine Hat News the day before the parade.

Aerial photographs of the parade were taken by Medicine Hat News photographer Howard Heid (1930-2005) from the private helicopter of John Bourn. Bourn was a pilot from Woodville, Wisconsin, who chartered his four-seater helicopter for sight-seers at exhibitions and stampedes across the county.

(Sources: Pat Currie, "Let 'Er Go!," Medicine Hat News, 19 July 1962,1; Harald Gunderson, "'Eye in the Sky' Best Parade View," Medicine Hat News, 19 July 1962,1; "Parade Starts at 9:30 Sharp," 18 July 1962)


#### Scope and Content:

Photograph shows an aerial view of the Medicine Hat Exhibition and Stampede Parade route with a focus on the First Street SE. A number of gas stations and garages are visible along this route and include Texaco, Shell, Ford, and B/A. The Fraternal Order of Eagles lodge is also visible.

Notes:	This photograph appeared on the front page of The Medicine Hat News (19 July 1962).
Name Access:	Medicine Hat
	South Saskatchewan River
Subject Access:	parades
	floats
	aerial photography
	aerial views
	street scenes
	fraternal organizations
	garages
Repro Restriction:	Subject to Canadian Copyright Law
Storage Location:	RG 5 photograph storage drawer 2 (hanging photos)
Arrangement:	

BR #3 Family photos

#### Images





### Medicine Hat Exhibition and Stampede - Parade Day 5

http://archives.brandonu.ca/en/permalink/descriptions14146

Part Of:	Fred McGuinness collection
Creator:	Photographer: Howard Heid, Medicine Hat News
Description Level:	ltem
Series Number:	McG 9
Item Number:	1-2015.215

Accession Number:	1-2015
GMD:	graphic
Date Range:	1962
Physical Description:	10" x 8" (b/w)
History /	

Biographical:

The Medicine Hat Exhibition and Stampede Parade Day was held on Thursday, July 19, 1962, at 9:30 a.m. The local newspaper reported that approximately 24,000 people were in attendance to see parade marshall Rod Ashburner leading 175 entries consisting of 90 floats, 75 horses, and 10 bands. There were 19 parade categories eligible for \$12,000 in prize money and included: junior and senior cowboys and cowgirls; fancy and Shetland ponies; sulky class open; comic, commercial, industrial and organizational floats; decorated cars; special ranch class; 4-H Clubs; and a non-competitive class.

The parade route started at Second St. and Allowance Ave., from Second St. to Ash Ave., north on Ash to First St. SE., from First St. S.E. to Fourth Ave., south to Second St. to South Railway St., south on South Railway St. to Third St., with a finish at McLeod Trail. A route map was published in the Medicine Hat News the day before the parade.

Aerial photographs of the parade were taken by Medicine Hat News photographer Howard Heid (1930-2005) from the private helicopter of John Bourn. Bourn was a pilot from Woodville, Wisconsin, who chartered his four-seater helicopter for sight-seers at exhibitions and stampedes across the county.

(Sources: Pat Currie, "Let 'Er Go!," Medicine Hat News, 19 July 1962,1; Harald Gunderson, "'Eye in the Sky' Best Parade View," Medicine Hat News, 19 July 1962,1; "Parade Starts at 9:30 Sharp," 18 July 1962)

Scope and Content:

Photograph shows an aerial view of the Medicine Hat Exhibition and Stampede Parade route with a focus on the First Street SE and Ash Street. A residential area showing homes with extensive backyard gardens can be seen.

Notes:	This photograph shows the neighbourhood before rezoning and commercial development.
Name Access:	Medicine Hat
	South Saskatchewan River
Subject Access:	parades
	floats
	aerial photography
	aerial views
	street scenes
	gardens
Repro Restriction:	Subject to Canadian Copyright Law
Storage Location:	RG 5 photograph storage drawer 2 (hanging photos)
Arrangement:	
BR #3 Family photos	

