

S. J. McKee Archives



Citizens' Science Building, Brandon College Building and Clark Hall

http://archives.brandonu.ca/en/permalink/descriptions816

Part Of: Aerial views and campus photographs

Description Level: Item
Series Number: 2.1
Item Number: 2.1.142
GMD: graphic
Date Range: October 1981

Physical Description: 8" x 10" (b/w)

Scope and Content:

Photograph is looking northwest probably from the John R. Brodie Science Centre and shows the Citzens' Science Building, the Brandon College Building, Clark Hall and a portion of the driveway and grounds in front of the buildings.

Images





Aerial view: Brandon College Building

http://archives.brandonu.ca/en/permalink/descriptions606

Part Of: Aerial views and campus photographs

Description Level: Item
Series Number: 2.1
Item Number: 2.1.13
GMD: graphic
Date Range: c. 1988

Physical Description: 3.5" x 5" (colour)

Scope and Content:

View is north northeast. Photograph shows the Brandon College Building in the foreground with the Education Building and North Hill in the background. Photo was taken from the roof of McMaster Hall.

Images





Aerial view: Clark Hall, Education Building, Student Union Building

http://archives.brandonu.ca/en/permalink/descriptions612

Part Of: Aerial views and campus photographs

Description Level: Item

Series Number: 2.1

Item Number: 2.1.17

GMD: graphic

Date Range: c. 1960s

Physical Description: 10" x 8" (b/w)

Scope and Content:

View is northeast, taken from the John R. Brodie Science Centre. Photograph shows: the Brandon College Building, the Student Services H-Hut, the Education Building, and the Student Union Building (Citizens' Science Building), as well as 18th Street and some houses. The trailer to the south of the Education Building was a Canada Manpower office in the 1960s. It was latter moved over by the Gymnasium, where it became the Quill office.

Images





Aerial view: Brandon College and Original Music Building

http://archives.brandonu.ca/en/permalink/descriptions603

Part Of: Aerial views and campus photographs

Description Level: Item
Series Number: 2.1
Item Number: 2.1.10
GMD: graphic
Date Range: c. 1965
Physical Description: 5" x 4" (b/w)

Scope and Content:

View is west southwest from 17th Street and Princess Avenue. Photograph shows: Clark Hall, A.E. McKenzie Building and original Music Building.

Images





Aerial view: Evans Theatre, McKenzie Building, WMCA

http://archives.brandonu.ca/en/permalink/descriptions609

Part Of: Aerial views and campus photographs

Description Level: Item
Series Number: 2.1
Item Number: 2.1.16
GMD: graphic
Date Range: c. 1970s

Physical Description: 10" x 8" (b/w)

Scope and Content:

View is northwest. Photograph shows: J.R.C. Evans Lecture Theater, A.E. McKenzie Building, and Western Manitoba Centennial Auditorium (WMCA).

Images





Aerial view: John R. Brodie Science Centre roof greenhouse

http://archives.brandonu.ca/en/permalink/descriptions608

Part Of: Aerial views and campus photographs

Description Level: Item
Series Number: 2.1
Item Number: 2.1.15
GMD: graphic
Date Range: c. 1970s

Physical Description: 8" x 10" (b/w)

Scope and Content:

View is southeast and was probably taken from the roof of McMaster Hall. Photograph shows the greenhouse situated on top of the John R. Brodie Science Centre.

Images





http://archives.brandonu.ca/en/permalink/descriptions605

Part Of: Aerial views and campus photographs

Description Level: Item
Series Number: 2.1
Item Number: 2.1.12
GMD: graphic
Date Range: c. 1969

Physical Description: 3.5" x 3.5" (b/w)

Scope and Content:

View is northeast. Brandon University campus and some of the surrounding residential areas.

Images





http://archives.brandonu.ca/en/permalink/descriptions607

Part Of: Aerial views and campus photographs

Description Level: Item
Series Number: 2.1
Item Number: 2.1.14
GMD: graphic
Date Range: c. 1970
Physical Description: 5" x 3" (b/w)

Scope and Content:

View is north northwest from the roof of Flora Cowan Hall (?). Photograph shows: the J.R.C. Evans Lecture Theatre, the A.E. McKenzie Building and the Western Manitoba Centennial Auditorium as well as a number of houses on 20th Street.

Images





http://archives.brandonu.ca/en/permalink/descriptions618

Part Of: Aerial views and campus photographs

Description Level: Item
Series Number: 2.1
Item Number: 2.1.26
GMD: graphic
Date Range: c. 1969

Physical Description: 3.5" x 3.5" (b/w)

Scope and Content:

Taken from an airplane, photograph is looking northwest from approximatley 15th Street and Louise Avenue. Shown are a number of residential blocks, the Brandon University campus, the railroad tracks and the Assiniboine River to approximatley 34th Street.

Images





http://archives.brandonu.ca/en/permalink/descriptions619

Part Of: Aerial views and campus photographs

Description Level: Item
Series Number: 2.1
Item Number: 2.1.27
GMD: graphic
Date Range: c. 1969

Physical Description: 3.5" x 3.5" (b/w)

Scope and Content:

Taken from an airplane, photograph is looking north northwest from almost right above the Brandon University campus.

Images





http://archives.brandonu.ca/en/permalink/descriptions622

Part Of: Aerial views and campus photographs

Description Level: Item
Series Number: 2.1
Item Number: 2.1.20
GMD: graphic
Date Range: c. 1962

Physical Description: 10" x 8" (b/w)

Scope and Content:

View is northwest from approximately the corner of 18th Street and Louise Avenue.

Photograph shows the Brandon College campus after the completion of Flora Cowan Hall.

Notes: BUPC 2.1.24 is a smaller version of this photograph.

Images





http://archives.brandonu.ca/en/permalink/descriptions8047

Part Of: Aerial views and campus photographs

Description Level: Item

Series Number: 2.1

Item Number: 2.1.116

GMD: graphic

Date Range: 1967-1969

Physical Description: 5" x 4" (colour)

Scope and Content:

View is south southwest from approximately the east corner of 18th Street and Princess Avenue. Photograph shows the Brandon University campus, Kinsmen Stadium, Earl Oxford school and a number of residential blocks, particularly southwest of 18th Street.

Images





http://archives.brandonu.ca/en/permalink/descriptions8048

Part Of: Aerial views and campus photographs

Description Level: Item

Series Number: 2.1

Item Number: 2.1.117

GMD: graphic

Date Range: 1967-1969

Physical Description: 5" x 4" (colour)

Scope and Content:

View is southeast from approximatley 23rd Street and Rosser Avenue. Photograph shows the Brandon University campus, Kinsmen Stadium, Earl Oxford school, the Fair Grounds (including the Grandstand and Racetrack) and a number of residential blocks, particularly in the southeast part of the city.

Images





http://archives.brandonu.ca/en/permalink/descriptions8049

Part Of: Aerial views and campus photographs

Description Level: Item
Series Number: 2.1
Item Number: 2.1.118

GMD: graphic

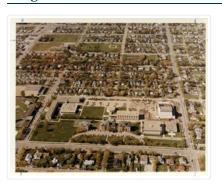
Date Range: 1967-1969

Physical Description: 5" x 3.5" (colour)

Scope and Content:

View is west from 17th Street between Louise and Princess Avenues. Photograph shows the Brandon University Campus, Fleming School and Coronation Park, as well as a number of residential blocks.

Images





http://archives.brandonu.ca/en/permalink/descriptions8051

Part Of: Aerial views and campus photographs

Description Level: Item
Series Number: 2.1
Item Number: 2.1.120
GMD: graphic
Date Range: c. 1978

Physical Description: 7" x 5" (colour)

Scope and Content:

View is south southeast from approximatley Rosser Avenue and 21st Street. Photograph shows the Brandon University campus, Kinsmen Stadium, Earl Oxford School, the Fair Grounds (including the Grand Stand and Race Track), and a number of residential blocks.

Images





http://archives.brandonu.ca/en/permalink/descriptions8052

Part Of: Aerial views and campus photographs

Description Level: Item
Series Number: 2.1
Item Number: 2.1.121
GMD: graphic
Date Range: c. 1963

Physical Description: 10" x 8" (b/w)

Scope and Content:

View is southwest from the northeast corner of the Brandon College campus. Flora Cowan Hall is under construction.

Images





http://archives.brandonu.ca/en/permalink/descriptions8053

Part Of: Aerial views and campus photographs


Description Level: Item
Series Number: 2.1
Item Number: 2.1.122
GMD: graphic
Date Range: c. 1967

Physical Description: 10" x 8" (colour)

Scope and Content:

View is south southwest from approximately the southwest corner of 18th Street and Princess Avenue. Photograph shows the University campus, Kinsmen Stadium, Earl Oxford School and residential blocks.

Images





http://archives.brandonu.ca/en/permalink/descriptions8054

Part Of: Aerial views and campus photographs

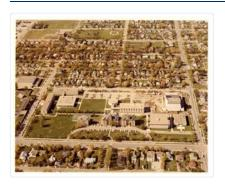
Description Level: Item
Series Number: 2.1
Item Number: 2.1.123
GMD: graphic
Date Range: c. 1967

Physical Description: 10" x 8" (colour)

Scope and Content:

View is west from 17th Street between Louise and Princess Avenues to approximalety 25th Street. Photograph shows the University campus, Fleming School, Coronation Park and residential blocks.

Images





http://archives.brandonu.ca/en/permalink/descriptions8055

Part Of: Aerial views and campus photographs

Description Level: Item

Series Number: 2.1

Item Number: 2.1.124

GMD: graphic

Date Range: c. 1963

Physical Description: 8" x 10" (b/w)

Physical Condition: A problem during development has obscured a portion of Kinsmen

Stadium and the southeast corner of the campus.

Scope and Content:

View is north from Victoria Avenue between 18th and 20th Streets to the railway tracks. Photograph shows Kinsmen Stadium, the College campus and a number of residential blocks.

Images





http://archives.brandonu.ca/en/permalink/descriptions8056

Part Of: Aerial views and campus photographs

Description Level: Item
Series Number: 2.1
Item Number: 2.1.125
GMD: graphic
Date Range: c. 1963

Physical Description: 10" x 8" (b/w)

Scope and Content:

View is northeast from approximately the southwest corner of Victoria Avenue and 22nd Street to the Assiniboine River near 1st Street. Photograph shows the College campus, Kinsmen Stadium, residential blocks, downtown and the railway tracks.

Images

