

S. J. McKee Archives



Snowshoe party

http://archives.brandonu.ca/en/permalink/descriptions9020

Part Of: Maureen Johnson collection

Description Level: Item
Series Number: 10-2009
Item Number: 10-2009.8
Accession Number: 10-2009
GMD: graphic
Date Range: c. 1920

Physical Description: 1200 x 815 (219 KB)

Material Details: JPEG

Custodial History:

See collection level description of the Maureen Johnson collection (10-2009) for custodial history.

Scope and Content:

Candid photograph of various Brandon College students wearing snowshoes standing around a barrel sunk in the snow.

Subject Access: student activities

winter sports

Storage Location: T:\Library\Archives\Shared.02\photos\2009 Accessions

Images





Snowshoe party

http://archives.brandonu.ca/en/permalink/descriptions9021

Part Of: Maureen Johnson collection

Description Level: Item
Series Number: 10-2009
Item Number: 10-2009.9
Accession Number: 10-2009
GMD: graphic

Date Range: c. 1920

Physical Description: 1200 x 804 (367 KB)

Material Details: JPEG

Custodial History:

See collection level description of the Maureen Johnson collection (10-2009) for custodial $\,$

history.

Scope and Content:

Group photograph of various Brandon College students during a snowshoeing party.

Subject Access: student activities

winter sports

Storage Location: T:\Library\Archives\Shared.02\photos\2009 Accessions

Images





Snowshoe party

http://archives.brandonu.ca/en/permalink/descriptions9022

Part Of: Maureen Johnson collection

Description Level: Item
Series Number: 10-2009
Item Number: 10-2009.10
Accession Number: 10-2009
GMD: graphic
Date Range: c. 1920

Physical Description: 1076 x 716 (196 KB)

Material Details: JPEG

Custodial History:

See collection level description of the Maureen Johnson collection (10-2009) for custodial

history.

Scope and Content:

Group photograph of various Brandon College students during a snowshoeing party taken in front of some kind of building in a wooded area.

Subject Access: student activities

winter sports

Storage Location: T:\Library\Archives\Shared.02\photos\2009 Accessions

Images





Dominion Day on Rosser Avenue

http://archives.brandonu.ca/en/permalink/descriptions13697

Part Of: Fred McGuinness collection

Description Level: Item
Series Number: McG 9
Item Number: 20-2009.7
Accession Number: 20-2009
GMD: graphic
Date Range: 1906

Physical Description: 6" x 4" (b/w)
Material Details: on matting

Physical Condition: Photographs have been glued to a backing board that has warped over

time

Scope and Content:

Photograph shows street view of north side of Rosser Avenue, primarily the 700 block. Horse and buggies are travelling on the avenue and pedestrians fill the sidewalks. Union Jacks and English flags are mounted from the windows on the Fleming and Beaubier blocks. Flag banners are drapped across Rosser Avenue. Businesses visible in the Fleming Block include: Lowes Brothers Clothing and Spring Park Nurseries. Businesses visible in the Beaubier Block include the Empire Hotel. Businesses east of the Empire Hotel are grocer A.M. Percival and the Brandon Hardware Company. An advertisement for the Northern Bank is affixed to a telephone pole on the southside of the street.

Notes: Writing on the front of the photograph matting reads: July 1 1906, 314.

One photograph (20-2009.8) is glued below and another, 20-2009.6, is glued on the reverse side. Page appears to be from a photo album.

Name Access: Fleming Block

Lowes Brothers Clothing

Spring Park Nurseries Limited

Empire Hotel

D.W. Beaubier Block

A.M. Percival

Brandon Hardware Company

Rosser Avenue

Subject Access: Street scene

Transportation

downtown

grocers

storefronts

Dominion Day

horses

Storage Location: RG 5 photograph storage drawer 2 (hanging photos)

Images





Dominion Day on Rosser Avenue

http://archives.brandonu.ca/en/permalink/descriptions13698

Part Of: Fred McGuinness collection

Description Level: Item

Series Number: McG 9

Item Number: 20-2009.8

Accession Number: 20-2009

GMD: graphic

Date Range: 1906

Physical Description: 6" x 4" (b/w)

Material Details: on matting

Physical Condition: Photographs have been glued to a backing board that has warped over

time

Scope and Content:

Photograph shows street view of north side of Rosser Avenue, primarily the 700 block. Horse and buggies are travelling on the avenue and pedestrians fill the sidewalks. Union Jacks and English flags are mounted from the windows on the Fleming and Beaubier blocks. Flag banners are drapped across Rosser Avenue. Businesses visible in the Fleming Block include: Lowes Brothers Clothing and Spring Park Nurseries. Businesses visible in the Beaubier Block include the Empire Hotel. Businesses east of the Empire Hotel are grocer A.M. Percival and the Brandon Hardware Company. An advertisement for the Northern Bank is affixed to a telephone pole on the southside of the street. The street is lined with litter and a number of dogs can be seen roaming the area.

Notes: Writing on the front of the photograph matting reads: 313 July 1906. One

photograph (20-2009.8) is glued below and another, 20-2009.6, is glued

on the reverse side. Page appears to be from a photo album.

Name Access: Fleming Block

Lowes Brothers Clothing

Spring Park Nurseries Limited

Empire Hotel

D.W. Beaubier Block

A.M. Percival

Brandon Hardware Company

Rosser Avenue

Subject Access: Street scene

Transportation downtown grocers storefronts

Dominion Day

dogs

horses

Storage Location: RG 5 photograph storage drawer 2 (hanging photos)

Images





Seventh-day Adventist Church

http://archives.brandonu.ca/en/permalink/descriptions9391

Part Of: RG 11 Lawrence Stuckey fonds

Creator: L.A. Stuckey

Description Level: Item
Series Number: 3.1

Item Number: 1-2002.3.1DB8

Accession Number: 1-2002
GMD: graphic

Date Range: November 19, 1976

Physical Description: 2 1/2" x 2 1/2"

Material Details: Negative

Custodial History:

For custodial history see the collection level description of the Lawrence Stuckey collection.

Scope and Content:

Seventh-day Adventist Church

Notes: Located at 34th St. and Park Ave.

Name Access: Seventh-day Adventist Church

Subject Access: Christianity

Church buildings
Brandon Churches

Repro Restriction: The McKee Archives is the copyright holder for the Stuckey materials.

Storage Location: Lawrence Stuckey collection

Images





Brandon College campus

http://archives.brandonu.ca/en/permalink/descriptions8292

Part Of: Brandon University Photograph Collection

Description Level: Item
Series Number: 9

Item Number:BUPC 9.43Accession Number:42-1999GMD:graphicDate Range:c. 1922

Physical Description: 11" x 13.75" (b/w)

Physical Condition: The matting has a large tear and some stains. The photograph itself has

a couple of small stains.

Scope and Content:

Photograph is looking southwest from the north end of the driveway and 18th Street and shows the Brandon College campus, including the front lawn, Clark Hall, the Brandon College Building and the Citizens' Science Building. Caption on the photograph reads: Brandon College: The Baptist College in Western Canada.


Notes: Duplicate is BUPC 9.33.

Name Access: Clark Hall

Brandon College Building Citizens' Science Building

Subject Access: campus buildings
Storage Range: Oversize drawer 5
Related Material: BUPC 9.33

Images





Brandon College Building and Clark Hall

http://archives.brandonu.ca/en/permalink/descriptions2520

Part Of: Brandon University Photograph Collection

Description Level: Item
Series Number: 9

Item Number:BUPC 9.42Accession Number:41-1999GMD:graphicDate Range:c. 1911

Physical Description: 11" x 14" (b/w)

Scope and Content:


Photograph is looking west northwest from 18th Street and shows the Brandon College Building and Clark Hall.

Name Access: Clark Hall

Brandon College Building

Subject Access: campus buildings
Storage Range: Oversize drawer 5

Images





 $http://archives.brandonu.ca/en/permalink/descriptions {\tt 1168}$

Part Of: Brandon University Photograph Collection

Description Level: Item
Series Number: 4
Item Number: 4.148

GMD: graphic Date Range: [197?]

Physical Description: 3.5" x 5" (b/w)

Scope and Content:

Photograph of a student eating outside during an outdoor education class.

Subject Access: recreational activities

winter activities physical education

Images





http://archives.brandonu.ca/en/permalink/descriptions1169

Part Of: Brandon University Photograph Collection

Description Level: Item
Series Number: 4

Item Number:4.149GMD:graphicDate Range:[197?]

Physical Description: 3.5" x 5" (b/w)

Scope and Content:

Photograph of students eating and standing around a campfire during an outdoor education

class

Subject Access: winter activities

recreational activities physical education

Images





http://archives.brandonu.ca/en/permalink/descriptions1171

Part Of: Brandon University Photograph Collection

Description Level: Item
Series Number: 4

Item Number:4.150GMD:graphicDate Range:[197?]

Physical Description: 3.5" x 5" (b/w)

Scope and Content:

Photograph of students eating and standing around a campfire during an outdoor education

class

Subject Access: recreational activities

winter activities physical education

Images





http://archives.brandonu.ca/en/permalink/descriptions1172

Part Of: Brandon University Photograph Collection

Description Level: Item
Series Number: 4
Item Number: 4.151
GMD: graphic
Date Range: [197?]

Physical Description: 3.5" x 5" (b/w)

Scope and Content:

Photograph of outdoor education students around a campfire.

Subject Access: recreational activities

winter activities physical education

Images





http://archives.brandonu.ca/en/permalink/descriptions1176

Brandon University Photograph Collection

Description Level: ltem Series Number: Item Number: 4.152 GMD: graphic

Date Range: [197?] Physical Description:

Scope and Content:

Photograph of an outdoor education student in the doorway of a snow fort or igloo.

Subject Access: recreational activities

> winter activities physical education

3.5" x 5" (b/w)

Images





http://archives.brandonu.ca/en/permalink/descriptions1162

Part Of: Brandon University Photograph Collection

Description Level: Item
Series Number: 4
Item Number: 4.146

GMD: graphic Date Range: [197?]

Physical Description: 3.5" x 5" (b/w)

Scope and Content:

Photograph of two students during an outdoor education class.

Subject Access: recreational activities

winter activities snowshoeing physical education

Images





Medicine Hat Exhibition and Stampede - Parade Day 1

http://archives.brandonu.ca/en/permalink/descriptions14142

Part Of: Fred McGuinness collection

Creator: Photographer: Howard Heid, Medicine Hat News

Description Level: Item
Series Number: McG 9
Item Number: 1-2015.211
Accession Number: 1-2015

GMD: graphic Date Range: 1962

Physical Description: 10" x 8" (b/w)

History / Biographical:

The Medicine Hat Exhibition and Stampede Parade Day was held on Thursday, July 19, 1962, at 9:30 a.m. The local newspaper reported that approximately 24,000 people were in attendance to see parade marshall Rod Ashburner leading 175 entries consisting of 90 floats, 75 horses, and 10 bands. There were 19 parade categories eligible for \$12,000 in prize money and included: junior and senior cowboys and cowgirls; fancy and Shetland ponies; sulky class open; comic, commercial, industrial and organizational floats; decorated cars; special ranch class; 4-H Clubs; and a non-competitive class.

The parade route started at Second St. and Allowance Ave., from Second St. to Ash Ave., north on Ash to First St. S.E., from First St. S.E. to Fourth Ave., south to Second St. to South Railway St., south on South Railway St. to Third St., with a finish at McLeod Trail. A route map was published in the Medicine Hat News the day before the parade.

Aerial photographs of the parade were taken by Medicine Hat News photographer Howard Heid (1930-2005) from the private helicopter of John Bourn. Bourn was a pilot from Woodville, Wisconsin, who chartered his four-seater helicopter for sight-seers at exhibitions and stampedes across the county.

(Sources: Pat Currie, "Let 'Er Go!," Medicine Hat News, 19 July 1962,1; Harald Gunderson, "Eye in the Sky' Best Parade View," Medicine Hat News, 19 July 1962,1; "Parade Starts at 9:30 Sharp," 18 July 1962)

Scope and Content:

Photograph shows an aerial view of the Medicine Hat Exhibition and Stampede Parade route, with a focus on Second Street SE. A residential area showing homes with extensive backyard gardens can be seen. The South Saskatchewan River can be see on the right of the photograph.

Notes: This photograph shows the neighbourhood before rezoning and

commercial development.

Name Access: Medicine Hat

South Saskatchewan River

Subject Access: parades

floats

aerial photography

aerial views street scenes

gardens

Repro Restriction: Subject to Canadian Copyright Law

Storage Location: RG 5 photograph storage drawer 2 (hanging photos)

Arrangement:

BR #3 Family photos

Images





Medicine Hat Exhibition and Stampede - Parade Day 2

http://archives.brandonu.ca/en/permalink/descriptions14143

Part Of: Fred McGuinness collection

Creator: Photographer: Howard Heid, Medicine Hat News

Description Level: Item

Series Number: McG 9

Item Number: 1-2015.212

Accession Number: 1-2015
GMD: graphic

Date Range: 1962

Physical Description: 10" x 8" (b/w)

History / Biographical:

The Medicine Hat Exhibition and Stampede Parade Day was held on Thursday, July 19, 1962, at 9:30 a.m. The local newspaper reported that approximately 24,000 people were in attendance to see parade marshall Rod Ashburner leading 175 entries consisting of 90 floats, 75 horses, and 10 bands. There were 19 parade categories eligible for \$12,000 in prize money and included: junior and senior cowboys and cowgirls; fancy and Shetland ponies; sulky class open; comic, commercial, industrial and organizational floats; decorated cars; special ranch class; 4-H Clubs; and a non-competitive class.

The parade route started at Second St. and Allowance Ave., from Second St. to Ash Ave., north on Ash to First St. S.E., from First St. S.E. to Fourth Ave., south to Second St. to South Railway St., south on South Railway St. to Third St., with a finish at McLeod Trail. A route map was published in the Medicine Hat News the day before the parade.

Aerial photographs of the parade were taken by Medicine Hat News photographer Howard Heid (1930-2005) from the private helicopter of John Bourn. Bourn was a pilot from Woodville, Wisconsin, who chartered his four-seater helicopter for sight-seers at exhibitions and stampedes across the county.

(Sources: Pat Currie, "Let 'Er Go!," Medicine Hat News, 19 July 1962,1; Harald Gunderson, "Eye in the Sky' Best Parade View," Medicine Hat News, 19 July 1962,1; "Parade Starts at 9:30 Sharp," 18 July 1962)

Scope and Content:

Photograph shows an aerial view of the Medicine Hat Exhibition and Stampede Parade route, with a focus on Second Street SE. Visible store signs include: China Wonderland, Grey Cup Cafe, Lane Bros. & Gibson Ltd., Joy's, Marshall's, Monarch, Gardener's Used Cars, Provincial Treasury Branch, Furvey's Furniture and Appliances, J.J. Moore & Son, Club Cafe, Black Hardware Ltd., Regency Billards, and Sair's Shoe Hospital.

Name Access: Medicine Hat

South Saskatchewan River

Subject Access: parades

floats

aerial photography

aerial views street scenes

Repro Restriction: Subject to Canadian Copyright Law

Storage Location: RG 5 photograph storage drawer 2 (hanging photos)

Arrangement:

BR #3 Family photos

Images





Medicine Hat Exhibition and Stampede - Parade Day 3

http://archives.brandonu.ca/en/permalink/descriptions14144

Part Of: Fred McGuinness collection

Creator: Photographer: Howard Heid, Medicine Hat News

Description Level: Item
Series Number: McG 9
Item Number: 1-2015.213
Accession Number: 1-2015
GMD: graphic
Date Range: 1962

Physical Description: 10" x 8" (b/w)

History / Biographical:

The Medicine Hat Exhibition and Stampede Parade Day was held on Thursday, July 19, 1962, at 9:30 a.m. The local newspaper reported that approximately 24,000 people were in attendance to see parade marshall Rod Ashburner leading 175 entries consisting of 90 floats, 75 horses, and 10 bands. There were 19 parade categories eligible for \$12,000 in prize money and included: junior and senior cowboys and cowgirls; fancy and Shetland ponies; sulky class open; comic, commercial, industrial and organizational floats; decorated cars; special ranch class; 4-H Clubs; and a non-competitive class.

The parade route started at Second St. and Allowance Ave., from Second St. to Ash Ave., north on Ash to First St. S.E., from First St. S.E. to Fourth Ave., south to Second St. to South Railway St., south on South Railway St. to Third St., with a finish at McLeod Trail. A route map was published in the Medicine Hat News the day before the parade.

Aerial photographs of the parade were taken by Medicine Hat News photographer Howard Heid (1930-2005) from the private helicopter of John Bourn. Bourn was a pilot from Woodville, Wisconsin, who chartered his four-seater helicopter for sight-seers at exhibitions and stampedes across the county.

(Sources: Pat Currie, "Let 'Er Go!," Medicine Hat News, 19 July 1962,1; Harald Gunderson, "Eye in the Sky' Best Parade View," Medicine Hat News, 19 July 1962,1; "Parade Starts at 9:30 Sharp," 18 July 1962)

Scope and Content:

Photograph shows an aerial view of the Medicine Hat Exhibition and Stampede Parade route, with a focus on the First Street SE and North Railway Street merge.

Notes: This photograph appeared on the front page of The Medicine Hat News

(19 July 1962).

Name Access: Medicine Hat

South Saskatchewan River

Subject Access: parades

floats

aerial photography

aerial views street scenes

Repro Restriction: Subject to Canadian Copyright Law

Storage Location: RG 5 photograph storage drawer 2 (hanging photos)

Arrangement:

BR #3 Family photos

Images





Medicine Hat Exhibition and Stampede - Parade Day 4

http://archives.brandonu.ca/en/permalink/descriptions14145

Part Of: Fred McGuinness collection

Creator: Photographer: Howard Heid, Medicine Hat News

Description Level: Item
Series Number: McG 9

Item Number: 1-2015.214

Accession Number: 1-2015
GMD: graphic
Date Range: 1962

Physical Description: 10" x 8" (b/w)

History / Biographical:

The Medicine Hat Exhibition and Stampede Parade Day was held on Thursday, July 19, 1962, at 9:30 a.m. The local newspaper reported that approximately 24,000 people were in attendance to see parade marshall Rod Ashburner leading 175 entries consisting of 90 floats, 75 horses, and 10 bands. There were 19 parade categories eligible for \$12,000 in prize money and included: junior and senior cowboys and cowgirls; fancy and Shetland ponies; sulky class open; comic, commercial, industrial and organizational floats; decorated cars; special ranch class; 4-H Clubs; and a non-competitive class.

The parade route started at Second St. and Allowance Ave., from Second St. to Ash Ave., north on Ash to First St. S.E., from First St. S.E. to Fourth Ave., south to Second St. to South Railway St., south on South Railway St. to Third St., with a finish at McLeod Trail. A route map was published in the Medicine Hat News the day before the parade.

Aerial photographs of the parade were taken by Medicine Hat News photographer Howard Heid (1930-2005) from the private helicopter of John Bourn. Bourn was a pilot from Woodville, Wisconsin, who chartered his four-seater helicopter for sight-seers at exhibitions and stampedes across the county.

(Sources: Pat Currie, "Let 'Er Go!," Medicine Hat News, 19 July 1962,1; Harald Gunderson, "Eye in the Sky' Best Parade View," Medicine Hat News, 19 July 1962,1; "Parade Starts at 9:30 Sharp," 18 July 1962)

Scope and Content:

Photograph shows an aerial view of the Medicine Hat Exhibition and Stampede Parade route with a focus on the First Street SE. A number of gas stations and garages are visible along this route and include Texaco, Shell, Ford, and B/A. The Fraternal Order of Eagles lodge is also visible.

Notes: This photograph appeared on the front page of The Medicine Hat News

(19 July 1962).

Name Access: Medicine Hat

South Saskatchewan River

Subject Access: parades

floats

aerial photography

aerial views street scenes

fraternal organizations

garages


Repro Restriction: Subject to Canadian Copyright Law

Storage Location: RG 5 photograph storage drawer 2 (hanging photos)

Arrangement:

BR #3 Family photos

Images





Medicine Hat Exhibition and Stampede - Parade Day 5

http://archives.brandonu.ca/en/permalink/descriptions14146

Part Of: Fred McGuinness collection

Creator: Photographer: Howard Heid, Medicine Hat News

Description Level: Item

Series Number: McG 9

Item Number: 1-2015.215

Accession Number: 1-2015
GMD: graphic
Date Range: 1962

Physical Description: 10" x 8" (b/w)

History / Biographical:

The Medicine Hat Exhibition and Stampede Parade Day was held on Thursday, July 19, 1962, at 9:30 a.m. The local newspaper reported that approximately 24,000 people were in attendance to see parade marshall Rod Ashburner leading 175 entries consisting of 90 floats, 75 horses, and 10 bands. There were 19 parade categories eligible for \$12,000 in prize money and included: junior and senior cowboys and cowgirls; fancy and Shetland ponies; sulky class open; comic, commercial, industrial and organizational floats; decorated cars; special ranch class; 4-H Clubs; and a non-competitive class.

The parade route started at Second St. and Allowance Ave., from Second St. to Ash Ave., north on Ash to First St. S.E., from First St. S.E. to Fourth Ave., south to Second St. to South Railway St., south on South Railway St. to Third St., with a finish at McLeod Trail. A route map was published in the Medicine Hat News the day before the parade.

Aerial photographs of the parade were taken by Medicine Hat News photographer Howard Heid (1930-2005) from the private helicopter of John Bourn. Bourn was a pilot from Woodville, Wisconsin, who chartered his four-seater helicopter for sight-seers at exhibitions and stampedes across the county.

(Sources: Pat Currie, "Let 'Er Go!," Medicine Hat News, 19 July 1962,1; Harald Gunderson, "'Eye in the Sky' Best Parade View," Medicine Hat News, 19 July 1962,1; "Parade Starts at 9:30 Sharp," 18 July 1962)

Scope and Content:

Photograph shows an aerial view of the Medicine Hat Exhibition and Stampede Parade route with a focus on the First Street SE and Ash Street. A residential area showing homes with extensive backyard gardens can be seen.

Notes: This photograph shows the neighbourhood before rezoning and

commercial development.

Name Access: Medicine Hat

South Saskatchewan River

Subject Access: parades

floats

aerial photography

aerial views street scenes gardens


Repro Restriction: Subject to Canadian Copyright Law

Storage Location: RG 5 photograph storage drawer 2 (hanging photos)

Arrangement:

BR #3 Family photos

Images





Medicine Hat Exhibition and Stampede - Parade Day 6

http://archives.brandonu.ca/en/permalink/descriptions14147

Part Of: Fred McGuinness collection

1-2015

Creator: Photographer: Howard Heid, Medicine Hat News

Description Level: Item
Series Number: McG 9

Item Number: 1-2015.216

GMD: graphic
Date Range: 1962

Accession Number:

Physical Description: 10" x 8" (b/w)

History /
Biographical:

The Medicine Hat Exhibition and Stampede Parade Day was held on Thursday, July 19, 1962, at 9:30 a.m. The local newspaper reported that approximately 24,000 people were in attendance to see parade marshall Rod Ashburner leading 175 entries consisting of 90 floats, 75 horses, and 10 bands. There were 19 parade categories eligible for \$12,000 in prize money and included: junior and senior cowboys and cowgirls; fancy and Shetland ponies; sulky class open; comic, commercial, industrial and organizational floats; decorated cars; special ranch class; 4-H Clubs; and a non-competitive class.

The parade route started at Second St. and Allowance Ave., from Second St. to Ash Ave., north on Ash to First St. S.E., from First St. S.E. to Fourth Ave., south to Second St. to South Railway St., south on South Railway St. to Third St., with a finish at McLeod Trail. A route map was published in the Medicine Hat News the day before the parade.

Aerial photographs of the parade were taken by Medicine Hat News photographer Howard Heid (1930-2005) from the private helicopter of John Bourn. Bourn was a pilot from Woodville, Wisconsin, who chartered his four-seater helicopter for sight-seers at exhibitions and stampedes across the county.

(Sources: Pat Currie, "Let 'Er Go!," Medicine Hat News, 19 July 1962,1; Harald Gunderson, "Eye in the Sky' Best Parade View," Medicine Hat News, 19 July 1962,1; "Parade Starts at 9:30 Sharp," 18 July 1962)

Scope and Content:

Photograph shows an aerial view of the Medicine Hat Exhibition and Stampede Parade route with a focus on the First Street SE and and the South Railway Street merge. A number of gas stations and garages are visible along this route and include Texaco, Shell, Ford, and B/A. The Fraternal Order of Eagles lodge is also visible.

Notes: This photograph shows the neighbourhood before rezoning and

commercial development.

Name Access: Medicine Hat

South Saskatchewan River

Subject Access: parades

floats

aerial photography

aerial views street scenes gardens

fraternal organizations

garages

Repro Restriction: Subject to Canadian Copyright Law

Storage Location: RG 5 photograph storage drawer 2 (hanging photos)

Arrangement:

BR #3 Family photos

Images

