BRANDON UNIVERSITY S. J. McKee Archives



Spring Park Brick Pile

http://archives.brandonu.ca/en/permalink/descriptions9673

Part Of:	RG 11 Lawrence Stuckey fonds
Creator:	L.A. Stuckey
Description Level:	ltem
Series Number:	3.1
Item Number:	1-2002.3.1H13(1)
Accession Number:	1-2002
GMD:	graphic
Date Range:	September 22, 1974
Physical Description:	2 1/2" x 2 1/2"
Material Details:	Negative
History /	
Biographical:	

As a boy my father pointed out this pile of bricks, and pit beside it, and told me a small brick plant had been established here in the early days. The product was of poor quality and the business never became established. LAS.

Custodial History:

For custodial history see the collection level description of the Lawrence Stuckey collection.

Scope and Content:

Spring Park brick pile near the CPR grade

- 1 J - 1	
Notes:	Located just south of the CPR mainline at Mile 3 [three miles west of Brandon. P.E.]
	[Mr. Stuckey put three negatives in same envelope. We have separated them and numbered them H13(1), H13(2) and H13(3).]
Name Access:	Spring Park Brick Pile
Subject Access:	sand
	bricks
	Brandon Industries
Repro Restriction:	The McKee Archives is the copyright holder for the Stuckey materials.
Storage Location:	Lawrence Stuckey collection
Imagina	





Spring Park Brick Pile

http://archives.brandonu.ca/en/permalink/descriptions9674

Part Of:	RG 11 Lawrence Stuckey fonds
Creator:	L.A. Stuckey
Description Level:	ltem
Series Number:	3.1
Item Number:	1-2002.3.1H13(2)
Accession Number:	1-2002
GMD:	graphic
Date Range:	September 22, 1974
Physical Description:	2 1/2" x 2 1/2"
Material Details:	Negative
History /	

Biographical:

As a boy my father pointed out an old pile of bricks, and pit beside it, and told me a small brick plant had been established here in the early days. The product was of poor quality and the business never became established. LAS.

Custodial History:

For custodial history see the collection level description of the Lawrence Stuckey collection.

Scope and Content:

Area nearby the Spring Park brick pile

Notes:	Located just south of the CPR mainline at Mile 3 [three miles west of Brandon. P.E.]
	[Mr. Stuckey put three negatives in same envelope. We have separated them and numbered them H13(1), H13(2) and H13(3).]
Name Access:	Spring Park Brick Pile
Subject Access:	sand
	bricks
	Brandon Industries
Repro Restriction:	The McKee Archives is the copyright holder for the Stuckey materials.
Storage Location:	Lawrence Stuckey collection





Spring Park Brick Pile

http://archives.brandonu.ca/en/permalink/descriptions9675

Part Of:	RG 11 Lawrence Stuckey fonds
Creator:	L.A. Stuckey
Description Level:	ltem
Series Number:	3.1
Item Number:	1-2002.3.1H13(3)
Accession Number:	1-2002
GMD:	graphic
Date Range:	September 22, 1974
Physical Description:	2 1/2" x 2 1/2"
Material Details:	Negative
History /	

Biographical:

As a boy my father pointed out an old pile of bricks, and pit beside it, and told me a small brick plant had been established here in the early days. The product was of poor quality and the business never became established. LAS.

Custodial History:

For custodial history see the collection level description of the Lawrence Stuckey collection.

Scope and Content:

Area nearby the Spring Park brick pile

Notes:	Located just south of the CPR mainline at Mile 3 [three miles west of Brandon. P.E.]
	[Mr. Stuckey put three negatives in same envelope. We have separated them and numbered them H13(1), H13(2) and H13(3).]
Name Access:	Spring Park Brick Pile
Subject Access:	sand
	bricks
	Brandon Industries
Repro Restriction:	The McKee Archives is the copyright holder for the Stuckey materials.
Storage Location:	Lawrence Stuckey collection





Brandon Sand & Brick Co.

http://archives.brandonu.ca/en/permalink/descriptions9656

Part Of:	RG 11 Lawrence Stuckey fonds
Description Level:	ltem
Series Number:	3.1
Item Number:	1-2002.3.1H3
Accession Number:	1-2002
GMD:	graphic
Date Range:	[between 1904 and 1920]
Physical Description:	3 1/2" x 5"
Material Details:	Negative

History /

Biographical:

Brandon Sand & Brick Co. was better known as "Samson's Brick" for owner-proprietor Samson.

Plant located at 29th Street & Princess Avenue; Offices located in Smith Block.

Used Huennekes (German) system, whereby dried sand was mixed and ground with lime in a tube mill as water was added to slake the lime. The mixture was formed into bricks in a press, then steamed in a cylinder 6 ft. in diameter and 62 ft. long for 10 hours, under pressure of 120 psi, to form a compound like cement. Bricks were ready for use when taken from cylinder. (Ritchie, T. Canada Builds. pp. 219)

In addition to the Belvedere Apartments, many houses are faced with this brick. The rear of the 9th St. MTS building and others downtown buildings were also formed of it. Also used in interior walls of Prince Edward Hotel, Alexander School and many other buildings that were faced with more expensive brick. The product was so good, the plant's demise was likely caused by the post-WWI depression.(LAS)

Custodial History:

For custodial history see the collection level description of the Lawrence Stuckey collection.

Scope and Content:

Brandon Sand & Brick Co. (Samson's Brick)

Notes:	Great Northern Railway enginehouse visible in background [Fred McGuinness collection (20-2009)].
Name Access:	Brandon Sand & Brick Co.
	Samson's Brick
Subject Access:	industrial minerals
	lime
	sand
	bricks
	Brandon Industries
Repro Restriction:	The McKee Archives is the copyright holder for the Stuckey materials.
Storage Location:	Lawrence Stuckey collection





Manco Dairy Plant

http://archives.brandonu.ca/en/permalink/descriptions9702

Part Of:	RG 11 Lawrence Stuckey fonds
Creator:	L.A. Stuckey
Description Level:	ltem
Series Number:	3.1
Item Number:	1-2002.3.1HA11
Accession Number:	1-2002
GMD:	graphic
Date Range:	January 15, 1989
Physical Description:	2 1/2" x 2 1/2"
Material Details:	Negative
History /	
Biographical:	
Opened in 1988	

Custodial History:

For custodial history see the collection level description of the Lawrence Stuckey collection.

Scope and Content:

New Manco dairy plant

Name Access:	Manco Dairy Plant
Subject Access:	industrial buildings
	dairies
	dairy products
	milk
	Brandon Industries
Repro Restriction:	The McKee Archives is the copyright holder for the Stuckey materials.
Storage Location:	Lawrence Stuckey collection





Empire Brewing Co. (First Plant)


http://archives.brandonu.ca/en/permalink/descriptions9688

Part Of:	RG 11 Lawrence Stuckey fonds
Description Level:	ltem
Series Number:	3.1
Item Number:	1-2002.3.1H22a
Accession Number:	1-2002
GMD:	graphic
Date Range:	[before 1900]
Physical Description:	3 1/2" x 5"
Material Details:	Negative
Custodial History:	

For custodial history see the collection level description of the Lawrence Stuckey collection. Scope and Content:

Empire Brewing Company Ltd. (first plant)

Notes:	[This negative was produced using a previously published image. P.E. 02/07/09]
Name Access:	Empire Brewing Co.
	Empire Brewery
Subject Access:	businesses
	breweries
	brewing
	alcoholic beverages
	beer
	Brandon Industries
Repro Restriction:	The McKee Archives is the copyright holder for the Stuckey materials.
Storage Location:	Lawrence Stuckey collection





Potash plant (Esterhazy, SK)

http://archives.brandonu.ca/en/permalink/descriptions13638

Part Of:	CKX fonds
Creator:	СКХ
Description Level:	ltem
Series Number:	Р
Item Number:	11-2010.P16c
Accession Number:	11-2010
GMD:	graphic
Date Range:	after 1954
Physical Description:	2.5" x 2.5" (b/w)
Material Details:	Negative
Custodial History:	
See fonds level of th	e CKX records for custodial history.
Scope and Content:	

Image of a potash plant.

Name Access:	СКХ
Subject Access:	cars
	employees
	industries
	commercial buildings
Storage Location:	CKX fonds - 2010 accessions





Potash plant (Esterhazy, SK)

http://archives.brandonu.ca/en/permalink/descriptions13639


Part Of:	CKX fonds
Creator:	СКХ
Description Level:	ltem
Series Number:	Р
Item Number:	11-2010.P16b
Accession Number:	11-2010
GMD:	graphic
Date Range:	after 1954
Physical Description:	2.5" x 2.5" (b/w)
Material Details:	Negative
Custodial History:	

See fonds level of the CKX records for custodial history.

Scope and Content:

Image of a potash plant.

Name Access:	СКХ
Subject Access:	cars
	employees
	industries
	commercial buildings
	water towers
Storage Location:	CKX fonds - 2010 accessions





Potash plant (Esterhazy, SK)

http://archives.brandonu.ca/en/permalink/descriptions13640

Part Of:	CKX fonds
Creator:	СКХ
Description Level:	ltem
Series Number:	Р
Item Number:	11-2010.P16a
Accession Number:	11-2010
GMD:	graphic
Date Range:	after 1954
Physical Description:	2.5" x 2.5" (b/w)
Material Details:	Negative
Custodial History:	
See fonds level of th	e CKX records for custodial history.
Scope and Content:	
Image of a CKX veh	icle by a potash plant.
Name Access:	СКХ
Subject Access:	cars
	industries
	commercial buildings
	on location
	broadcasting equipment
Storage Location:	CKX fonds - 2010 accessions

Images



Canadian Occidental Chemicals

http://archives.brandonu.ca/en/permalink/descriptions9705

 Part Of:
 RG 11 Lawrence Stuckey fonds

 Creator:
 L.A. Stuckey



Description Level:	ltem
Series Number:	3.1
Item Number:	1-2002.3.1HA15(1)
Accession Number:	1-2002
GMD:	graphic
Date Range:	August 26, 1992
Physical Description:	2 1/2" x 2 1/2"
Material Details:	Negative
History /	

Biographical:

[Since its construction, this industrial chemical plant has been known as Hooker Chemicals, Canadian Occidental Chemicals, and Nexen Chemicals Canada. It is currently operated by Canexus Chemicals Canada. P.E. 03/07/09]

Custodial History:

For custodial history see the collection level description of the Lawrence Stuckey collection.

Scope and Content:

Canadian Occidental Chemicals

Notes:	[Mr. Stuckey put two negatives in the same envelope. We have separated them and numbered them HA15(1) and HA15(2).]
Name Access:	Hooker Chemicals
	Canadian Occidental Chemicals
Subject Access:	chemicals
	industrial chemicals
	Brandon Industries
Repro Restriction:	The McKee Archives is the copyright holder for the Stuckey materials.
Storage Location:	Lawrence Stuckey collection

Images



Canadian Occidental Chemicals

http://archives.brandonu.ca/en/permalink/descriptions9706

Part Of: RG 11 Lawrence Stuckey fonds



Creator:	L.A. Stuckey
Description Level:	ltem
Series Number:	3.1
Item Number:	1-2002.3.1HA15(2)
Accession Number:	1-2002
GMD:	graphic
Date Range:	August 26, 1992
Physical Description:	2 1/2" x 2 1/2"
Material Details:	Negative
History /	

Biographical:

[Since its construction, this industrial chemical plant has been known as Hooker Chemicals, Canadian Occidental Chemicals, and Nexen Chemicals Canada. It is currently operated by Canexus Chemicals Canada. P.E. 03/07/09]

Custodial History:

For custodial history see the collection level description of the Lawrence Stuckey collection.

Scope and Content:

Canadian Occidental Chemicals

Notes:	[Mr. Stuckey put two negatives in the same envelope. We have separated them and numbered them HA15(1) and HA15(2).]
Name Access:	Hooker Chemicals
	Canadian Occidental Chemicals
Subject Access:	chemicals
	industrial chemicals
	Brandon Industries
Repro Restriction:	The McKee Archives is the copyright holder for the Stuckey materials.
Storage Location:	Lawrence Stuckey collection





Hooker Chemicals

http://archives.brandonu.ca/en/permalink/descriptions9707

Part Of:	RG 11 Lawrence Stuckey fonds
Creator:	D.L. Bottley
Description Level:	ltem
Series Number:	3.1
Item Number:	1-2002.3.1HA16
Accession Number:	1-2002
GMD:	graphic
Date Range:	[19-]
Physical Description:	2 1/2" x 2 1/2"
Material Details:	Negative
History /	

Biographical:

[Since its construction, this industrial chemical plant has been known as Hooker Chemicals, Canadian Occidental Chemicals, and Nexen Chemicals Canada. It is currently operated by Canexus Chemicals Canada. P.E. 03/07/09]

Custodial History:

For custodial history see the collection level description of the Lawrence Stuckey collection.

Scope and Content:

Hooker Chemicals	
Name Access:	Hooker Chemicals
	Canadian Occidental Chemicals
Subject Access:	chemicals
	industrial chemicals
	Brandon Industries
Repro Restriction:	The McKee Archives is the copyright holder for the Stuckey materials.
Storage Location:	Lawrence Stuckey collection

Images



Cutting Ice from the Assiniboine River

http://archives.brandonu.ca/en/permalink/descriptions9668



Part Of:	RG 11 Lawrence Stuckey fonds
Creator:	L.A. Stuckey
Description Level:	ltem
Series Number:	3.1
Item Number:	1-2002.3.1H12(1)
Accession Number:	1-2002
GMD:	graphic
Date Range:	January 21, 1942
Physical Description:	2 1/2" x 2 1/2"
Material Details:	Negative
History /	

Biographical:

These blocks of ice were used to fill the ice houses of the Wheat City lce Co. (located north of Rosser Avenue on the west side of 15th Street, and south of Princess Avenue on the east side of 17th Street), the CPR icehouses (at the station and 3rd St. & Assiniboine Ave), and the CNR icehouse (at Forth Street and McTavish Avenue). In addition, large quantities of ice were shipped to smaller towns in railcars (usually old refrigerator cars).


Custodial History:

For custodial history see the collection level description of the Lawrence Stuckey collection.

Scope and Content:

Cutting ice from the Assiniboine River

Notes:	This is one of five images that show the method in which ice is cut into blocks and loaded onto sleighs or trucks. Note the large draft horses still in use at this date.
	[Mr. Stuckey put five negatives into the same envelope. We have separated them and numbered them H12(1) to H12(5).]
	Additional information provided by the Fred McGuinness collection (20-2009).
Name Access:	Cutting Ice from the Assiniboine River
Subject Access:	ice
	icehouses
	Brandon Industries
Repro Restriction:	The McKee Archives is the copyright holder for the Stuckey materials.
Storage Location:	Lawrence Stuckey collection





Cutting Ice from the Assiniboine River

http://archives.brandonu.ca/en/permalink/descriptions9669

Part Of:	RG 11 Lawrence Stuckey fonds
Creator:	L.A. Stuckey
Description Level:	ltem
Series Number:	3.1
Item Number:	1-2002.3.1H12(2)
Accession Number:	1-2002
GMD:	graphic
Date Range:	January 21, 1942
Physical Description:	2 1/2" x 2 1/2"
Material Details:	Negative
History /	

Biographical:

These blocks of ice were used to fill the ice houses of the Wheat City Ice Co. (located north of Rosser Avenue on the west side of 15th Street, and south of Princess Avenue on the east side of 17th Street), the CPR icehouses (at the station and 3rd St. & Assiniboine Ave), and the CNR icehouse (at Forth Street and McTavish Avenue). In addition, large quantities of ice were shipped to smaller towns in railcars (usually old refrigerator cars).

Custodial History:

For custodial history see the collection level description of the Lawrence Stuckey collection.

Scope and Content:

Cutting ice from the Assiniboine River

outang loo nom alo	
Notes:	This is one of five images that show the method in which ice is cut into blocks and loaded onto sleighs or trucks. Note the large draft horses still in use at this date.
	[Mr. Stuckey put five negatives into the same envelope. We have separated them and numbered them H12(1) to H12(5).]
	Additional information provided by the Fred McGuinness collection (20-2009).
Name Access:	Cutting Ice from the Assiniboine River
Subject Access:	ice
	icehouses
	Brandon Industries
Repro Restriction:	The McKee Archives is the copyright holder for the Stuckey materials.
Storage Location:	Lawrence Stuckey collection





Cutting Ice from the Assiniboine River http://archives.brandonu.ca/en/permalink/descriptions9670

Part Of:	RG 11 Lawrence Stuckey fonds
Creator:	L.A. Stuckey
Description Level:	ltem
Series Number:	3.1
Item Number:	1-2002.3.1H12(3)
Accession Number:	1-2002
GMD:	graphic
Date Range:	January 21, 1942
Physical Description:	2 1/2" x 2 1/2"
Material Details:	Negative
History /	
Biographical:	

These blocks of ice were used to fill the ice houses of the Wheat City Ice Co. (located north of Rosser Avenue on the west side of 15th Street, and south of Princess Avenue on the east side of 17th Street), the CPR icehouses (at the station and 3rd St. & Assiniboine Ave), and the CNR icehouse (at Forth Street and McTavish Avenue). In addition, large quantities of ice were shipped to smaller towns in railcars (usually old refrigerator cars).

Custodial History:

For custodial history see the collection level description of the Lawrence Stuckey collection.

Scope and Content:


Cutting ice from the Assiniboine River

Notes:	This is one of five images that show the method in which ice is cut into blocks and loaded onto sleighs or trucks. Note the large draft horses still in use at this date.
	[Mr. Stuckey put five negatives into the same envelope. We have separated them and numbered them H12(1) to H12(5).]
	Additional information provided by the Fred McGuinness collection (20-2009).
Name Access:	Cutting Ice from the Assiniboine River

Subject Access:

Subject Access:	ice
	icehouses
	Brandon Industries
Repro Restriction:	The McKee Archives is the copyright holder for the Stuckey materials.
Storage Location:	Lawrence Stuckey collection

Images





Cutting Ice from the Assiniboine River

http://archives.brandonu.ca/en/permalink/descriptions9671

Part Of:	RG 11 Lawrence Stuckey fonds
Creator:	L.A. Stuckey
Description Level:	ltem
Series Number:	3.1
Item Number:	1-2002.3.1H12(4)
Accession Number:	1-2002
GMD:	graphic
Date Range:	January 21, 1942
Physical Description:	2 1/2" x 2 1/2"
Material Details:	Negative
History /	

Biographical:

These blocks of ice were used to fill the ice houses of the Wheat City Ice Co. (located north of Rosser Avenue on the west side of 15th Street, and south of Princess Avenue on the east side of 17th Street), the CPR icehouses (at the station and 3rd St. & Assiniboine Ave), and the CNR icehouse (at Forth Street and McTavish Avenue). In addition, large quantities of ice were shipped to smaller towns in railcars (usually old refrigerator cars).

Custodial History:

For custodial history see the collection level description of the Lawrence Stuckey collection.

Scope and Content:

Cutting ice from the Assiniboine River

Notes:	This is one of five images that show the method in which ice is cut into blocks and loaded onto sleighs or trucks. Note the large draft horses still in use at this date.
	[Mr. Stuckey put five negatives into the same envelope. We have separated them and numbered them H12(1) to H12(5).]
	Additional information provided by the Fred McGuinness collection (20-2009).
Name Access:	Cutting Ice from the Assiniboine River
Subject Access:	ice
	icehouses
	Brandon Industries
Repro Restriction:	The McKee Archives is the copyright holder for the Stuckey materials.
Storage Location:	Lawrence Stuckey collection

Images





Cutting Ice from the Assiniboine River

http://archives.brandonu.ca/en/permalink/descriptions9672

Part Of:	RG 11 Lawrence Stuckey fonds
Creator:	L.A. Stuckey
Description Level:	ltem
Series Number:	3.1
Item Number:	1-2002.3.1H12(5)
Accession Number:	1-2002
GMD:	graphic
Date Range:	January 21, 1942
Physical Description:	2 1/2" x 2 1/2"
Material Details:	Negative

History /

Biographical:

These blocks of ice were used to fill the ice houses of the Wheat City lce Co. (located north of Rosser Avenue on the west side of 15th Street, and south of Princess Avenue on the east side of 17th Street), the CPR icehouses (at the station and 3rd St. & Assiniboine Ave), and the CNR icehouse (at Forth Street and McTavish Avenue). In addition, large quantities of ice were shipped to smaller towns in railcars (usually old refrigerator cars).

Custodial History:

For custodial history see the collection level description of the Lawrence Stuckey collection.

Scope and Content:

Cutting ice from the Assiniboine River

Notes:	This is one of five images that show the method in which ice is cut into blocks and loaded onto sleighs or trucks. Note the large draft horses still in use at this date.
	[Mr. Stuckey put five negatives into the same envelope. We have separated them and numbered them H12(1) to H12(5).]
	Additional information provided by the Fred McGuinness collection (20-2009).
Name Access:	Cutting Ice from the Assiniboine River
Subject Access:	ice
	icehouses
	Brandon Industries
Repro Restriction:	The McKee Archives is the copyright holder for the Stuckey materials.
Storage Location:	Lawrence Stuckey collection





Imperial Oil Warehouse

http://archives.brandonu.ca/en/permalink/descriptions9695

Part Of:	RG 11 Lawrence Stuckey fonds
Creator:	L.A. Stuckey
Description Level:	ltem
Series Number:	3.1
Item Number:	1-2002.3.1HA5
Accession Number:	1-2002
GMD:	graphic
GMD: Date Range:	graphic April 11, 1981
	April 11, 1981
Date Range:	April 11, 1981
Date Range: Physical Description:	April 11, 1981 2 1/2" x 2 1/2"
Date Range: Physical Description: Material Details:	April 11, 1981 2 1/2" x 2 1/2"

Built 1921

Custodial History:

For custodial history see the collection level description of the Lawrence Stuckey collection.

Scope and Content:

Imperial Oil Warehouse

Notes:	Located on the east side of First Street, between Rosser and Pacific Avenues.
Name Access:	Imperial Oil
Subject Access:	businesses
	warehouses
	Brandon Industries
Repro Restriction:	The McKee Archives is the copyright holder for the Stuckey materials.
Storage Location:	Lawrence Stuckey collection





Private House - Samson's Brick

http://archives.brandonu.ca/en/permalink/descriptions9452

Part Of:	RG 11 Lawrence Stuckey fonds
Creator:	L.A. Stuckey
Description Level:	ltem
Series Number:	3.1
Item Number:	1-2002.3.1DE5
Accession Number:	1-2002
GMD:	graphic
Date Range:	March 29, 1980
Physical Description:	2 1/2" x 2 1/2"
Material Details:	Negative

Custodial History:

For custodial history see the collection level description of the Lawrence Stuckey collection.

Scope and Content:

A private house faced with locally produced Samson's brick

Notes:	Located at 1637 McTavish Ave.
Name Access:	Private House - Samson's Brick
Subject Access:	houses
	Brandon private homes
Repro Restriction:	The McKee Archives is the copyright holder for the Stuckey materials.
Storage Location:	Lawrence Stuckey collection





Private House - Samson's Brick

http://archives.brandonu.ca/en/permalink/descriptions9458

Part Of:	RG 11 Lawrence Stuckey fonds
Creator:	L.A. Stuckey
Description Level:	ltem
Series Number:	3.1
ltem Number:	1-2002.3.1DE9(1)
Accession Number:	1-2002
GMD:	graphic
Date Range:	April 19, 1981
Physical Description:	2 1/2" x 2 1/2"
Material Details:	Negative
History /	

Biographical:

Built of Samson's brick; Original verandas; Roy Brown says he lived in it (LAS).

Custodial History:

For custodial history see the collection level description of the Lawrence Stuckey collection.

Scope and Content:

Private House	
Notes:	Located on the corner of 8th St. & Louise Ave.
	[Mr. Stuckey put two negatives in the same envelope. We have separated them and numbered them $DE9(1)$ and $DE9(2)$.]
Name Access:	Private House - Samson's Brick
Subject Access:	houses
	Brandon private homes
Repro Restriction:	The McKee Archives is the copyright holder for the Stuckey materials.
Storage Location:	Lawrence Stuckey collection

