

# S. J. McKee Archives



### New Culvert and Causeway Across Assiniboine River

http://archives.brandonu.ca/en/permalink/descriptions9918

Part Of: RG 11 Lawrence Stuckey fonds

Creator: L.A. Stuckey

Description Level: Item
Series Number: 3.1

Item Number: 1-2002.3.10B4(1)

Accession Number: 1-2002 GMD: graphic

Date Range: May 23, 1989
Physical Description: 2 1/2" x 2 1/2"
Material Details: Negative

History / Biographical:

Causeway was basically complete by this date; Opening made for spring runoff (noted 3/18/90).

Custodial History:

For custodial history see the collection level description of the Lawrence Stuckey collection.

Scope and Content:

New culvert and causeway across Assiniboine River

Notes: See correspondence with Len Evans MLA; [Mr. Stuckey put two

negatives in same envelope. We have separated and numbered them

OB4(1) and OB4(2).]

Name Access: New Culvert and Causeway Across Assiniboine River

Subject Access: water control

drainage

manmade geographic features

causeways culverts

Brandon Area Bridges

Repro Restriction: The McKee Archives is the copyright holder for the Stuckey materials.

Storage Location: Lawrence Stuckey collection

#### **Images**





### New Culvert and Causeway Across Assiniboine River

http://archives.brandonu.ca/en/permalink/descriptions9919

Part Of: RG 11 Lawrence Stuckey fonds

Creator: L.A. Stuckey

Description Level: Item
Series Number: 3.1

Item Number: 1-2002.3.10B4(2)

Accession Number: 1-2002

GMD: graphic

Date Range: May 23, 1989
Physical Description: 2 1/2" x 2 1/2"

Material Details: Negative

History / Biographical:

Causeway was basically complete by this date; Opening made for spring runoff (noted

3/18/90).

Custodial History:

For custodial history see the collection level description of the Lawrence Stuckey collection.

Scope and Content:

New culvert and causeway across Assiniboine River

Notes: See correspondence with Len Evans MLA; [Mr. Stuckey put two

negatives in same envelope. We have separated and numbered them

OB4(1) and OB4(2).]

Name Access: New Culvert and Causeway Across Assiniboine River

Subject Access: water control

drainage

manmade geographic features

causeways culverts

Brandon Area Bridges

Repro Restriction: The McKee Archives is the copyright holder for the Stuckey materials.

Storage Location: Lawrence Stuckey collection

### Images





### Assiniboine River

http://archives.brandonu.ca/en/permalink/descriptions6522

Part Of: Alf Fowler collection
Creator: Davidson & Gowen

Description Level: Item

Item Number:6-1999.93Accession Number:6-1999GMD:graphicDate Range:ca. 1911

Physical Description: 9.25" x 7.25" (b/w)

Physical Condition: There is a small tear at the top of the photograph.

Custodial History:

See fonds level description of the Alf Fowler collection for custodial history.

Scope and Content:

Photo shows a portion of the Assiniboine River north of the city.

Storage Range: RG 5 Western Manitoba Manuscript collection - photograph storage

drawer

#### **Images**





# Junction of the Syne River and Assiniboine River

http://archives.brandonu.ca/en/permalink/descriptions6516

Part Of: Alf Fowler collection
Creator: Davidson & Gowen

Description Level: Item

Item Number:6-1999.92Accession Number:6-1999GMD:graphicDate Range:ca. 1911

Physical Description: 9.25" x 7.25" (b/w)

Custodial History:

See fonds level description of the Alf Fowler collection for custodial history.

Scope and Content:

Photo shows the junction of the Syne and Assiniboine Rivers

Storage Range: RG 5 Western Manitoba Manuscript collection - photograph storage

drawer

#### **Images**





### Assiniboine Ave. Ramp to First Street Bridge

http://archives.brandonu.ca/en/permalink/descriptions9159

Part Of: RG 11 Lawrence Stuckey fonds

Creator: Geo. Harris

Description Level: Item
Series Number: 3.1

Item Number: 1-2002.3.1BA4

Accession Number: 1-2002 GMD: graphic

Date Range: November 1937

Physical Description: 3 1/2" x 5"

Material Details: Negative

Custodial History:

For custodial history see the collection level description of the Lawrence Stuckey collection.

Scope and Content:

Assiniboine Avenue ramp to First Street bridge, including CPR Extra 5178 West

Notes: Copy: LAS

Name Access: Assiniboine Ave. Ramp to First Street Bridge

Subject Access: manmade geographic features

bridges

Transportation rail transportation

railways trains

Brandon Second First-Street Bridge

Repro Restriction: The McKee Archives is the copyright holder for the Stuckey materials.

Location Copy: 1-2002.3.9.103

Storage Location: Lawrence Stuckey collection

#### **Images**





# Snye River

http://archives.brandonu.ca/en/permalink/descriptions9860

Part Of: RG 11 Lawrence Stuckey fonds

Description Level: Item

Series Number: 3.1

Item Number: 1-2002.3.1N3

Accession Number: 1-2002
GMD: graphic
Date Range: 1913
Physical Description: 3 1/2" x 5"

Material Details: Negative

History / Biographical:

The Snye was a former channel (oxbow lake) of the Assiniboine River. It was located south of the Assiniboine between about 14th and 24th Streets, and during high water in the spring it carried overflow. For many years it was used as a log storage area for Hanbury's Mill. I remember there being bridges over it at 18th & 22nd Streets. It was dammed with a one way flipper valve at 14th Street that allowed water to flow out to the river, but prevented river water backing into it. Water within the Snye became stagnant in summer and formed a breeding area for mosquitoes. It was deemed a health hazard and the river was gradually filled in. LAS.

#### Custodial History:

For custodial history see the collection level description of the Lawrence Stuckey collection. Scope and Content:

Snye River

Notes: [This negative was produced using a previous published image. P.E.

22/07/09]

Additional historical information provided by the Fred McGuinness

collection (20-2009).

Name Access: Snye River

Subject Access: natural waterways


Rivers

Brandon Miscellaneous History

Repro Restriction: The McKee Archives is the copyright holder for the Stuckey materials.

Storage Location: Lawrence Stuckey collection

#### **Images**





### CPR third assiniboine river bridge

http://archives.brandonu.ca/en/permalink/descriptions8799

Part Of: RG 11 Lawrence Stuckey fonds
Creator: Photographer: Lawrence Stuckey

Description Level: Item
Series Number: 3.9

Item Number: 1-2002.3.9.173

Accession Number: 1-2002
GMD: graphic
Date Range: April 8, 1984
Physical Description: 6.5" x 4.5" (b/w)

History / Biographical:

Stuckey's notes: Showing VIA No.1 "Canadian" power units 6507-6604 (ex. CNR GM model FP-9A and FP-9B). Bridge built c. 1912. The bridge was called "The Iron Bridge."

Scope and Content:

Photograph shows the train crossing the bridge.


Notes: Corresponds with negative 1-2002.3.9.P26.

Repro Restriction: The McKee Archives is the copyright holder for the Stuckey materials.

Location Original: 1-2002.3.1P26

Storage Location: RG 5 photograph storage drawer

#### **Images**





### Cutting Ice from the Assiniboine River

http://archives.brandonu.ca/en/permalink/descriptions9668

Part Of: RG 11 Lawrence Stuckey fonds

Creator: L.A. Stuckey

Description Level: Item
Series Number: 3.1

Item Number: 1-2002.3.1H12(1)

Accession Number: 1-2002

GMD: graphic

Date Range: January 21, 1942

Physical Description: 2 1/2" x 2 1/2"

Material Details: Negative

History / Biographical:

These blocks of ice were used to fill the ice houses of the Wheat City Ice Co. (located north of Rosser Avenue on the west side of 15th Street, and south of Princess Avenue on the east side of 17th Street), the CPR icehouses (at the station and 3rd St. & Assiniboine Ave), and the CNR icehouse (at Forth Street and McTavish Avenue). In addition, large quantities of ice were shipped to smaller towns in railcars (usually old refrigerator cars).

Custodial History:

For custodial history see the collection level description of the Lawrence Stuckey collection.

Scope and Content:

Cutting ice from the Assiniboine River

Notes: This is one of five images that show the method in which ice is cut into

blocks and loaded onto sleighs or trucks. Note the large draft horses still

in use at this date.

[Mr. Stuckey put five negatives into the same envelope. We have

separated them and numbered them H12(1) to H12(5).]

Additional information provided by the Fred McGuinness collection (20-

2009).

Name Access: Cutting Ice from the Assiniboine River

Subject Access: ice

icehouses

Brandon Industries

Repro Restriction: The McKee Archives is the copyright holder for the Stuckey materials.

Storage Location: Lawrence Stuckey collection

#### **Images**



# Cutting Ice from the Assiniboine River

http://archives.brandonu.ca/en/permalink/descriptions9669



Part Of: RG 11 Lawrence Stuckey fonds

Creator: L.A. Stuckey

Description Level: Item
Series Number: 3.1

Item Number: 1-2002.3.1H12(2)

Accession Number: 1-2002
GMD: graphic

Date Range: January 21, 1942

Physical Description: 2 1/2" x 2 1/2"

Material Details: Negative

History / Biographical:

These blocks of ice were used to fill the ice houses of the Wheat City Ice Co. (located north of Rosser Avenue on the west side of 15th Street, and south of Princess Avenue on the east side of 17th Street), the CPR icehouses (at the station and 3rd St. & Assiniboine Ave), and the CNR icehouse (at Forth Street and McTavish Avenue). In addition, large quantities of ice were shipped to smaller towns in railcars (usually old refrigerator cars).

Custodial History:

For custodial history see the collection level description of the Lawrence Stuckey collection.

Scope and Content:

Cutting ice from the Assiniboine River

Notes: This is one of five images that show the method in which ice is cut into

blocks and loaded onto sleighs or trucks. Note the large draft horses still

in use at this date.

[Mr. Stuckey put five negatives into the same envelope. We have

separated them and numbered them H12(1) to H12(5).]

Additional information provided by the Fred McGuinness collection (20-

2009).

Name Access: Cutting Ice from the Assiniboine River

Subject Access: ice

icehouses

Brandon Industries

Repro Restriction: The McKee Archives is the copyright holder for the Stuckey materials.

Storage Location: Lawrence Stuckey collection

### **Images**





### Cutting Ice from the Assiniboine River

http://archives.brandonu.ca/en/permalink/descriptions9670

Part Of: RG 11 Lawrence Stuckey fonds

Creator: L.A. Stuckey

Description Level: Item
Series Number: 3.1

Item Number: 1-2002.3.1H12(3)

Accession Number: 1-2002 GMD: graphic

Date Range: January 21, 1942

Physical Description: 2 1/2" x 2 1/2"

Material Details: Negative

History / Biographical:

These blocks of ice were used to fill the ice houses of the Wheat City Ice Co. (located north of Rosser Avenue on the west side of 15th Street, and south of Princess Avenue on the east side of 17th Street), the CPR icehouses (at the station and 3rd St. & Assiniboine Ave), and the CNR icehouse (at Forth Street and McTavish Avenue). In addition, large quantities of ice were shipped to smaller towns in railcars (usually old refrigerator cars).

Custodial History:

For custodial history see the collection level description of the Lawrence Stuckey collection.

Scope and Content:

Cutting ice from the Assiniboine River

Notes: This is one of five images that show the method in which ice is cut into

blocks and loaded onto sleighs or trucks. Note the large draft horses still

in use at this date.

[Mr. Stuckey put five negatives into the same envelope. We have

separated them and numbered them H12(1) to H12(5).]

Additional information provided by the Fred McGuinness collection (20-

2009).

Name Access: Cutting Ice from the Assiniboine River

Subject Access: ice

icehouses

Brandon Industries

Repro Restriction: The McKee Archives is the copyright holder for the Stuckey materials.

Storage Location: Lawrence Stuckey collection

#### **Images**





### Cutting Ice from the Assiniboine River

http://archives.brandonu.ca/en/permalink/descriptions9671

Part Of: RG 11 Lawrence Stuckey fonds

Creator: L.A. Stuckey

Description Level: Item
Series Number: 3.1

Item Number: 1-2002.3.1H12(4)

Accession Number: 1-2002
GMD: graphic

Date Range: January 21, 1942

Physical Description: 2 1/2" x 2 1/2"

Material Details: Negative

History /
Biographical:

These blocks of ice were used to fill the ice houses of the Wheat City Ice Co. (located north of Rosser Avenue on the west side of 15th Street, and south of Princess Avenue on the east side of 17th Street), the CPR icehouses (at the station and 3rd St. & Assiniboine Ave), and the CNR icehouse (at Forth Street and McTavish Avenue). In addition, large quantities of ice were shipped to smaller towns in railcars (usually old refrigerator cars).

Custodial History:

For custodial history see the collection level description of the Lawrence Stuckey collection.

Scope and Content:

Cutting ice from the Assiniboine River

Notes: This is one of five images that show the method in which ice is cut into

blocks and loaded onto sleighs or trucks. Note the large draft horses still

in use at this date.

[Mr. Stuckey put five negatives into the same envelope. We have

separated them and numbered them H12(1) to H12(5).]

Additional information provided by the Fred McGuinness collection (20-

2009).

Name Access: Cutting Ice from the Assiniboine River

Subject Access: ice

icehouses

Brandon Industries

Repro Restriction: The McKee Archives is the copyright holder for the Stuckey materials.

Storage Location: Lawrence Stuckey collection

#### **Images**





### Cutting Ice from the Assiniboine River

http://archives.brandonu.ca/en/permalink/descriptions9672

Part Of: RG 11 Lawrence Stuckey fonds

Creator: L.A. Stuckey

Description Level: Item
Series Number: 3.1

Item Number: 1-2002.3.1H12(5)

Accession Number: 1-2002 GMD: graphic

Date Range: January 21, 1942

Physical Description: 2 1/2" x 2 1/2"

Material Details: Negative

History / Biographical:

These blocks of ice were used to fill the ice houses of the Wheat City Ice Co. (located north of Rosser Avenue on the west side of 15th Street, and south of Princess Avenue on the east side of 17th Street), the CPR icehouses (at the station and 3rd St. & Assiniboine Ave), and the CNR icehouse (at Forth Street and McTavish Avenue). In addition, large quantities of ice were shipped to smaller towns in railcars (usually old refrigerator cars).

Custodial History:

 $For \ custodial \ history \ see \ the \ collection \ level \ description \ of \ the \ Lawrence \ Stuckey \ collection.$ 

Scope and Content:

Cutting ice from the Assiniboine River

Notes: This is one of five images that show the method in which ice is cut into

blocks and loaded onto sleighs or trucks. Note the large draft horses still

in use at this date.

[Mr. Stuckey put five negatives into the same envelope. We have

separated them and numbered them H12(1) to H12(5).]

Additional information provided by the Fred McGuinness collection (20-

2009).

Name Access: Cutting Ice from the Assiniboine River

Subject Access: ice

icehouses

Brandon Industries

Repro Restriction: The McKee Archives is the copyright holder for the Stuckey materials.

Storage Location: Lawrence Stuckey collection

### Images





### Assiniboine River Bridge North of Kemnay

http://archives.brandonu.ca/en/permalink/descriptions9920

Part Of: RG 11 Lawrence Stuckey fonds

Creator: George H. Harris

Description Level: Item
Series Number: 3.1

Item Number: 1-2002.3.10B5(1)

Accession Number: 1-2002

GMD: graphic

Date Range: [ca. 1938]

Physical Description: 2 1/2" x 2 1/2"

Material Details: Negative

History / Biographical:

This bridge was condemned in the late 1930s but cyclists continued to use it until it was torn down (approximately 1940)

Until the early 1920s the Canadian Pacific Railway maintained a well and pumping station near the southeast corner of this bridge, which pumped water through a pipeline to a locomotive watering tank at Kemnay.

Custodial History:

For custodial history see the collection level description of the Lawrence Stuckey collection.

Scope and Content:

Assiniboine River Bridge North of Kemnay

Notes: [Mr. Stuckey put a negative and print in the same envelope. We have

separated them, numbering the negative OB5(1) and the print OB5(1a).]

Name Access: Assiniboine River Bridge North of Kemnay

Subject Access: manmade geographic features

bridges

Brandon Area Bridges

Repro Restriction: The McKee Archives is the copyright holder for the Stuckey materials.

Storage Location: Lawrence Stuckey collection

#### **Images**





# Assiniboine River Bridge North of Kemnay

http://archives.brandonu.ca/en/permalink/descriptions9921

Part Of: RG 11 Lawrence Stuckey fonds

Creator: George H. Harris

Description Level: Item
Series Number: 3.1

Item Number: 1-2002.3.10B5(1a)

Accession Number: 1-2002

GMD: graphic

Date Range: [ca. 1938]

Physical Description: 2 1/2" x 2 1/2"

Material Details: Photograph

History / Biographical:

This bridge was condemned in the late 1930s but cyclists continued to use it until it was torn down (approximately 1940)

Until the early 1920s the Canadian Pacific Railway maintained a well and pumping station near the southeast corner of this bridge, which pumped water through a pipeline to a locomotive watering tank at Kemnay.

Custodial History:

For custodial history see the collection level description of the Lawrence Stuckey collection.

Scope and Content:

Assiniboine River Bridge North of Kemnay

Notes: [Mr. Stuckey put a negative and print in the same envelope. We have

separated them, numbering the negative OB5(1) and the print OB5(1a).]

Name Access: Assiniboine River Bridge North of Kemnay

Subject Access: manmade geographic features

bridges

Brandon Area Bridges

Repro Restriction: The McKee Archives is the copyright holder for the Stuckey materials.

Storage Location: Lawrence Stuckey collection

#### **Images**





# CPR Second Assiniboine River Bridge

http://archives.brandonu.ca/en/permalink/descriptions9927

Part Of: RG 11 Lawrence Stuckey fonds

Creator: J.W. Heckman

Description Level: Item
Series Number: 3.1

Item Number: 1-2002.3.1P4

Accession Number: 1-2002
GMD: graphic
Date Range: [ca. 1900]
Physical Description: 3 1/2" x 5"
Material Details: Negative

Custodial History:

For custodial history see the collection level description of the Lawrence Stuckey collection.

Scope and Content:

Canadian Pacific Railway's second Assiniboine River Bridge at Brandon, Manitoba

Notes: This was a swinging bridge.

From CPR Corporate Archives.

Copy: LAS.

Name Access: CPR Assiniboine River Bridge
Subject Access: manmade geographic features

bridges railways railroads

Canadian Pacific Railway in Brandon

Repro Restriction: The McKee Archives is the copyright holder for the Stuckey materials.

Location Copy: 1-2002.3.9.149

Storage Location: Lawrence Stuckey collection

#### **Images**



# CPR Third Assiniboine River Bridge

http://archives.brandonu.ca/en/permalink/descriptions9952



Part Of: RG 11 Lawrence Stuckey fonds

Creator: L.A. Stuckey

Description Level: Item
Series Number: 3.1

Item Number: 1-2002.3.1P26

Accession Number: 1-2002 GMD: graphic

Date Range: April 8, 1984
Physical Description: 2 1/2" x 2 1/2"

Material Details: Negative

History / Biographical:

Bridge built ca. 1912.

Custodial History:

For custodial history see the collection level description of the Lawrence Stuckey collection.

Scope and Content:

Canadian Pacific Railway's third Assiniboine River Bridge "The Iron Bridge"

Notes: Crossing the bridge is westbound VIA No. 1 "The Canadian", with

engines 6507 and 6604 (ex. CNR GM models FP9A and FP9B).

Name Access: CPR Assiniboine River Bridge
Subject Access: manmade geographic features

bridges railways railroads

passenger trains


Canadian Pacific Railway in Brandon

Repro Restriction: The McKee Archives is the copyright holder for the Stuckey materials.

Location Copy: 1-2002.3.9.173

Storage Location: Lawrence Stuckey collection

#### **Images**





# Swimming Hole-Little Souris River

http://archives.brandonu.ca/en/permalink/descriptions9904

Part Of: RG 11 Lawrence Stuckey fonds

Creator: L.A. Stuckey

Description Level: Item
Series Number: 3.1

Item Number: 1-2002.3.108

Accession Number: 1-2002
GMD: graphic

Date Range: August 3, 1939

Physical Description: 2 1/2" x 2 1/2"

Material Details: Negative

Custodial History:

For custodial history see the collection level description of the Lawrence Stuckey collection.

Scope and Content:

Swimming hole on the Little Souris River

Notes: Located six miles south of Brandon, Manitoba

Name Access: Swimming Hole
Subject Access: natural waterways

Rivers swimming

**Brandon Environs** 

Repro Restriction: The McKee Archives is the copyright holder for the Stuckey materials.

Location Copy: 1-2002.3.9.88

Storage Location: Lawrence Stuckey collection

#### **Images**





# Great Northern Railway construction

http://archives.brandonu.ca/en/permalink/descriptions10151

Part Of: RG 12 Brandon and Area Photograph Collection

Description Level: Item
Series Number: 3

Item Number:BAPC 3.5GMD:graphicDate Range:[19--]

Physical Description: 5.5" x 3.25" (b/w)

History / Biographical:

Bunclody, MB was located near Souris, MB. The bridge in question crossed the Souris River.

Custodial History:

Photograph was donated by a "Mrs. Wilson" in 1989.

Scope and Content:

Photograph shows the Great Northern Railway bridge or trestle at Bunclody, MB in spring or fall.

Name Access: Great Northern Railway

Bunclody, MB

Souris River

Subject Access: rail transportation

bridges Rivers

manmade geographic features

Storage Location: BAPC photograph drawer

#### **Images**





# Great Northern Railway near Bunclody, MB

http://archives.brandonu.ca/en/permalink/descriptions10152

Part Of: RG 12 Brandon and Area Photograph Collection

Description Level: Item
Series Number: 3

Item Number:BAPC 3.6GMD:graphicDate Range:[19--]

Physical Description: 5.5" x 3.25" (b/w)

History / Biographical:

Bunclody, MB was located near Souris, MB. The bridge in question crossed the Souris River.

Custodial History:

Photograph was donated by a "Mrs. Wilson" in 1989.

Scope and Content:

Photograph shows a portion of the Great Northern Railway track with the Bunclody bridge in the background. Also visible are a couple of houses, railway cars, lumber and part of the Souris River. The photograph was taken in early winter or early spring.

Name Access: Great Northern Railway

Bunclody, MB

Souris River

Subject Access: rail transportation

bridges Rivers

manmade geographic features

Storage Location: BAPC photograph drawer

#### **Images**





# CPR second Assiniboine River bridge - Brandon, Man.

http://archives.brandonu.ca/en/permalink/descriptions8774

Part Of: RG 11 Lawrence Stuckey fonds
Creator: Photographer: J.W. Heckman

Description Level: Item
Series Number: 3.9

Item Number: 1-2002.3.9.149

Accession Number: 1-2002
GMD: graphic
Date Range: c.1900

Physical Description: 7" x 4.5" (b/w)

History / Biographical:

Stuckey's notes: This was a swinging bridge. From: CPR Corporate Archives. Copy: LAS.

Scope and Content:

Photograph is looking northeast and shows the CPR Station, located between 9th and 10th Streets.

Notes: Corresponds with negative 1-2002.3.9.P4.

Repro Restriction: The McKee Archives is the copyright holder for the Stuckey materials.

Location Original: 1-2002.3.1P4

Storage Location: RG 5 photograph storage drawer

#### **Images**

