

S. J. McKee Archives



Aerial view: Brandon University campus

http://archives.brandonu.ca/en/permalink/descriptions619

Part Of: Aerial views and campus photographs

Description Level: Item
Series Number: 2.1
Item Number: 2.1.27
GMD: graphic
Date Range: c. 1969

Physical Description: 3.5" x 3.5" (b/w)

Scope and Content:

Taken from an airplane, photograph is looking north northwest from almost right above the Brandon University campus.

Images





Aerial view: Brandon University campus

http://archives.brandonu.ca/en/permalink/descriptions620

Part Of: Aerial views and campus photographs

Description Level: Item
Series Number: 2.1
Item Number: 2.1.28
GMD: graphic
Date Range: c. 1969

Physical Description: 3.5" x 3.5" (b/w)

Scope and Content:

Taken from an airplane, photograph is looking north from approximately Louise Avenue between 18th and 20th Streets.

Notes: Photograph is slightly out of focus.



Aerial view: Brandon College campus and Kinsmen Park

http://archives.brandonu.ca/en/permalink/descriptions621

Part Of: Aerial views and campus photographs

Description Level: Item

Series Number: 2.1

Item Number: 2.1.19

GMD: graphic

Date Range: c. 1962

Physical Description: 10" x 8" (b/w)

Physical Condition: The bottom right hand corner has been torn off. Both portions of the

photograph are stored together.

Scope and Content:

View is northwest from approximately 17th Street and Victoria Avenue. Photograph shows: the Brandon College campus and the Kinsmen Park and baseball diamond. Taken during construction of Flora Cowan Hall but before the Gymnasium was built.

Images





Aerial view: Brandon College campus

http://archives.brandonu.ca/en/permalink/descriptions622

Part Of: Aerial views and campus photographs

Description Level: Item
Series Number: 2.1
Item Number: 2.1.20
GMD: graphic
Date Range: c. 1962

Physical Description: 10" x 8" (b/w)

Scope and Content:

View is northwest from approximately the corner of 18th Street and Louise Avenue.

Photograph shows the Brandon College campus after the completion of Flora Cowan Hall.

Notes: BUPC 2.1.24 is a smaller version of this photograph.

Images





Campus sign post

http://archives.brandonu.ca/en/permalink/descriptions669

Part Of: Aerial views and campus photographs

Description Level: Item
Series Number: 2.1
Item Number: 2.1.29
GMD: graphic

Date Range: c. 1967-1969
Physical Description: 4.5" x 3.5" (b/w)

Physical Condition: Photograph is slightly overexposed.

Scope and Content:

View is northwest from approximatley the corner of 18th Street and Louise Avenue.

Photograph shows a Brandon University sign post listing the faculties and schools on campus.

In the background is Flora Cowan Hall, the Dining Hall, Darrach Hall and the H-Huts.

Images





A number of campus locations

http://archives.brandonu.ca/en/permalink/descriptions673

Part Of: Aerial views and campus photographs

Description Level: Item
Series Number: 2.1
Item Number: 2.1.147
GMD: graphic
Date Range: c. 1965

Physical Description: 3.5" x 5.5" (colour)

Material Details: Postcard

History / Biographical:

The Steinway Concert Grand piano on the stage in the Evans Theatre photograph was donated to Brandon College from the Vining estate.

Scope and Content:

Item consists of images of the interior of the J. R. C. Evans Lecture Theatre, the Dining Room lounge (top right), and the entrance to the Gymnasium (bottom right).

Images





Campus shot

http://archives.brandonu.ca/en/permalink/descriptions701

Part Of: Aerial views and campus photographs

Description Level: Item
Series Number: 2.1
Item Number: 2.1.30
GMD: graphic
Date Range: c. 1971


Physical Description: 2.5" x 2.75" (b/w)

Material Details: Contact print

Scope and Content:

View is southwest and shows a portion of the Brandon College Building, an H-Hut, the Citizens' Science Building, McMaster Hall and the John R. Brodie Science Centre, as well as a number of parked cars. Photograph was taken on the lawn in front of Clark Hall.

Images





Brandon College campus

http://archives.brandonu.ca/en/permalink/descriptions727

Part Of: Aerial views and campus photographs

Description Level: Item
Series Number: 2.1

Item Number:2.1.145GMD:graphicDate Range:c. 1961

Physical Description: 3.5" x 5" (colour)

Material Details: Kodak paper

Scope and Content:

Photograph is looking northwest probably from the northwest corner of 18th Street and Louise Avenue. The photographer was laying down when s/he took the shot. Photograph shows the field to the south of the Citizens' Science Building, as well as the Citizens' Science Building, part of the Brandon College Building and Clark Hall, and two H-Huts. The photo was taken in summer as the field is full of dandelions.

Images





Driveway looking northwest

http://archives.brandonu.ca/en/permalink/descriptions730

Part Of: Aerial views and campus photographs

Description Level: Item
Series Number: 2.1
Item Number: 2.1.144
GMD: graphic
Date Range: c. 1963

Physical Description: 3.5" x 5" (colour)

Material Details: Kodak paper

Scope and Content:

Photograph is looking northwest from approximately the south entrance of the driveway and shows the Citizens' Science Building, the Brandon College Building and part of Clark Hall, as well as the drive way and part of the front lawn.

Images





Brandon University campus front lawn

http://archives.brandonu.ca/en/permalink/descriptions769

Part Of: Aerial views and campus photographs

Description Level: Item
Series Number: 2.1
Item Number: 2.1.143
GMD: graphic
Date Range: May 1978

Physical Description: 3.5" x 5" (colour)

Scope and Content:

Photograph is looking south and shows the front lawn. The John R. Brodie Science Centre is in the background.

Images





http://archives.brandonu.ca/en/permalink/descriptions771


Part Of: Aerial views and campus photographs

Description Level: Item
Series Number: 2.1
Item Number: 2.1.31
GMD: graphic
Date Range: c. 1980
Physical Description: 5" x 4" (b/w)

Scope and Content:

View is southwest from approximately 18th Street and Lorne Avenue. Photograph shows the Brandon University campus in winter, including: the Brandon University sign, the John R. Brodie Science Centre, the Citizens' Science Building and McMaster Hall.

Images





Brandon University campus front lawn

http://archives.brandonu.ca/en/permalink/descriptions772

Part Of: Aerial views and campus photographs

Description Level: Item
Series Number: 2.1
Item Number: 2.1.32
GMD: graphic
Date Range: May 1978

Physical Description: 5" x 3.5" (colour)

Scope and Content:

View is south southwest. Photograph shows the Brandon University campus front lawn in summer, with the John R. Brodie Science Centre, McMaster Hall, and the Citizens' Science Building in the background.

Images





Brandon University campus front lawn

http://archives.brandonu.ca/en/permalink/descriptions774

Part Of: Aerial views and campus photographs

Description Level: Item
Series Number: 2.1
Item Number: 2.1.33
GMD: graphic
Date Range: May 1978

Physical Description: 5" x 3.5" (colour)

Scope and Content:

View is south. Photograph shows the Brandon University campus front lawn in summer. The John R. Brodie Science Centre is in the background.

Images





http://archives.brandonu.ca/en/permalink/descriptions779

Part Of: Aerial views and campus photographs

Description Level: Item
Series Number: 2.1
Item Number: 2.1.46
GMD: graphic
Date Range: c. late 19

Date Range: c. late 1970s

Physical Description: 7" x 5" (colour)

Scope and Content:

View is southwest from the north side of Princess Avenue. Photograph shows the original Music Building, the north driveway entrance and parts of Clark Hall and the Brandon College building.

Images





Brandon University campus front lawn flower gardens

http://archives.brandonu.ca/en/permalink/descriptions784

Part Of: Aerial views and campus photographs

Description Level: Item
Series Number: 2.1
Item Number: 2.1.34
GMD: graphic
Date Range: May 1978

Physical Description: 5" x 3.5" (colour)

Scope and Content:

Photograph shows the flower bed on the front lawn of the Brandon Unviersity campus.

Images





http://archives.brandonu.ca/en/permalink/descriptions788

Part Of: Aerial views and campus photographs

Description Level: Item
Series Number: 2.1
Item Number: 2.1.47
GMD: graphic
Date Range: c. 1975
Physical Description: 5" x 5" (b/w)

Scope and Content:

View is southwest from the sidewalk on the west side of 18th Street. Photograph shows the Brandon University sign, the front lawn, the Citizens' Science Building, McMaster Hall and the John R. Brodie Science Centre.

Images





http://archives.brandonu.ca/en/permalink/descriptions804

Part Of: Aerial views and campus photographs

Description Level: Item
Series Number: 2.1
Item Number: 2.1.48
GMD: graphic
Date Range: 1966

Physical Description: 10" x 8" (b/w)

Scope and Content:

View is south from the north side of Princess Avenue. Photograph shows the walkway leading south across campus, the original Music Building, the A.E. McKenzie Building, the J.R.C. Evans Lecture Theatre, Flora Cowan Hall and Darrach Hall.

Images





http://archives.brandonu.ca/en/permalink/descriptions 805

Part Of: Aerial views and campus photographs

Description Level: Item
Series Number: 2.1
Item Number: 2.1.49
GMD: graphic
Date Range: 1966

Physical Description: 10" x 8" (b/w)

Scope and Content:

View is southwest from Princess Avenue. Photograph shows the original Music Building, the A.E. McKenzie Building, the J.R.C. Evans Lecture Theatre and Darrach Hall. Also visible are the field where the Western Manitoba Centennial Auditorium now stands, as well as a number of houses on 20th Street.

Images





Front lawn and Clark Hall

http://archives.brandonu.ca/en/permalink/descriptions 815

Part Of: Aerial views and campus photographs


Description Level: Item
Series Number: 2.1
Item Number: 2.1.50
GMD: graphic
Date Range: c. 1980s

Physical Description: 8" x 10" (b/w)

Scope and Content:

Photograph shows a woman reading in the seating area on the front lawn in front of Clark Hall.

Images





Citizens' Science Building, Brandon College Building and Clark Hall

http://archives.brandonu.ca/en/permalink/descriptions816

Part Of: Aerial views and campus photographs

Description Level: Item

Series Number: 2.1

Item Number: 2.1.142

GMD: graphic

Date Range: October 1981

Physical Description: 8" x 10" (b/w)

Scope and Content:

Photograph is looking northwest probably from the John R. Brodie Science Centre and shows the Citzens' Science Building, the Brandon College Building, Clark Hall and a portion of the driveway and grounds in front of the buildings.

Images

